

## **Christchurch and East Dorset Local Plan Review**

Regulation 18 (1)
Responses to the Consultation on the Scope of Local Plan

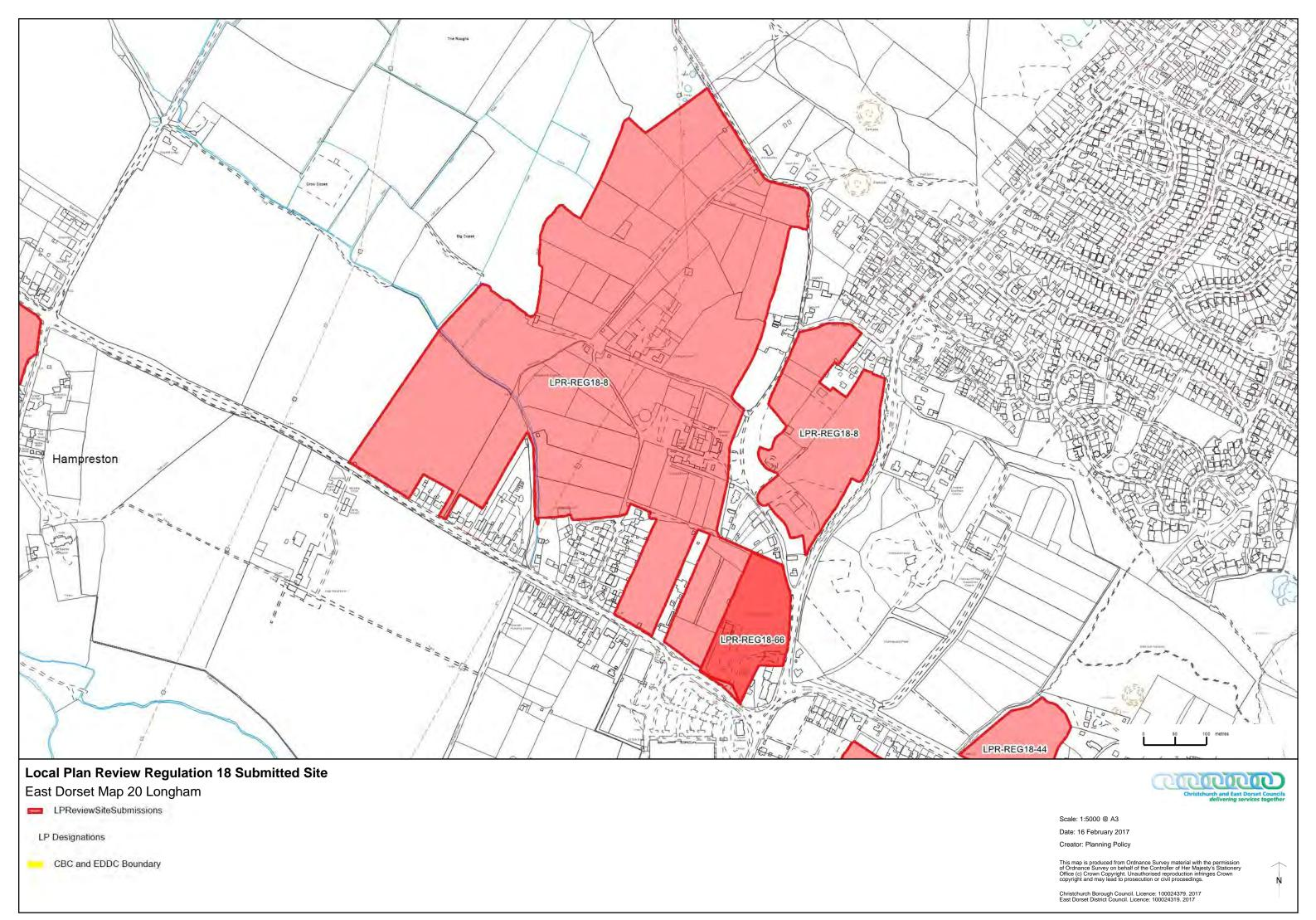
**Summary mapping by Response 'Comment ID' Number** 

**East Dorset Sites – Part 2** 



Prepared by Christchurch Borough Council and East Dorset District Council

February 2017





East Dorset Map 20A Longham



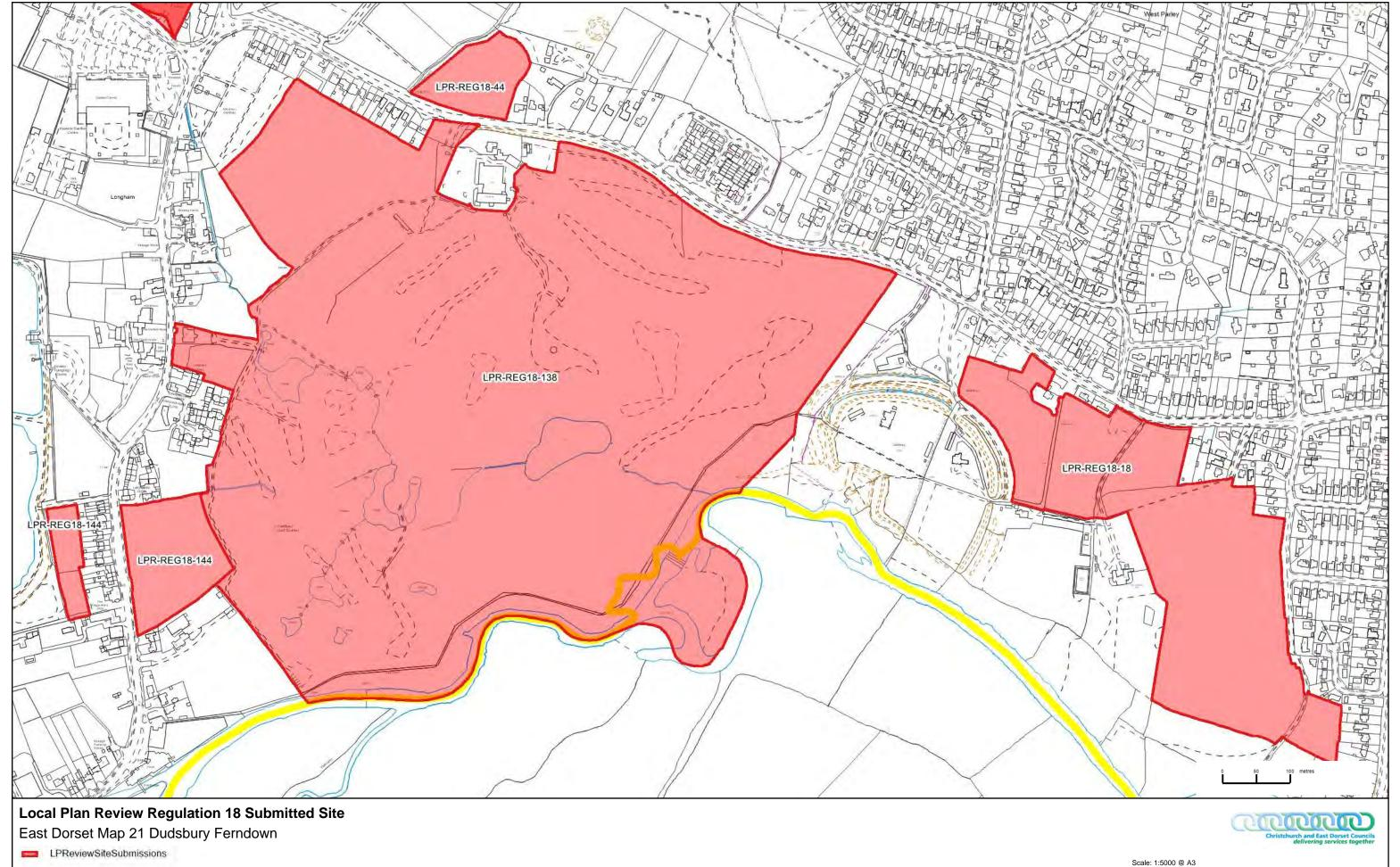
Scale: 1:2000 @ A3

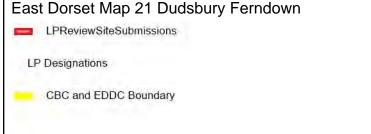
Date: 02 November 2017

Creator:

This map is produced from Ordnance Survey material with the permissio of Ordnance Survey on behalf of the Controller of Her Majesty's Statione Office (c) Crown Copyright. Unauthorised reproduction infringes Crown copyright and may lead to prosecution or civil proceedings.







Date: 16 February 2017

Creator: Planning Policy

This map is produced from Ordnance Survey material with the permission of Ordnance Survey on behalf of the Controller of Her Majesty's Stationery Office (c) Crown Copyright. Unauthorised reproduction infringes Crown copyright and may lead to prosecution or civil proceedings.



Local Plan Review Regulation 18 Submitted Sites

East Dorset Map 21A West Parley



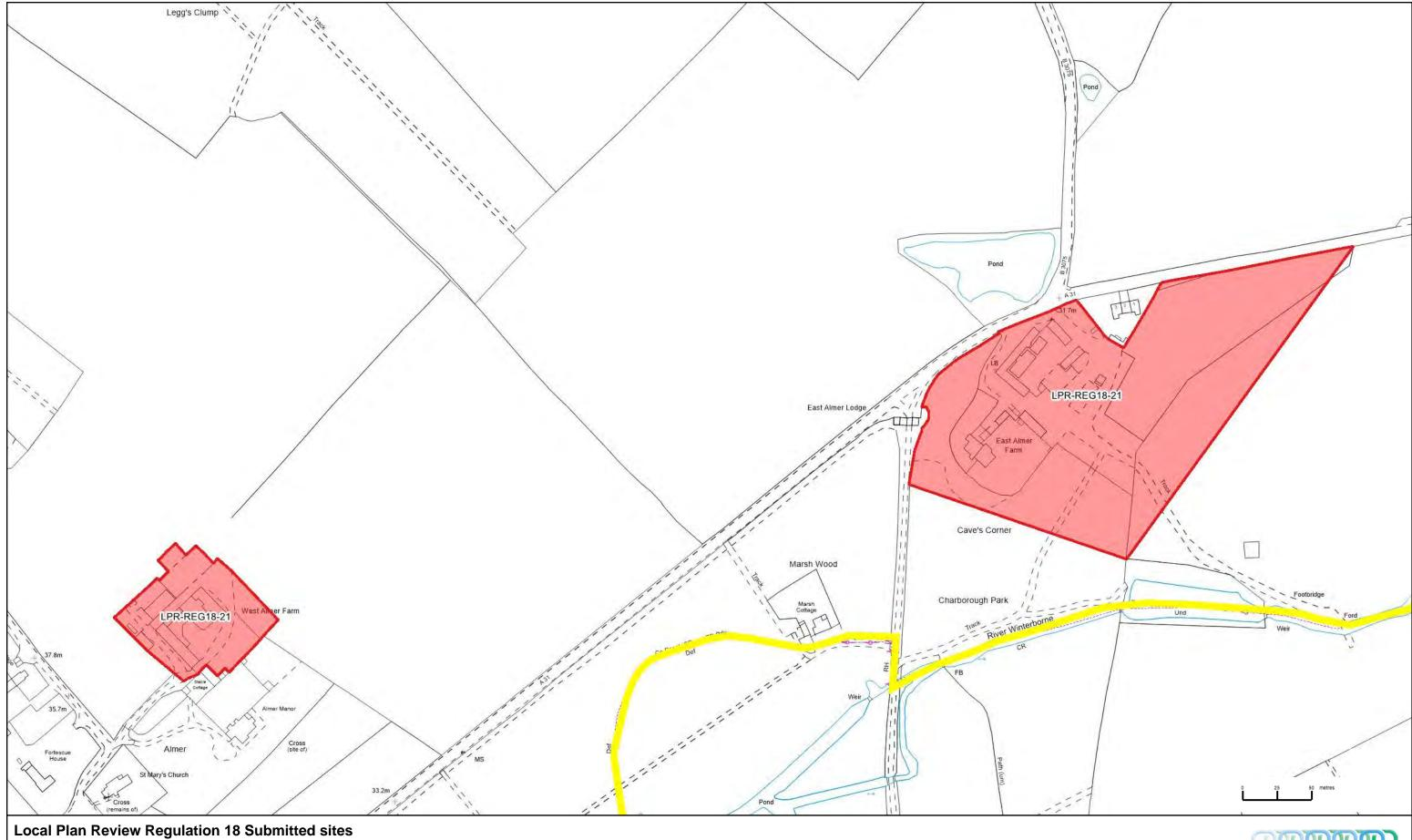
Scale: 1:2500 @ A3

Date: 02 November 2017

Creator:

This map is produced from Ordnance Survey material with the permission of Ordnance Survey on behalf of the Controller of Her Majesty's Stationery Office (c) Crown Copyright. Unauthorised reproduction infringes Crown copyright and may lead to prosecution or civil proceedings.





East Dorset Map 22 Charborough Estate

LPReviewSiteSubmissions

CBC and EDDC Boundary

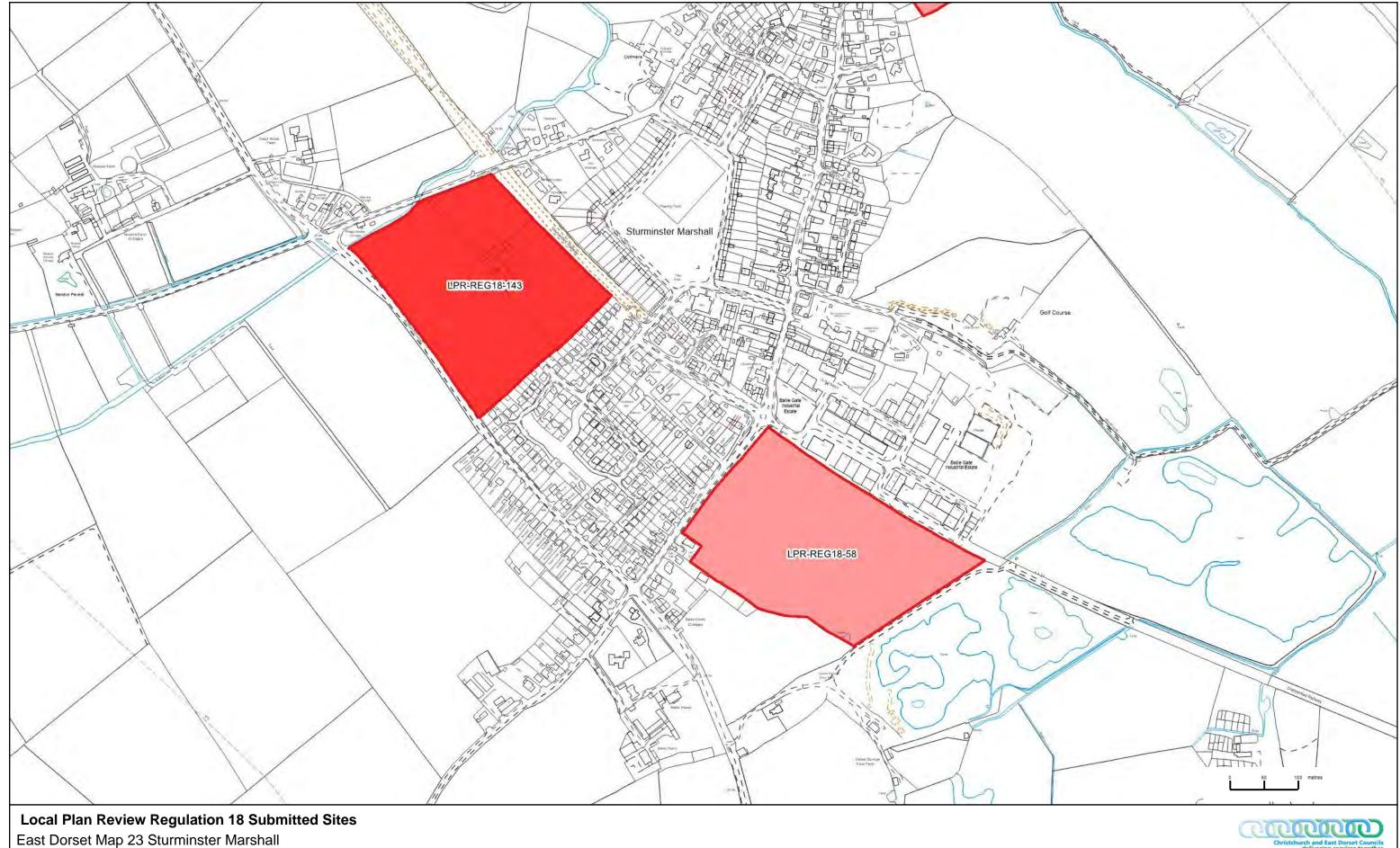
Christchurch and East Dorset Councils delivering services together

Scale: 1:2500 @ A3

Date: 23 February 2017 Creator: Planning Policy

This map is produced from Ordnance Survey material with the permissic of Ordnance Survey on behalf of the Controller of Her Majesty's Statione Office (c) Crown Copyright. Unauthorised reproduction infringes Crown





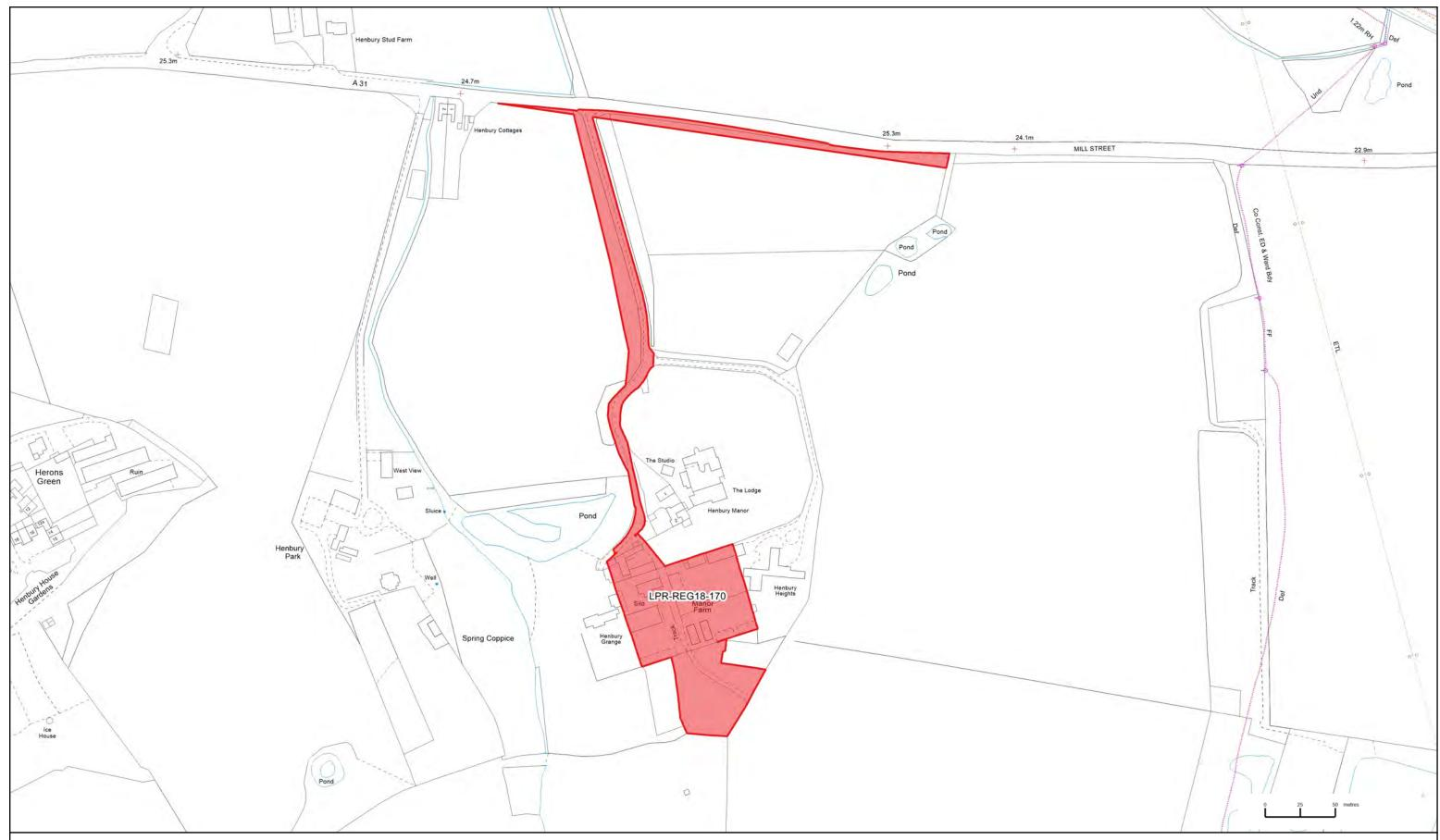
LPReviewSiteSubmissions

CBC and EDDC Boundary

Scale: 1:5000 @ A3 Date: 23 February 2017

Creator: Planning Policy





Local Plan Review Regulation 18 Sbmitted Site

East Dorset Map 23A Sturminster Marshall



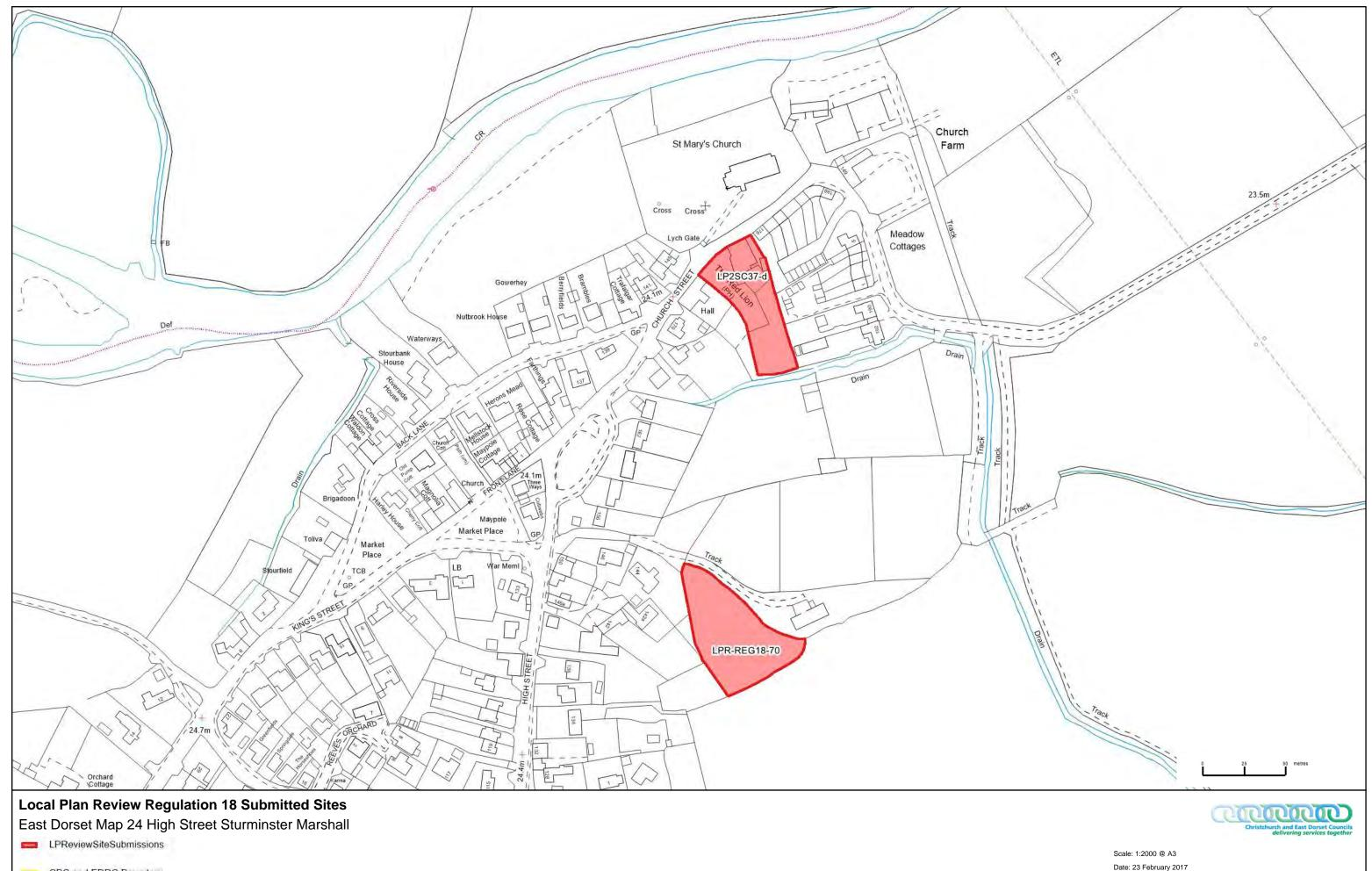
Scale: 1:2500 @ A3

Date: 02 November 2017

Creato

This map is produced from Ordnance Survey material with the permissic of Ordnance Survey on behalf of the Controller of Her Majesty's Statione Office (c) Crown Copyright. Unauthorised reproduction infringes Crown copyright and may lead to prosecution or civil proceedings.

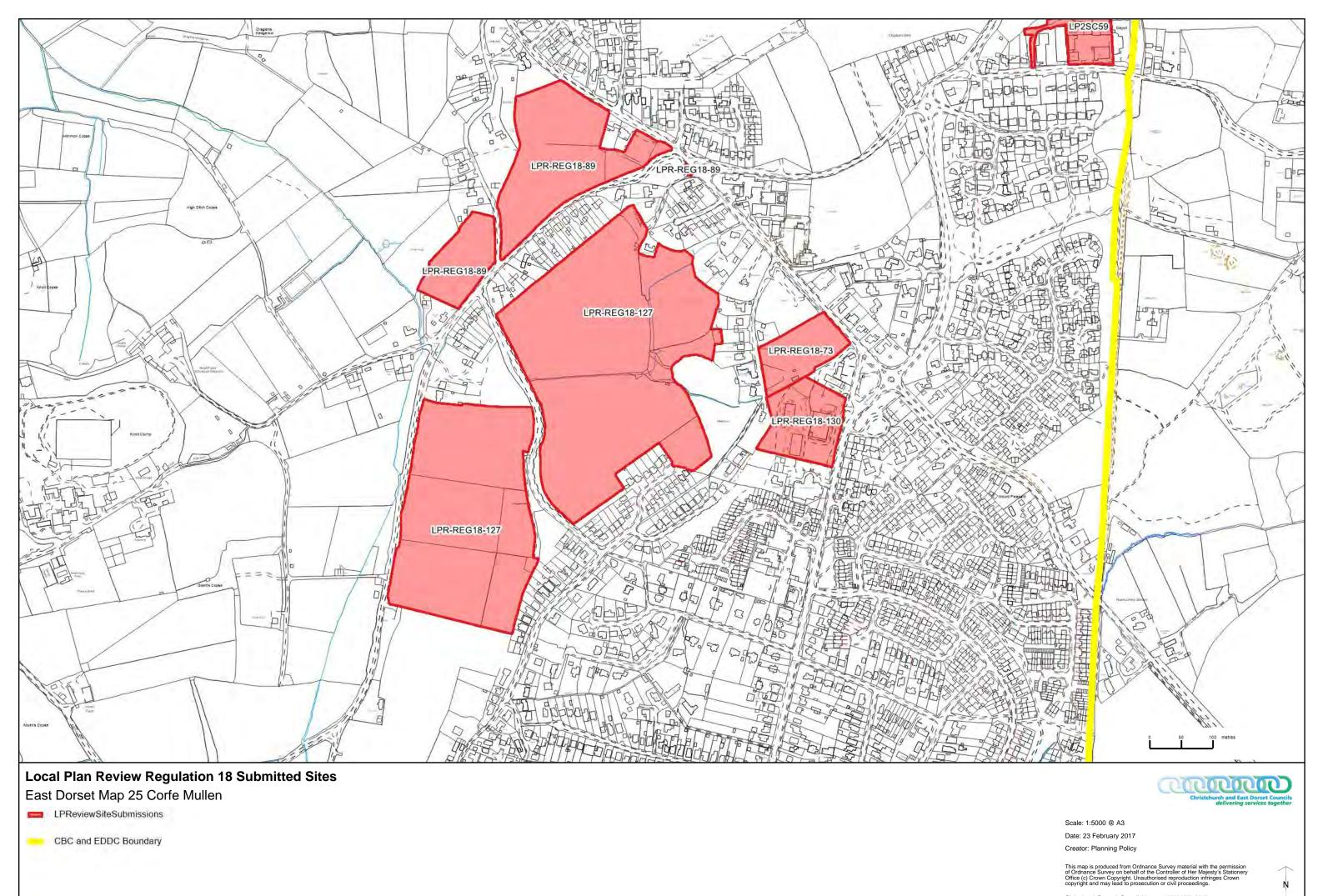


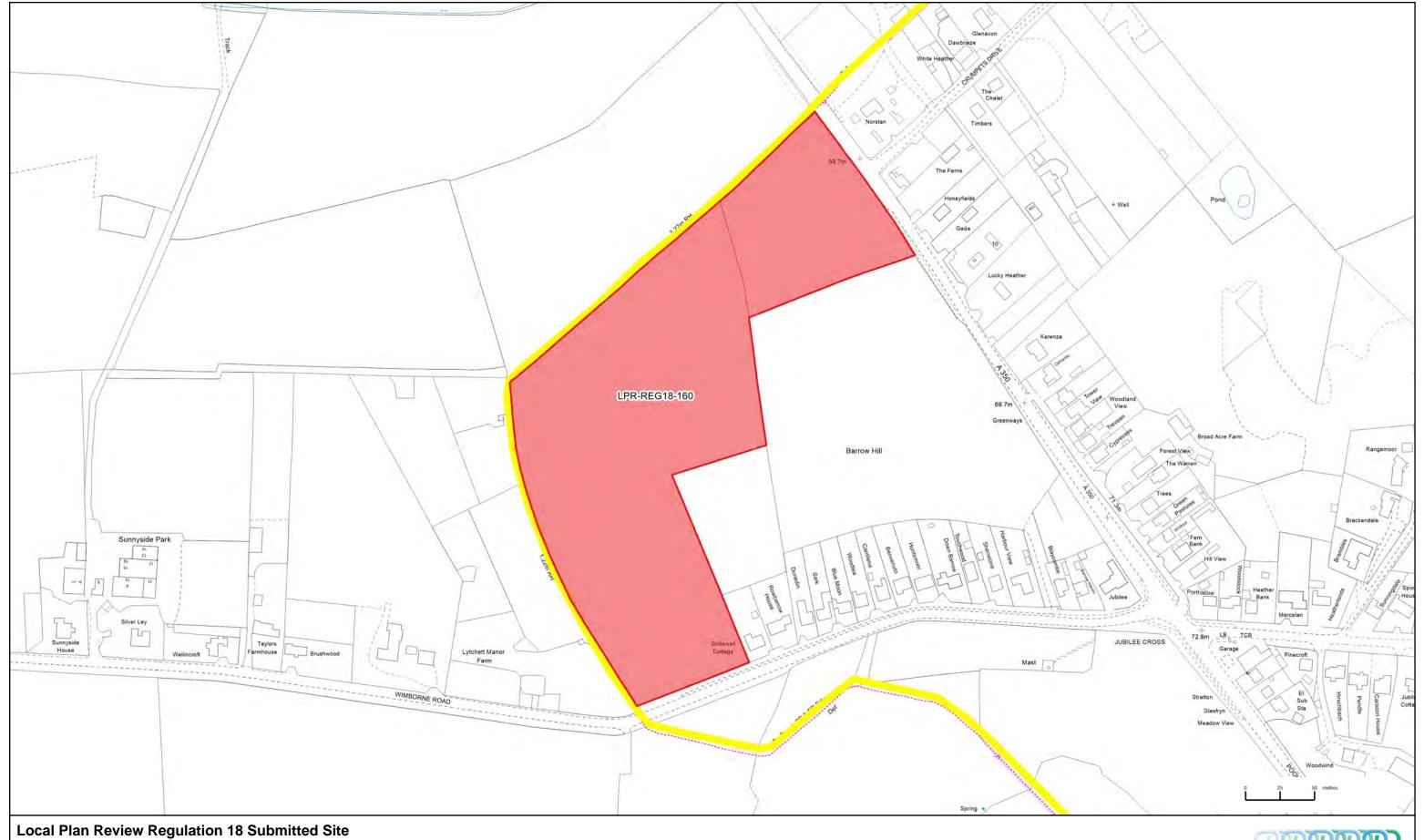




Date: 23 February 2017 Creator: Planning Policy







East Dorset Map 25A Corfe Mullen



Scale: 1:2500 @ A3

Date: 02 November 2017

Creator:

This map is produced from Ordnance Survey material with the permissio of Ordnance Survey on behalf of the Controller of Her Majesty's Statione Office (c) Crown Copyright. Unauthorised reproduction infringes Crown copyright and may lead to prosecution or civil proceedings.

Christchurch Borough Council. Licence: 100024379. 2017
Fast Dorset District Council Licence: 100024319, 2017





East Dorset Map 25B Corfe Mullen



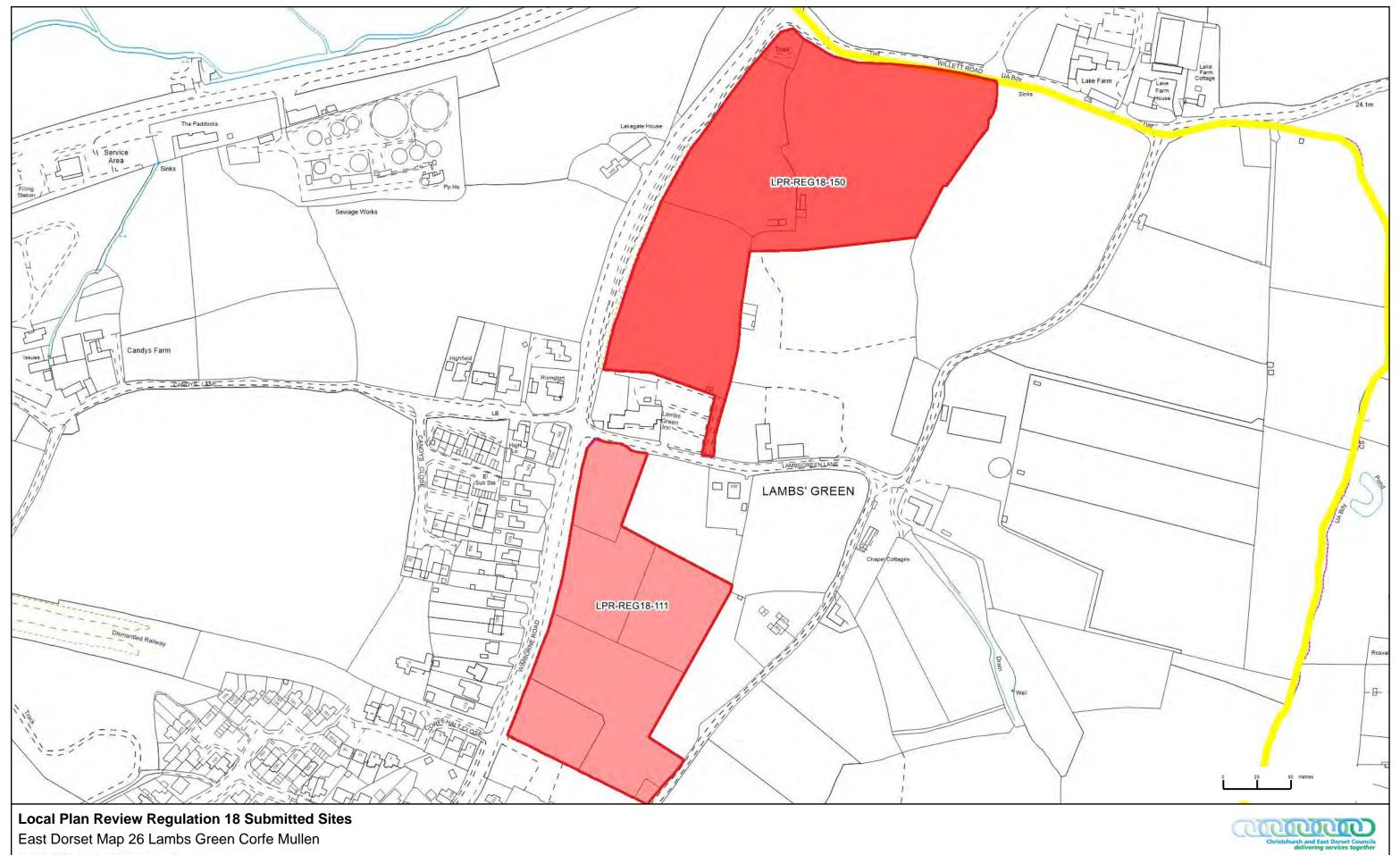
Scale: 1:2000 @ A3

Date: 02 November 2017

Creator

This map is produced from Ordnance Survey material with the permission of Ordnance Survey on behalf of the Controller of Her Majesty's Stationery Office (c) Crown Copyright. Unauthorised reproduction infringes Crown copyright and may lead to prosecution or civil proceedings.





LPReviewSiteSubmissions

CBC and EDDC Boundary

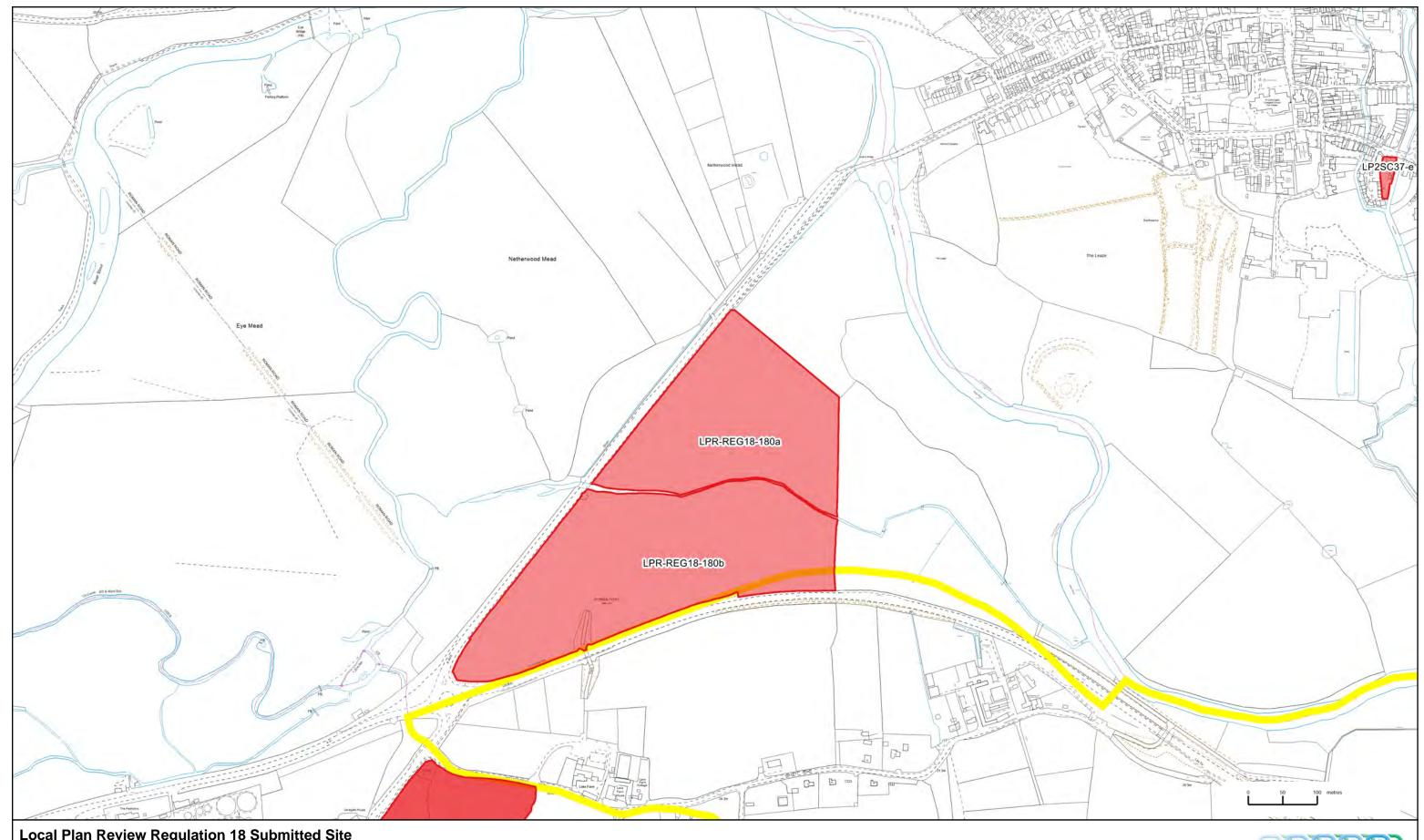
Scale: 1:2500 @ A3

Date: 23 February 2017

Creator: Planning Policy

This map is produced from Ordnance Survey material with the permission of Ordnance Survey on behalf of the Controller of Her Majesty's Stationery Office (c) Crown Copyright. Unauthorised reproduction infringes Crown convicint and may lead to prosecution or civil proceedings.





Local Plan Review Regulation 18 Submitted Site

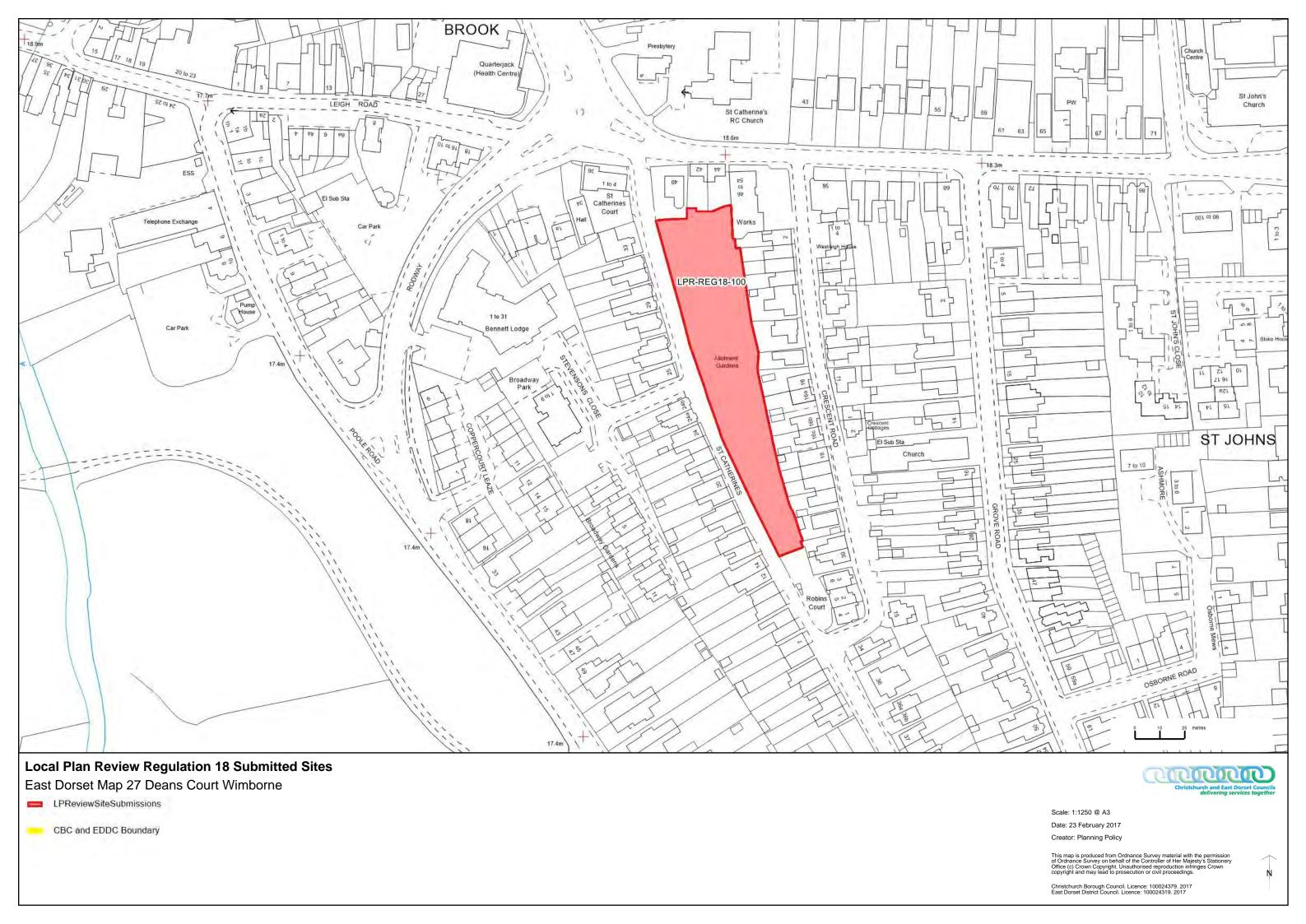
East Dorset Map 26A Corfe Mullen

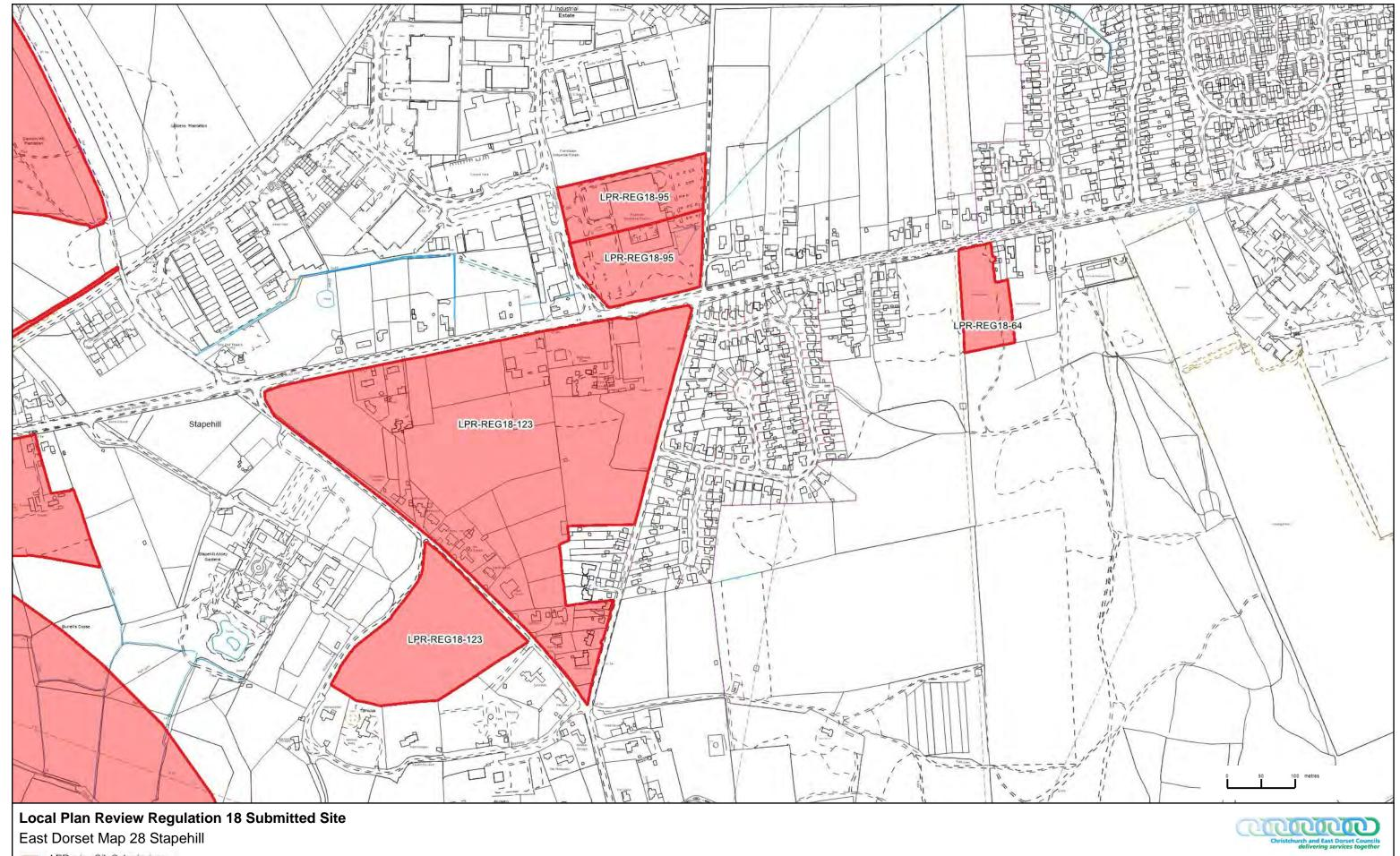


Scale: 1:5000 @ A3

Date: 02 November 2017







LPReviewSiteSubmissions

CBC and EDDC Boundary

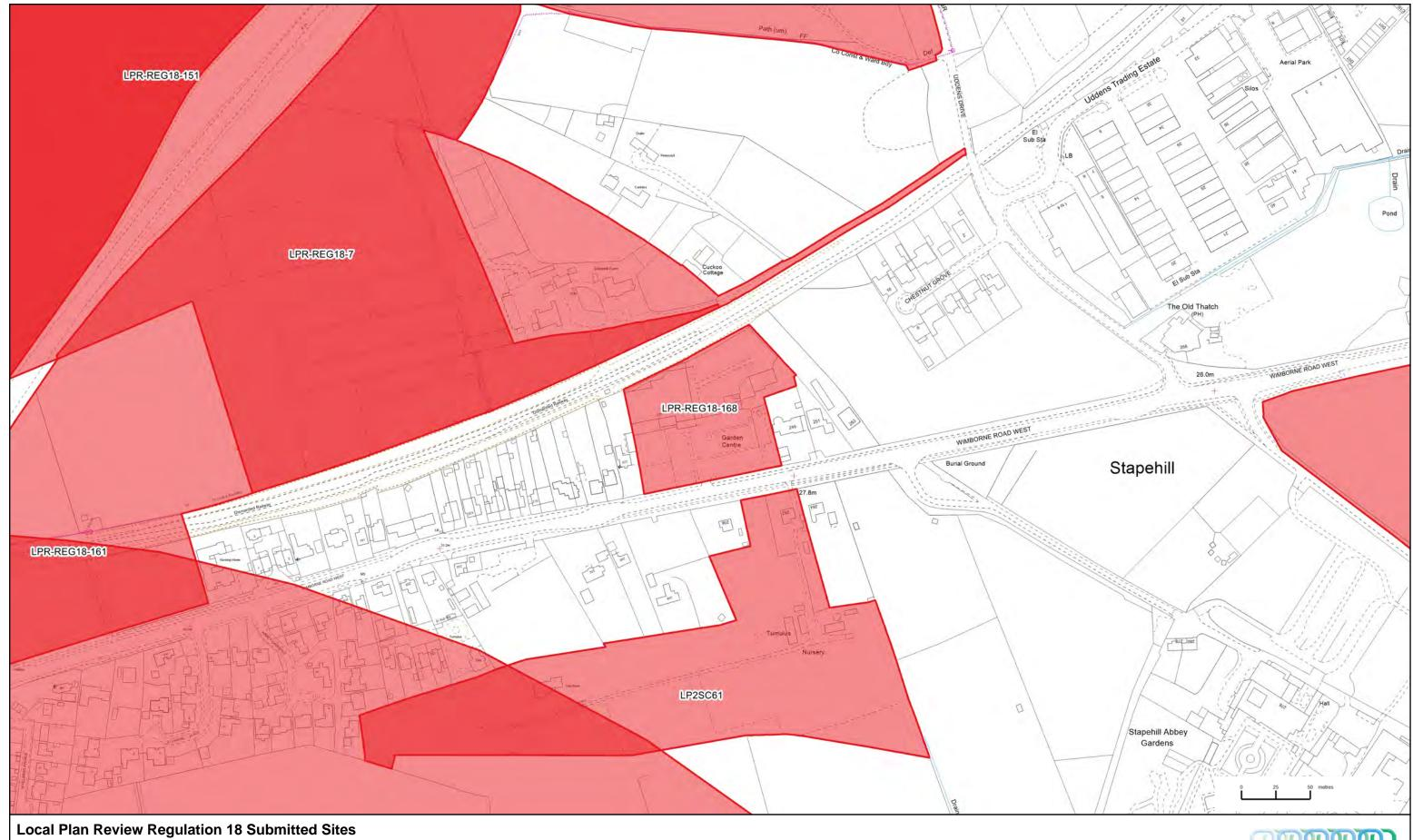
Scale: 1:5000 @ A3

Date: 23 February 2017

Creator: Planning Policy

This map is produced from Ordnance Survey material with the permission of Ordnance Survey on behalf of the Controller of Her Majesty's Stationery Office (c) Crown Copyright. Unauthorised reproduction infringes Crown convigint and may lead to prosecution or civil proceedings.





East Dorset Map 28A Stapehill



Scale: 1:2500 @ A3

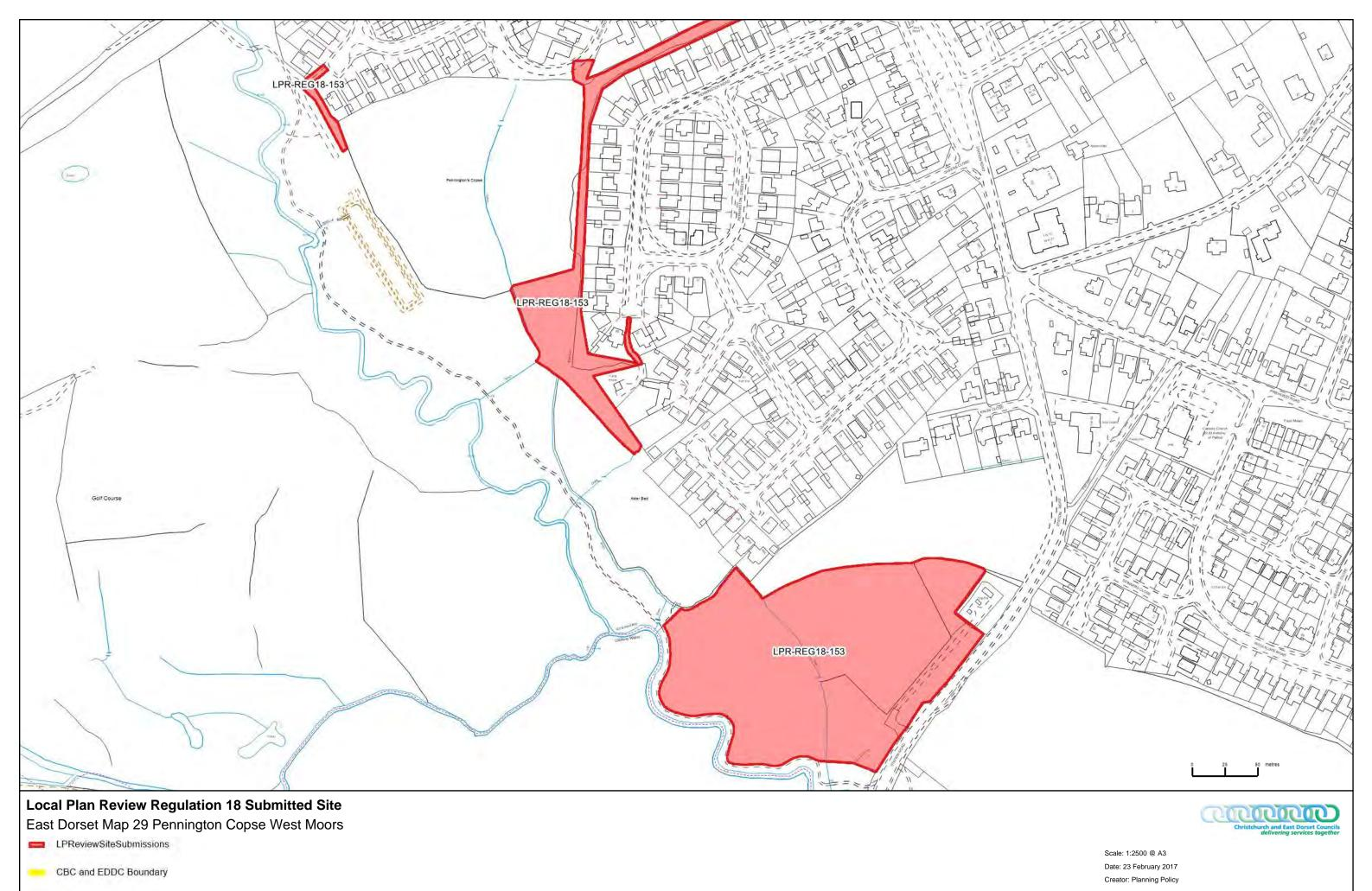
Date: 02 November 2017

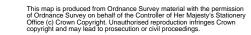
Creato

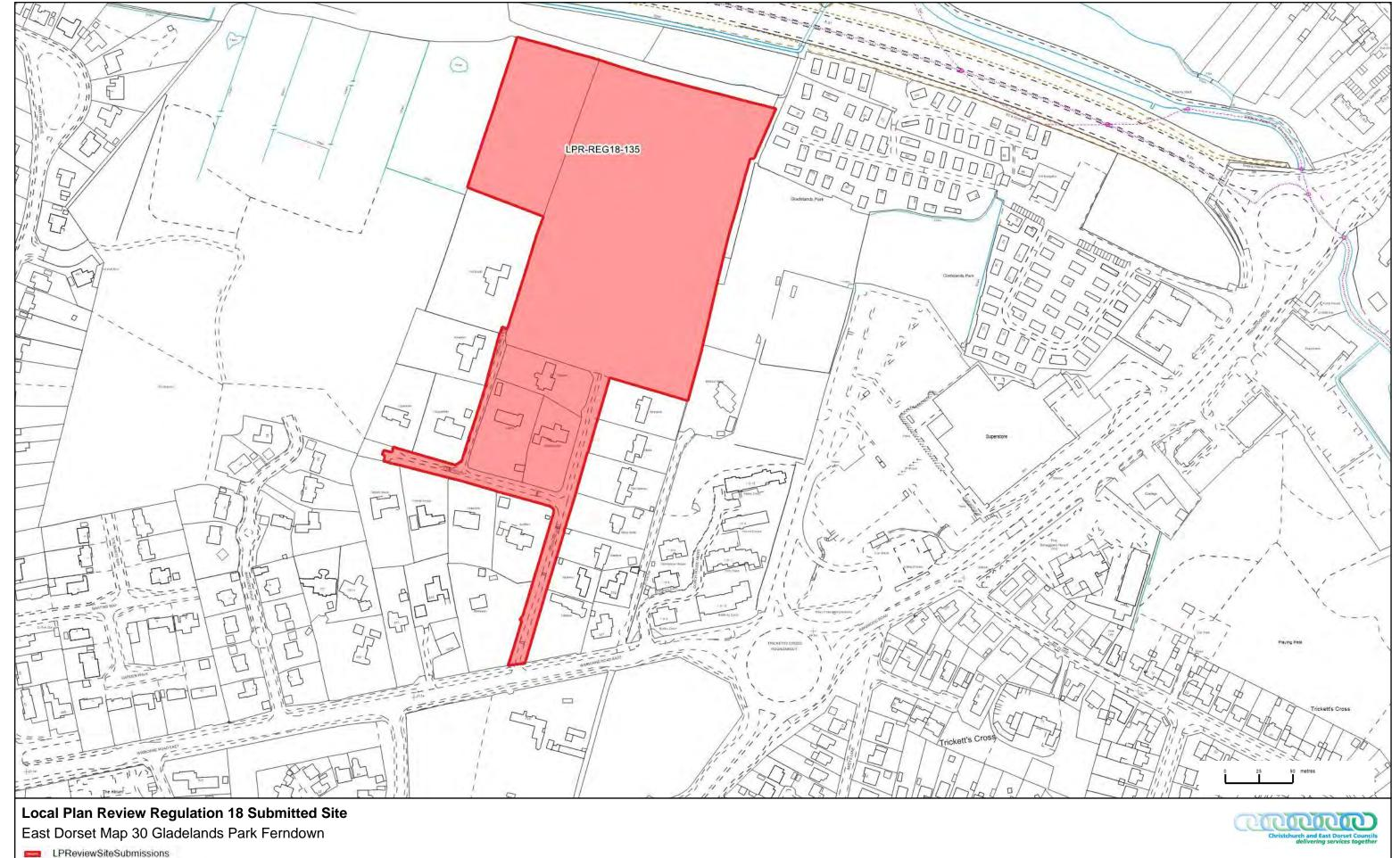
This map is produced from Ordnance Survey material with the permissio of Ordnance Survey on behalf of the Controller of Her Majesty's Statione Office (c) Crown Copyright. Unauthorised reproduction infringes Crown copyright and may lead to prosecution or civil proceedings.

Christchurch Borough Council, Licence: 100024379, 20 Fast Dorset District Council, Licence: 100024319, 2017



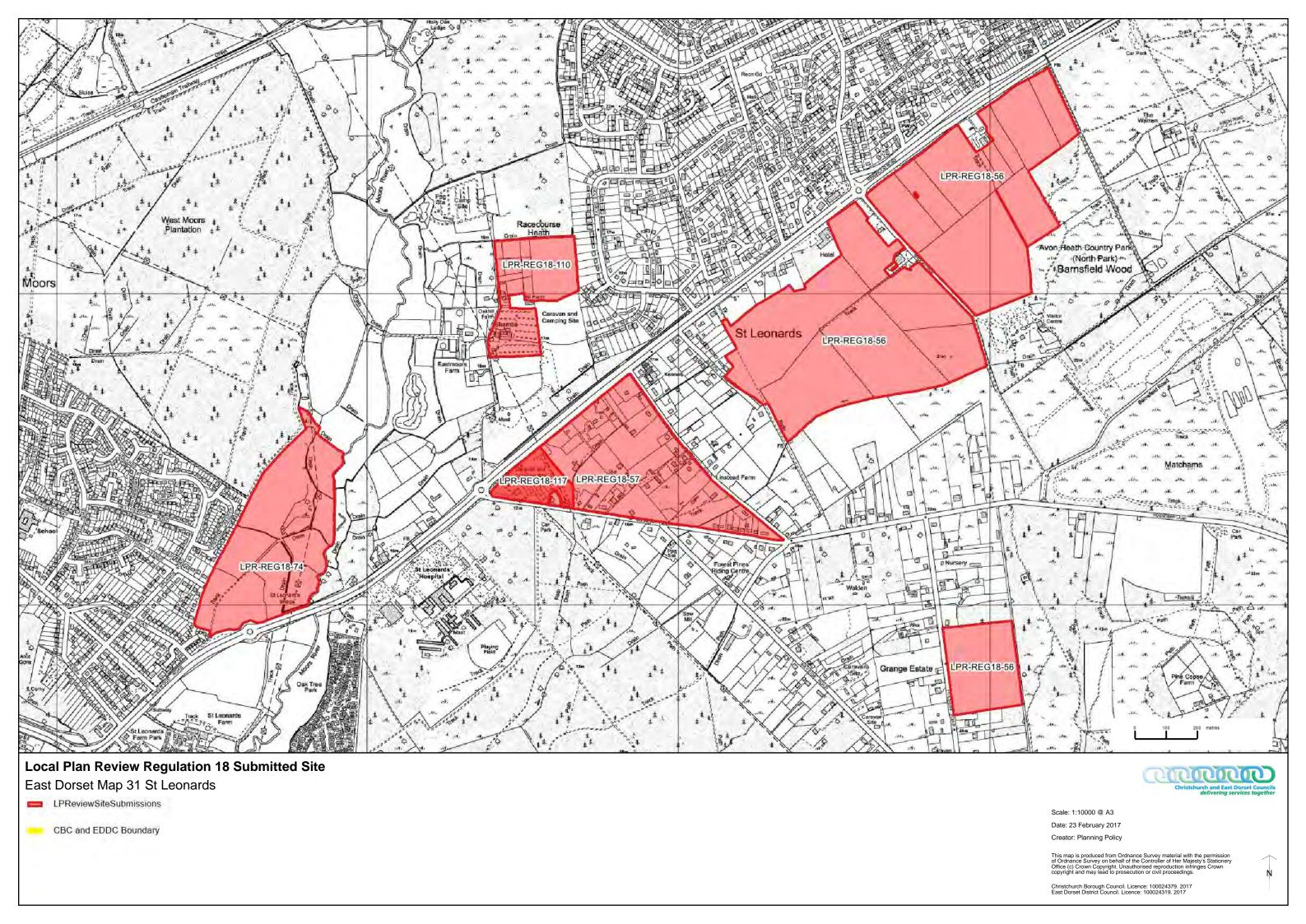


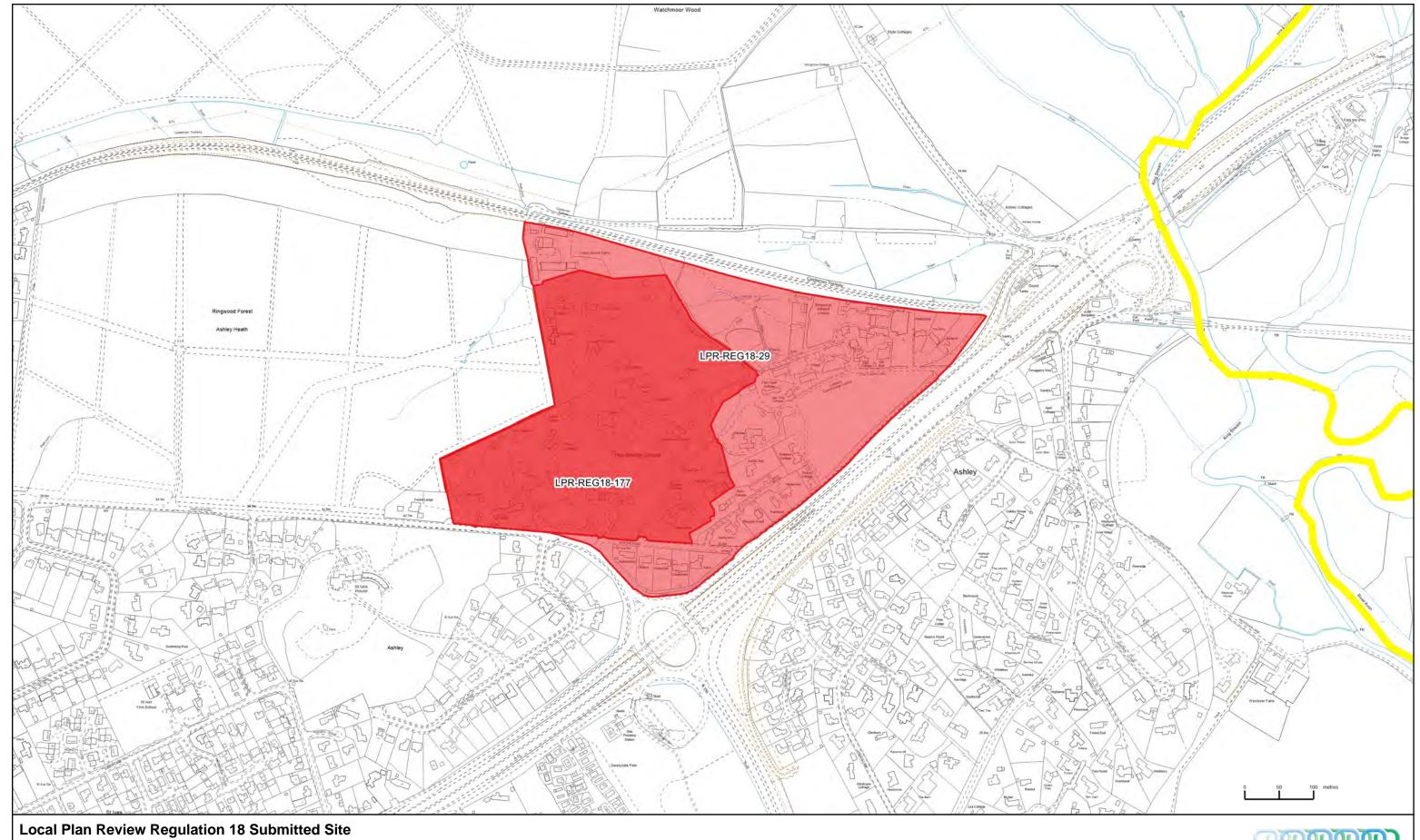




Scale: 1:2500 @ A3 Date: 23 February 2017 Creator: Planning Policy







**Local Plan Review Regulation 18 Submitted Site**East Dorset Map 32A Sheiling School St Leonards



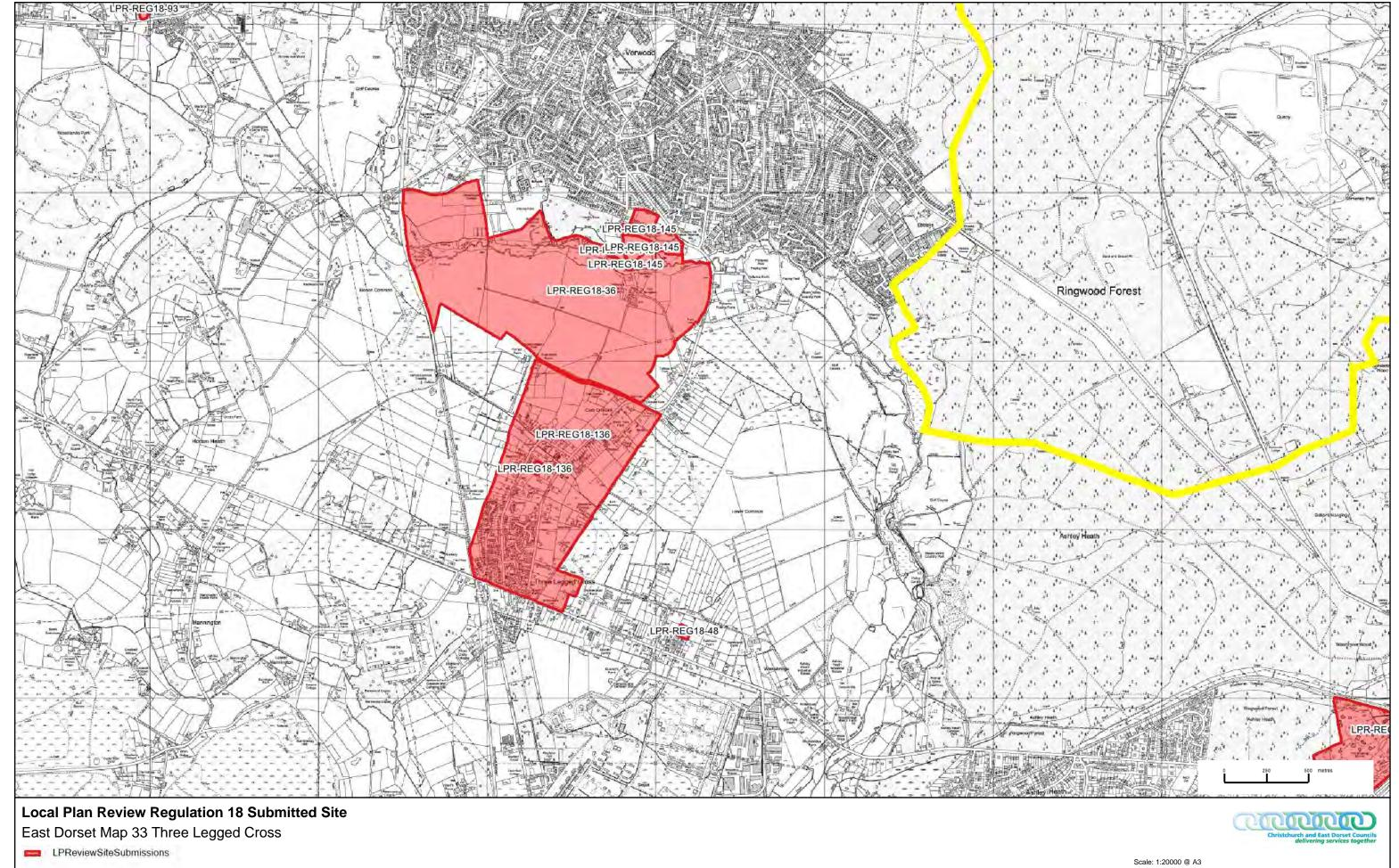
Scale: 1:5000 @ A3

Date: 02 November 2017

Creator:

This map is produced from Ordnance Survey material with the permission of Ordnance Survey on behalf of the Controller of Her Majesty's Stationery Office (c) Crown Copyright. Unauthorised reproduction infringes Crown copyright and may lead to prosecution or civil proceedings.



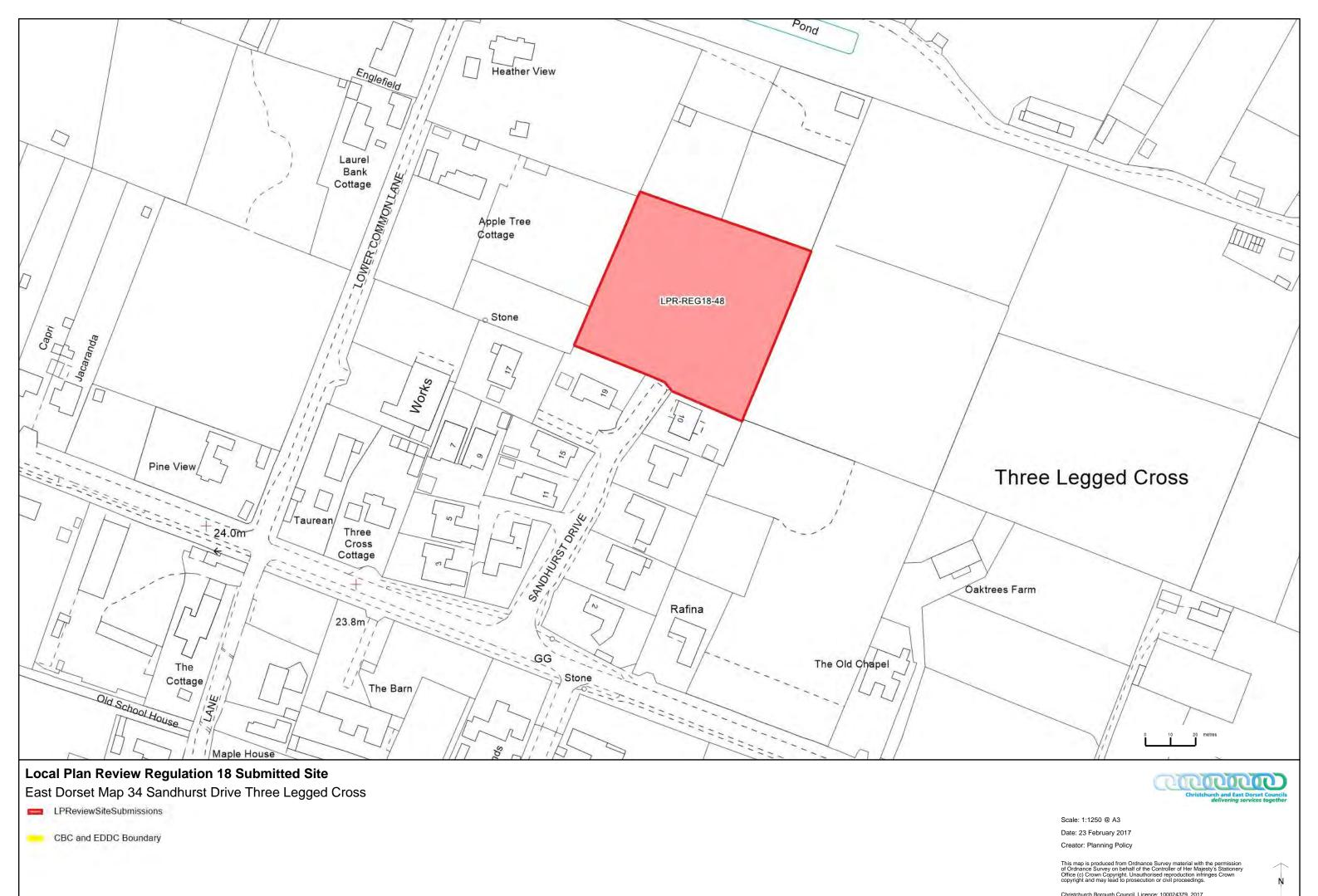


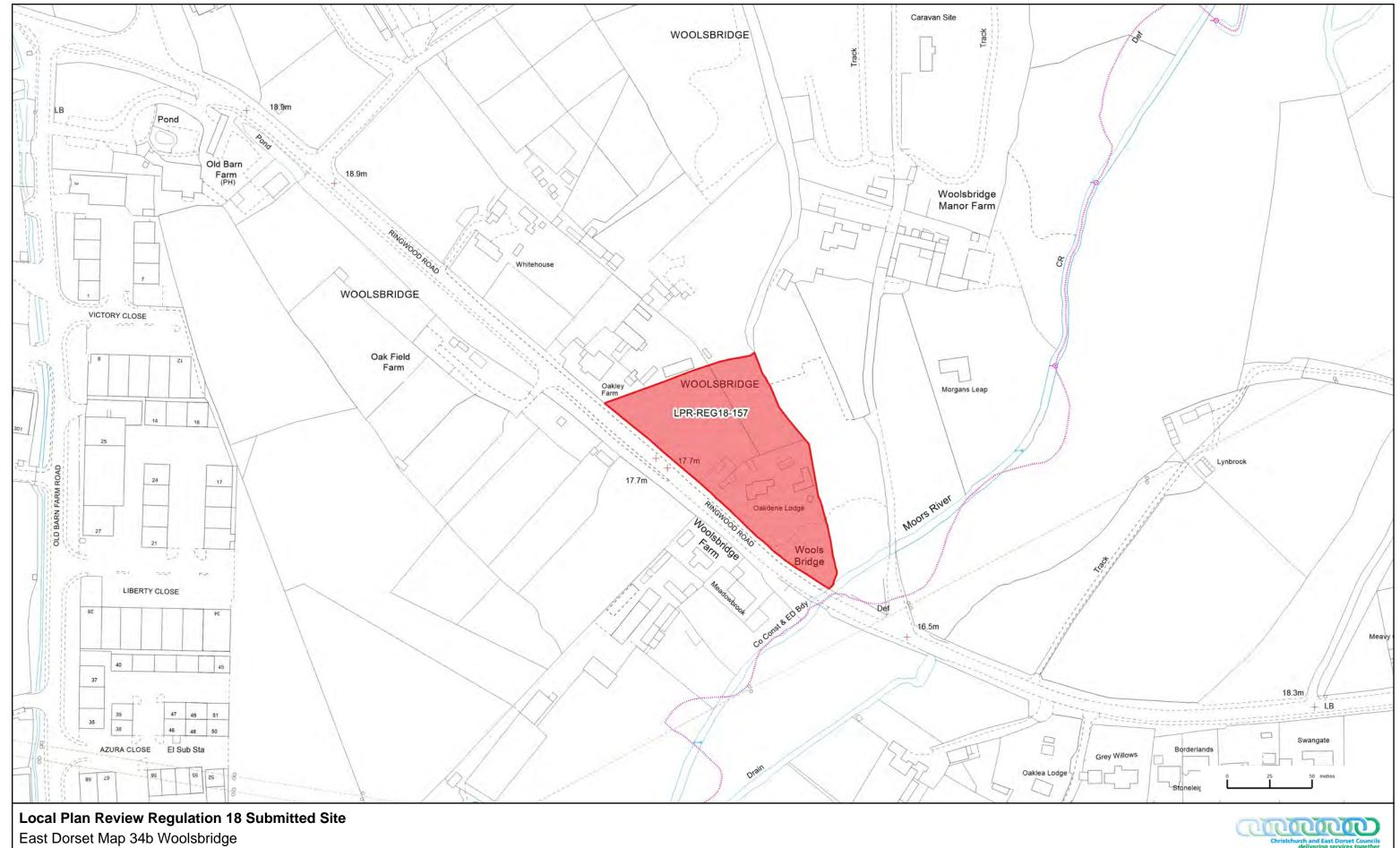
Date: 23 February 2017
Creator: Planning Policy

This map is produced from Ordnance Survey material with the

of Ordnance Survey on behalf of the Controller of Her Majesty's Stationery Office (c) Crown Copyright. Unauthorised reproduction intringes Crown copyright and may lead to prosecution or civil proceedings.



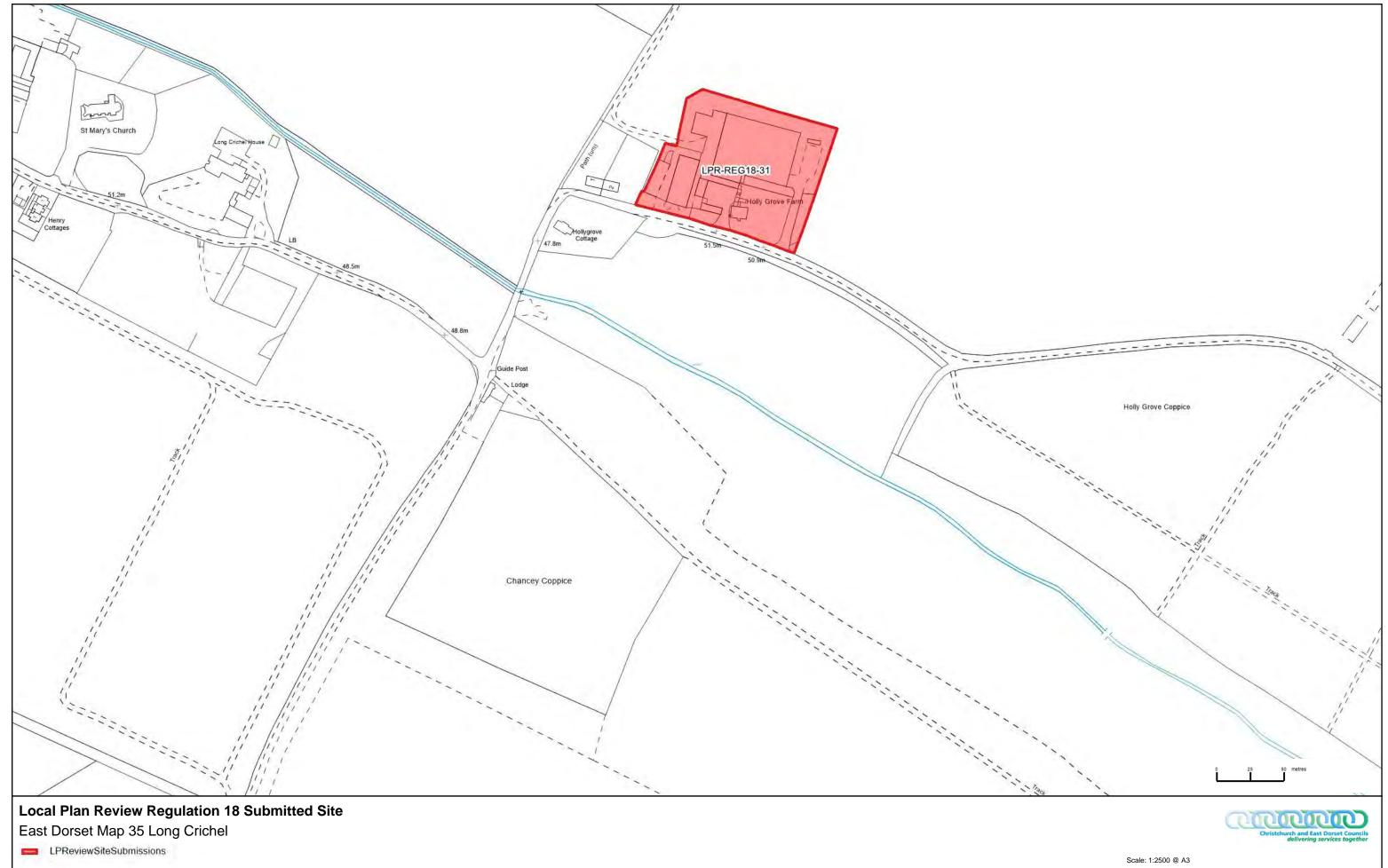






Scale: 1:2000 @ A3

Date: 19 October 2017



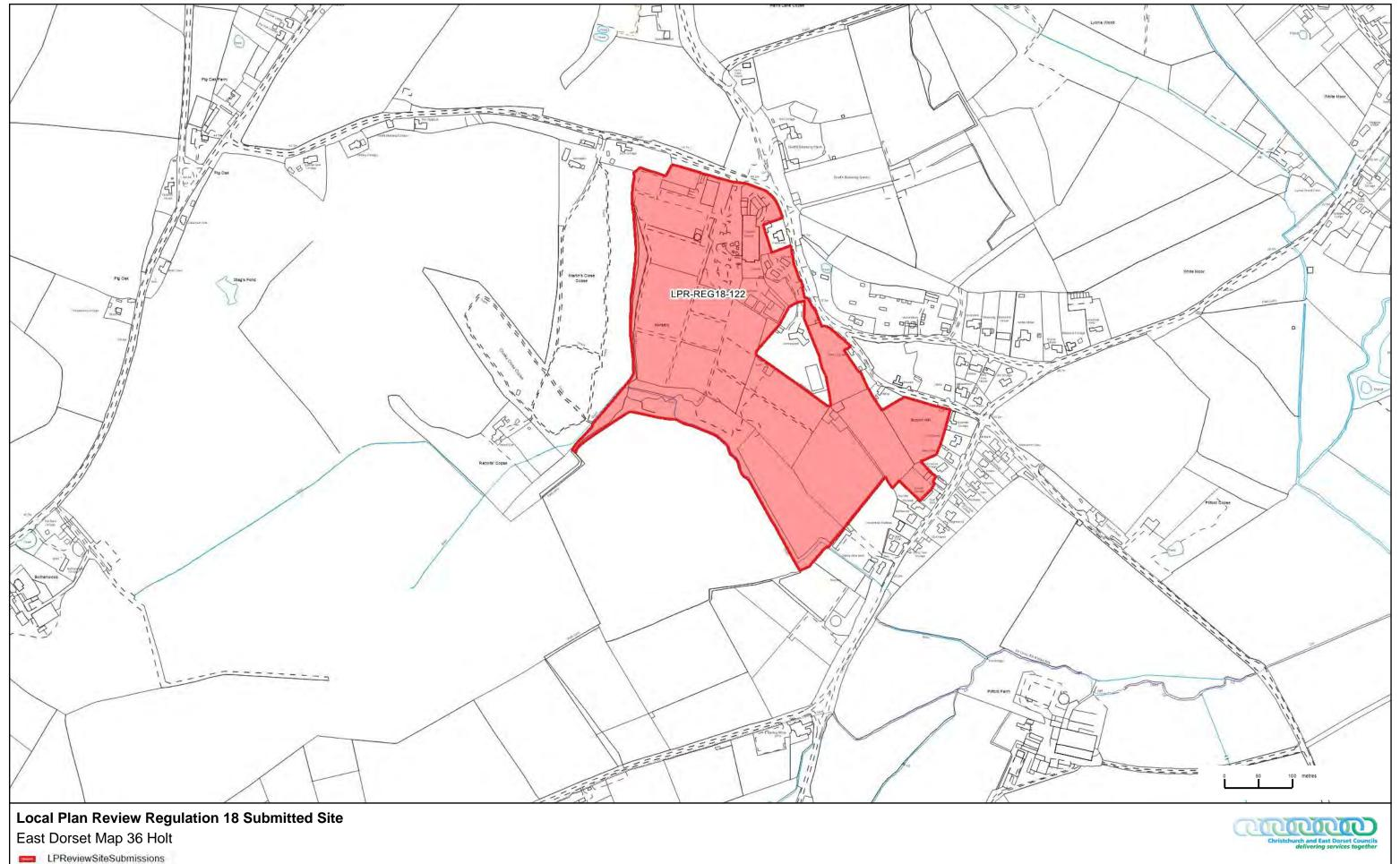
Scale: 1:2500 @ A3

Date: 27 February 2017

Creator: Planning Policy

This map is produced from Ordnance Survey material with the permission of Ordnance Survey on behalf of the Controller of Her Majesty's Stationer Office (c) Crown Copyright. Unauthorised reproduction infringes Crown copyright and may lead to prosecution or civil proceedings.

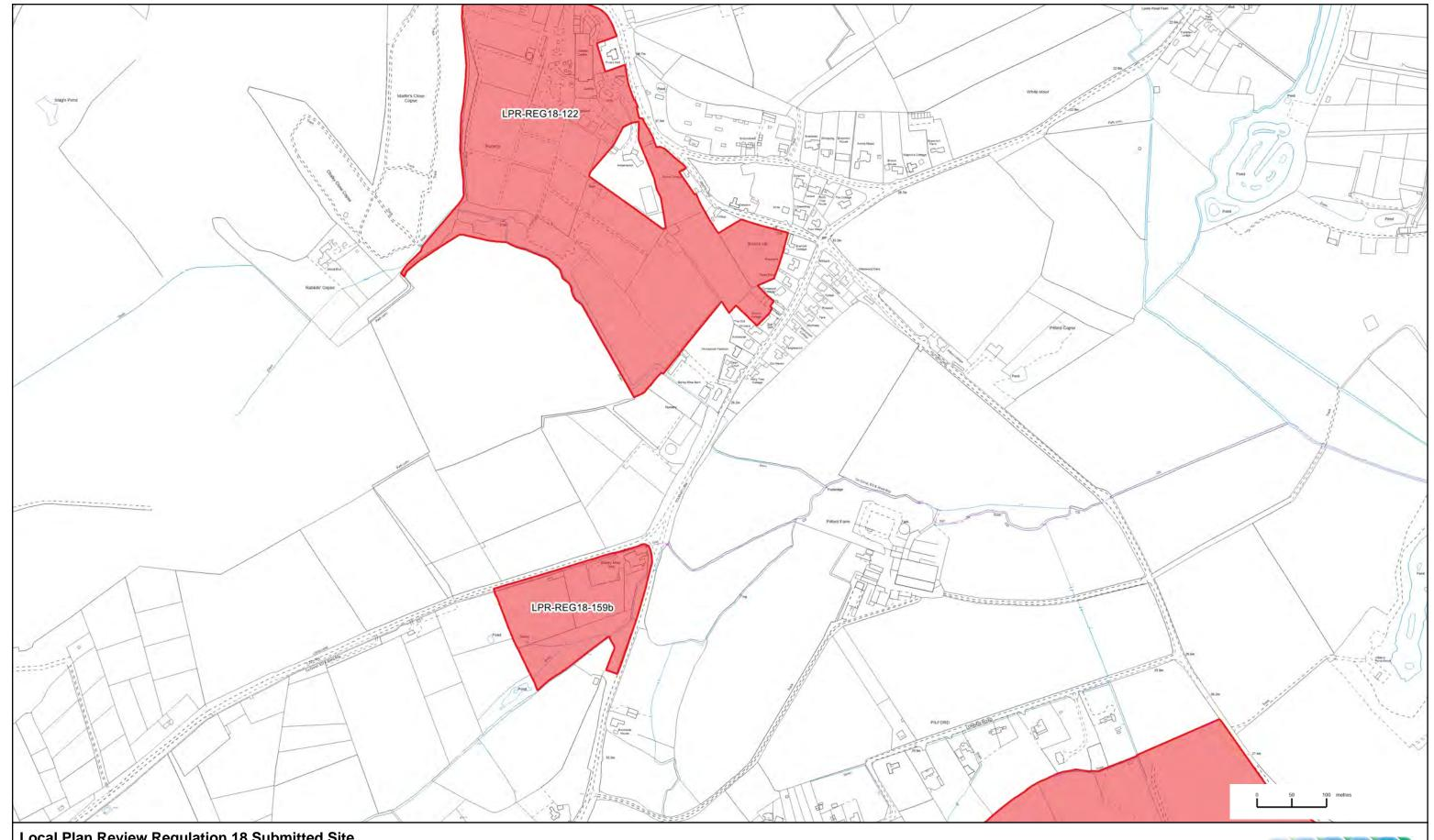




Scale: 1:5000 @ A3 Date: 27 February 2017

Creator: Planning Policy





Local Plan Review Regulation 18 Submitted Site

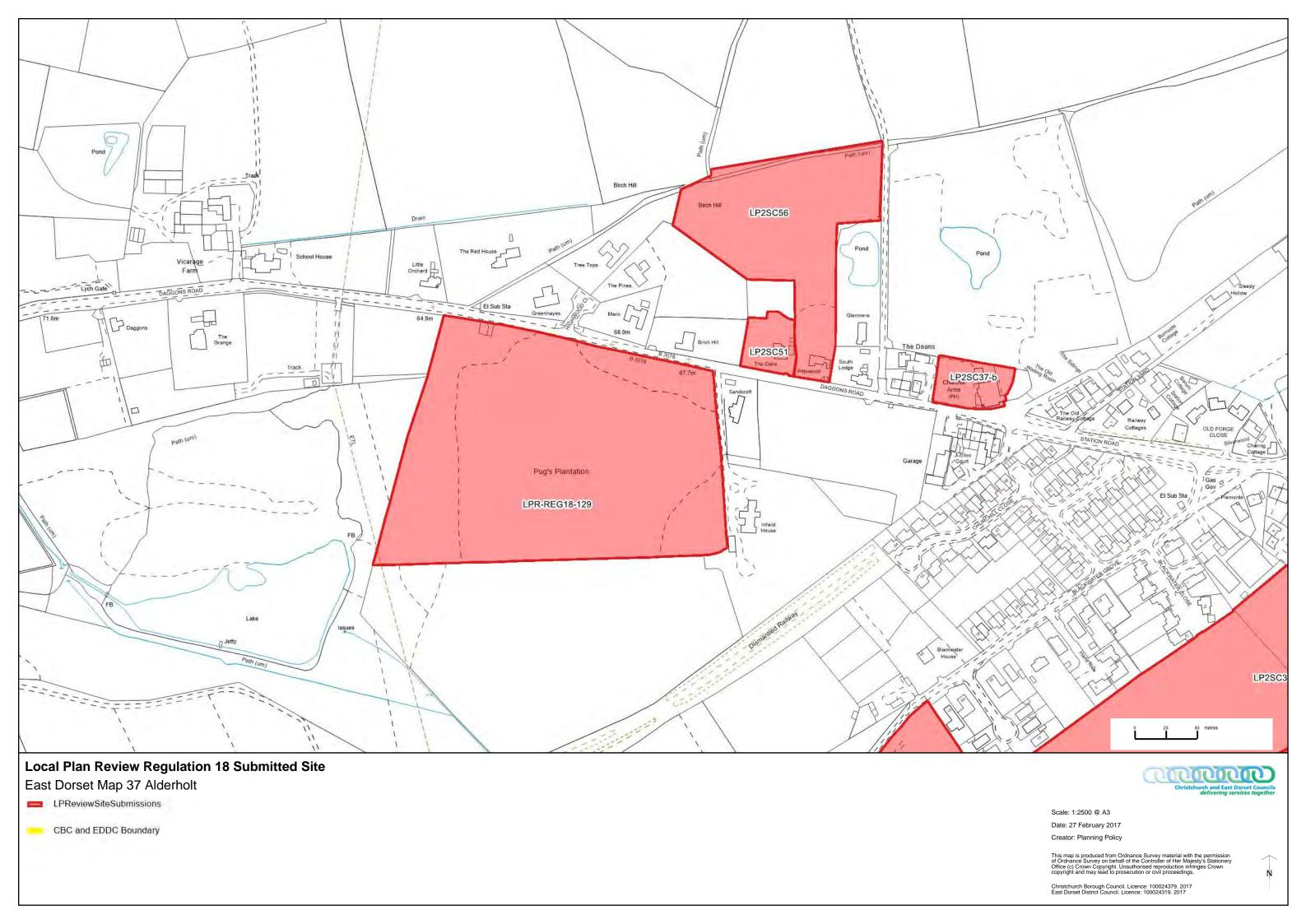
East Dorset Map 36A Holt

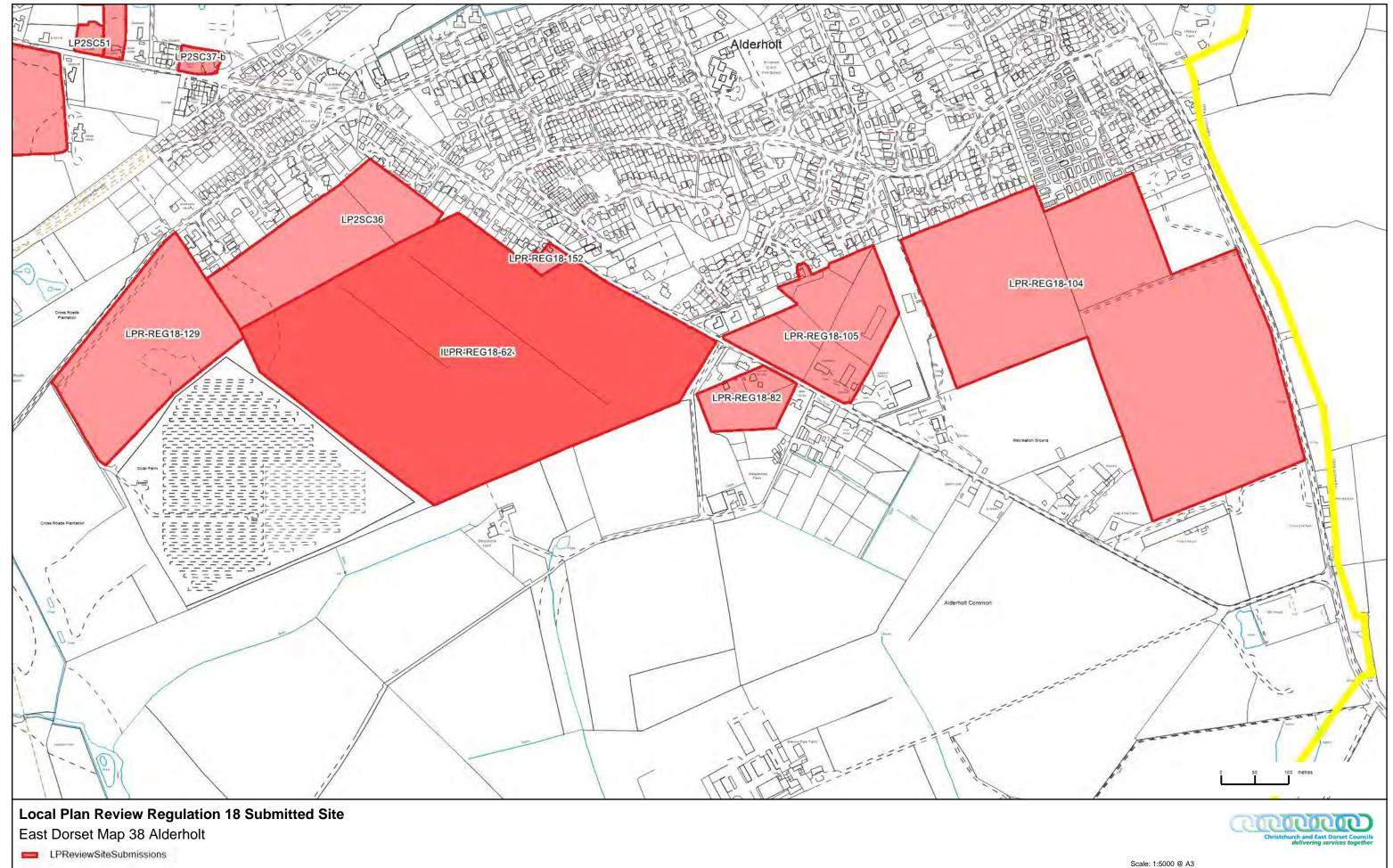


Scale: 1:5000 @ A3

Date: 24 October 2017



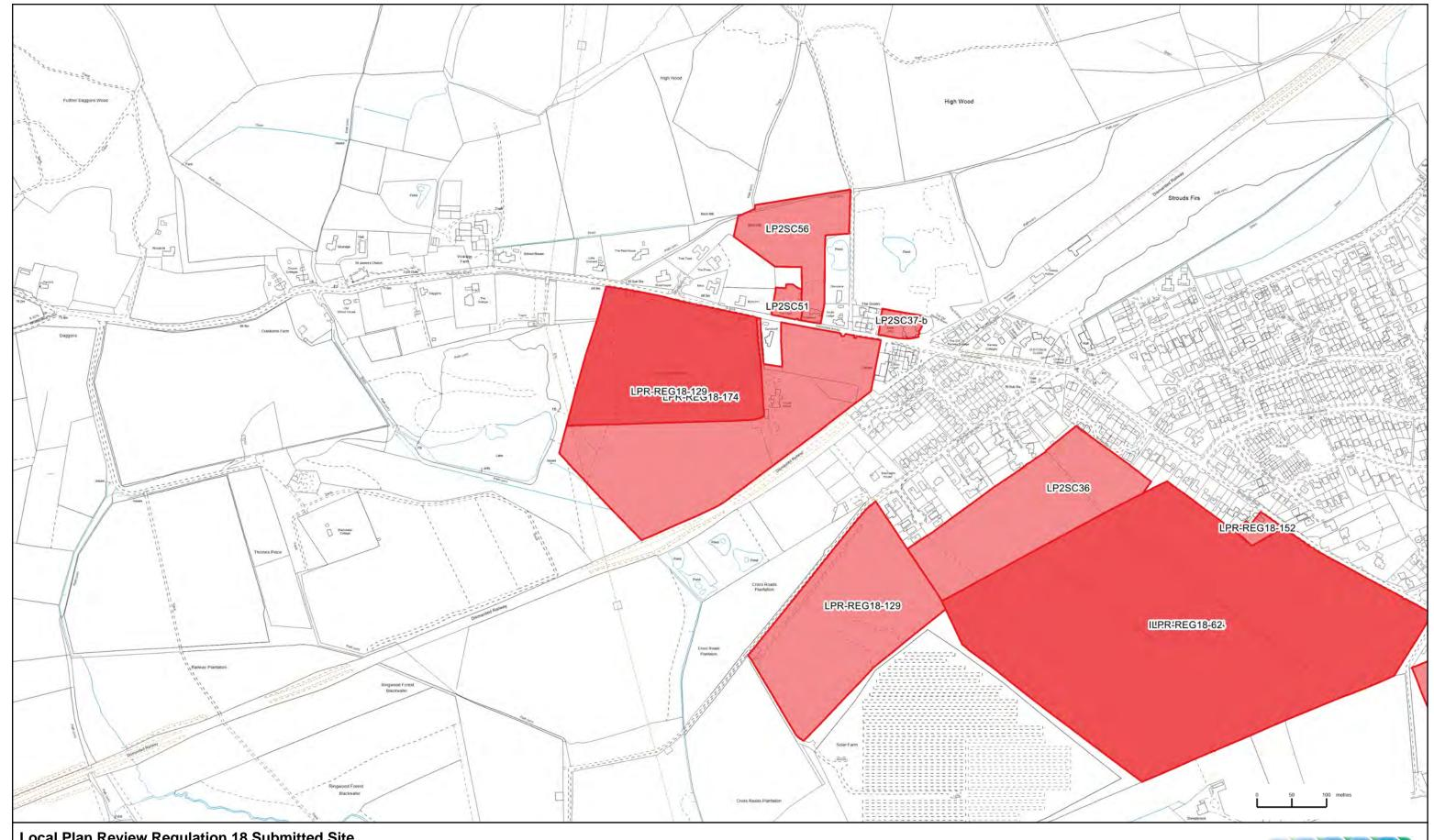




Date: 27 February 2017

Creator: Planning Policy





Local Plan Review Regulation 18 Submitted Site

East Dorset Map 37A Alderholt



Scale: 1:5000 @ A3

Date: 02 November 2017

