

# **Christchurch and East Dorset Local Plan Review**

## Regulation 18 (1) Responses to the Consultation on the Scope of Local Plan

Summary mapping by Response 'Comment ID' Number

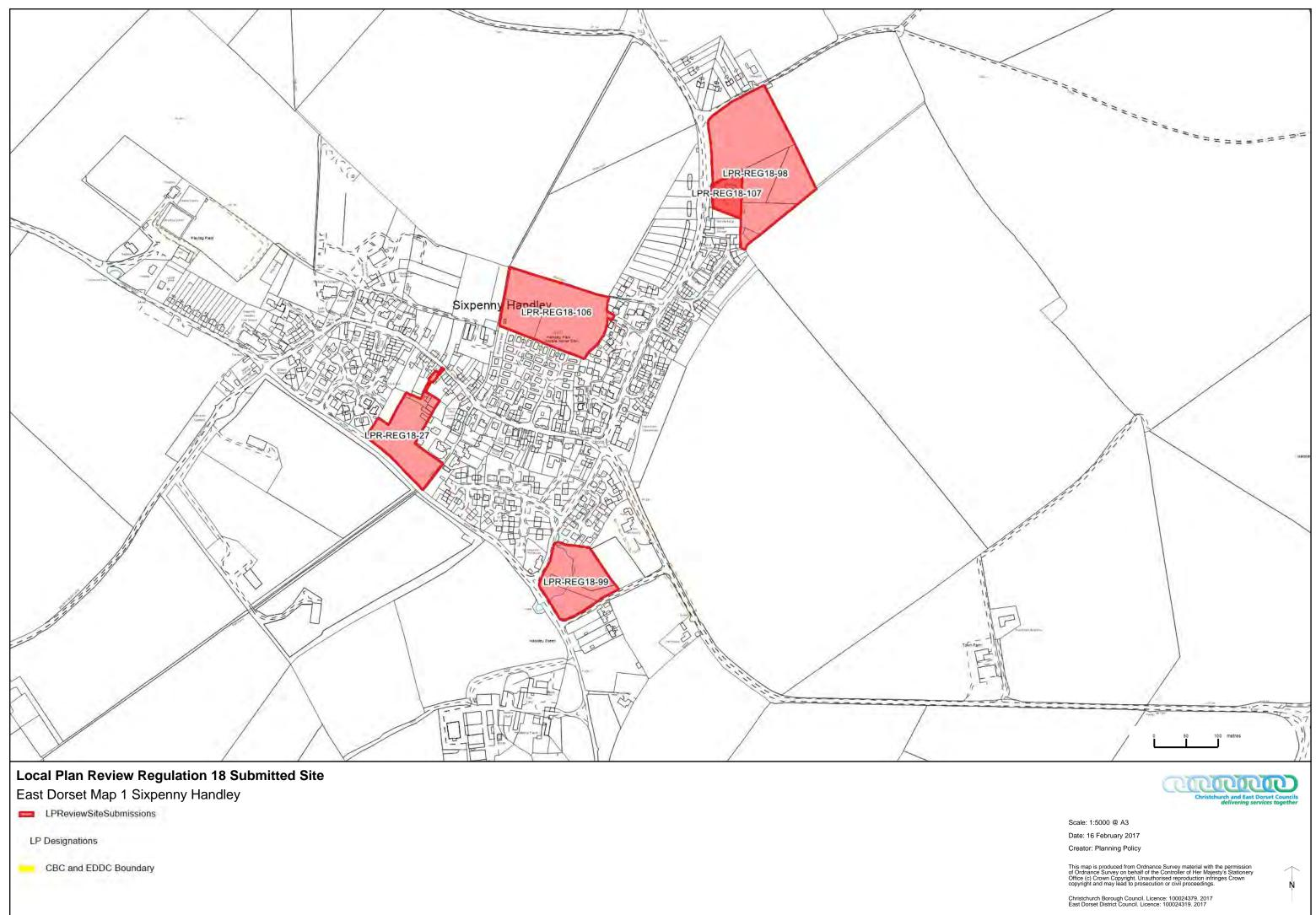
East Dorset Sites – Part 1

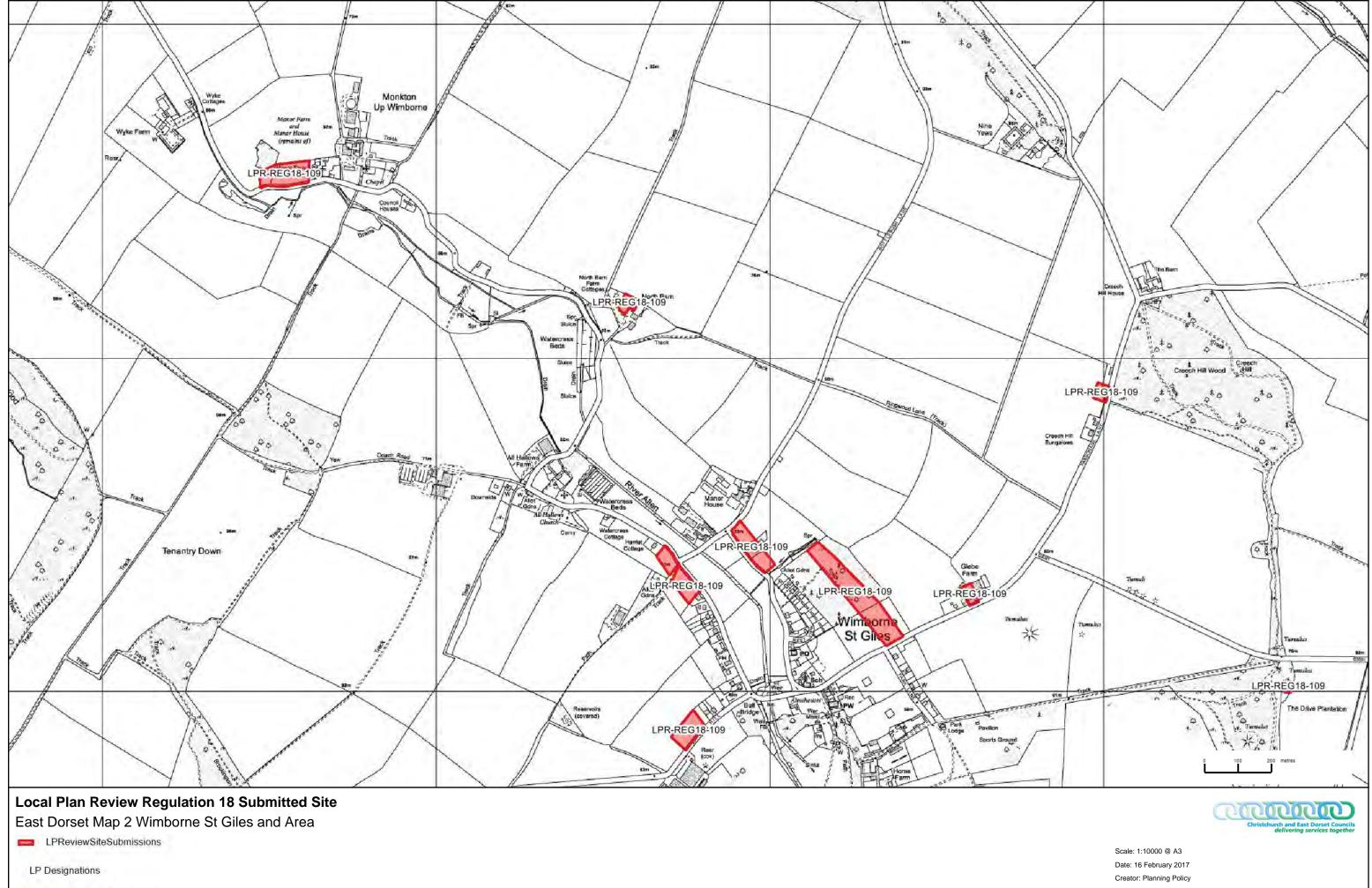


Prepared by Christchurch Borough Council and East Dorset District Council

February 2017



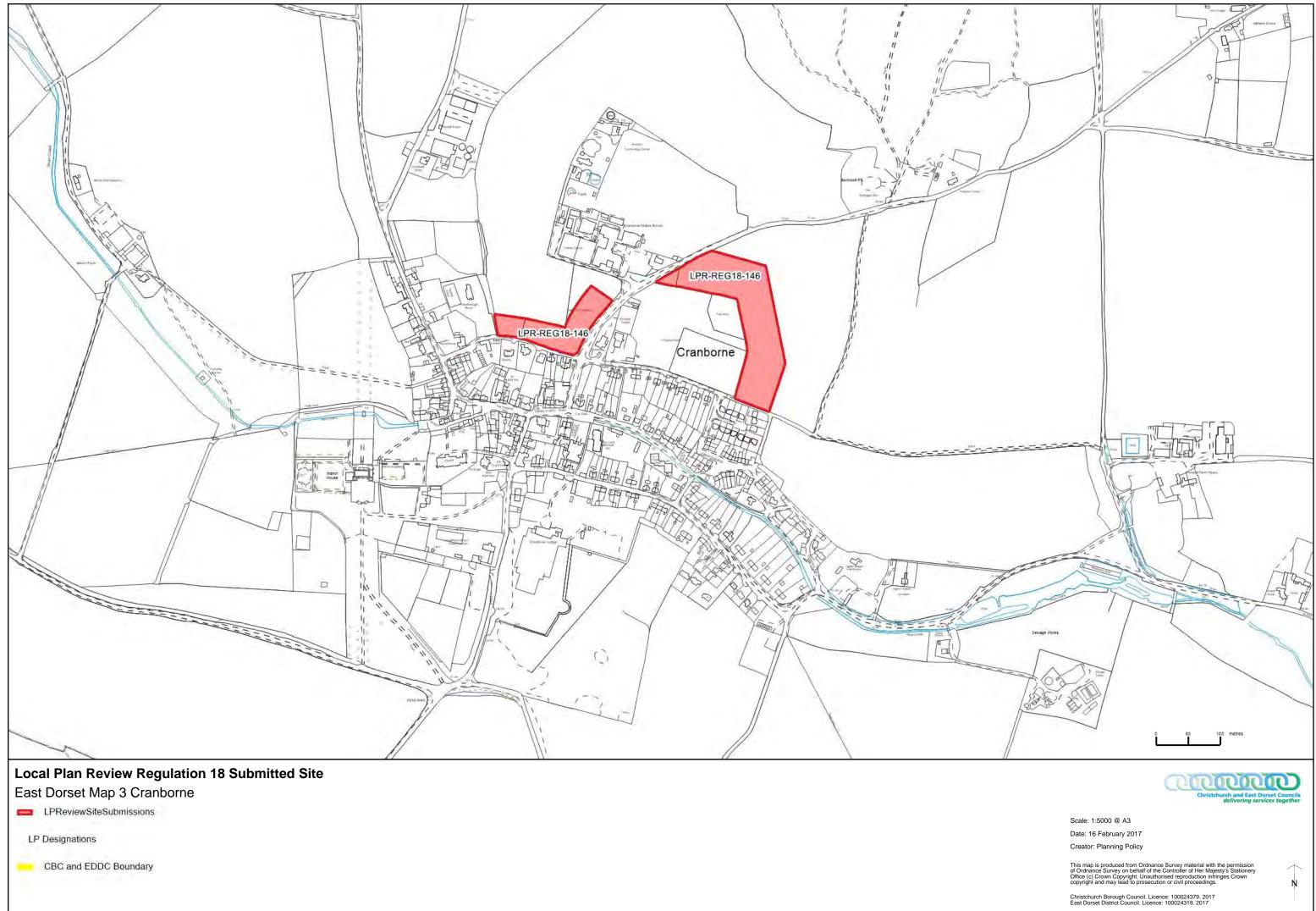


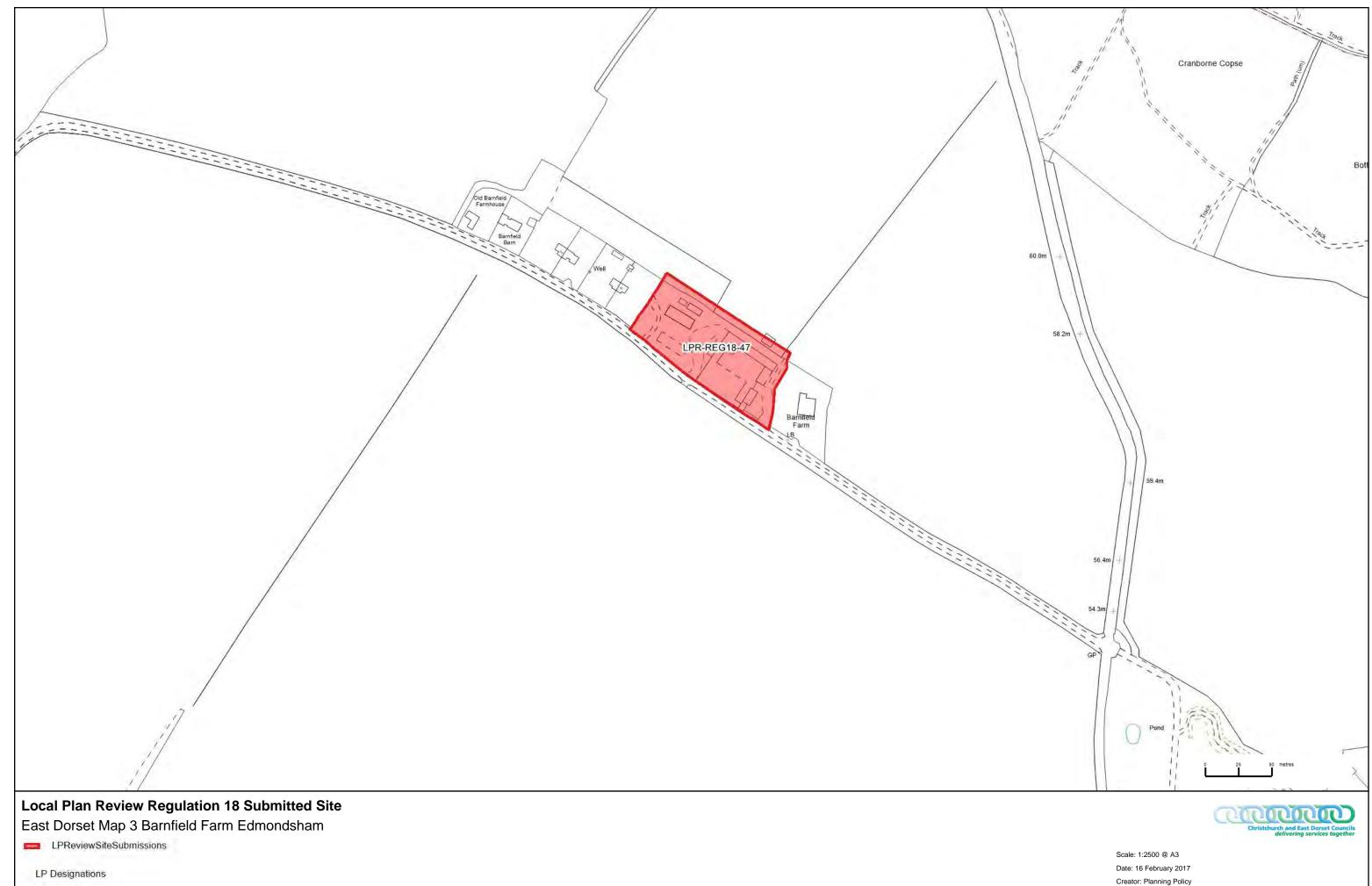


CBC and EDDC Boundary

This map is produced from Ordnance Survey material with the permission of Ordnance Survey on behalf of the Controller of Her Majesty's Stationery Office (-) Crown Copyright. Unauthorised reproduction infringes Crown copyright and may lead to prosecution or civil proceedings.

N

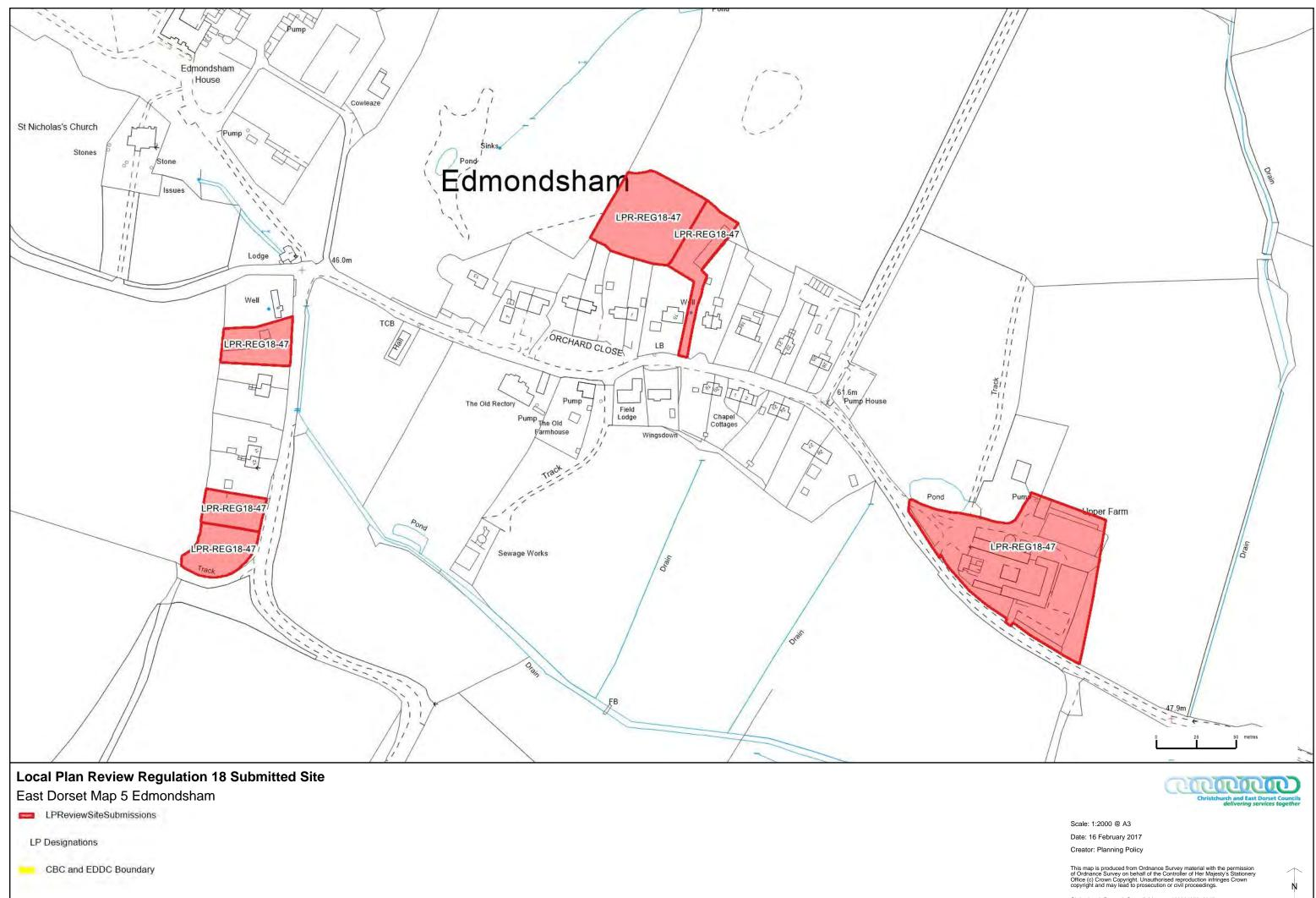


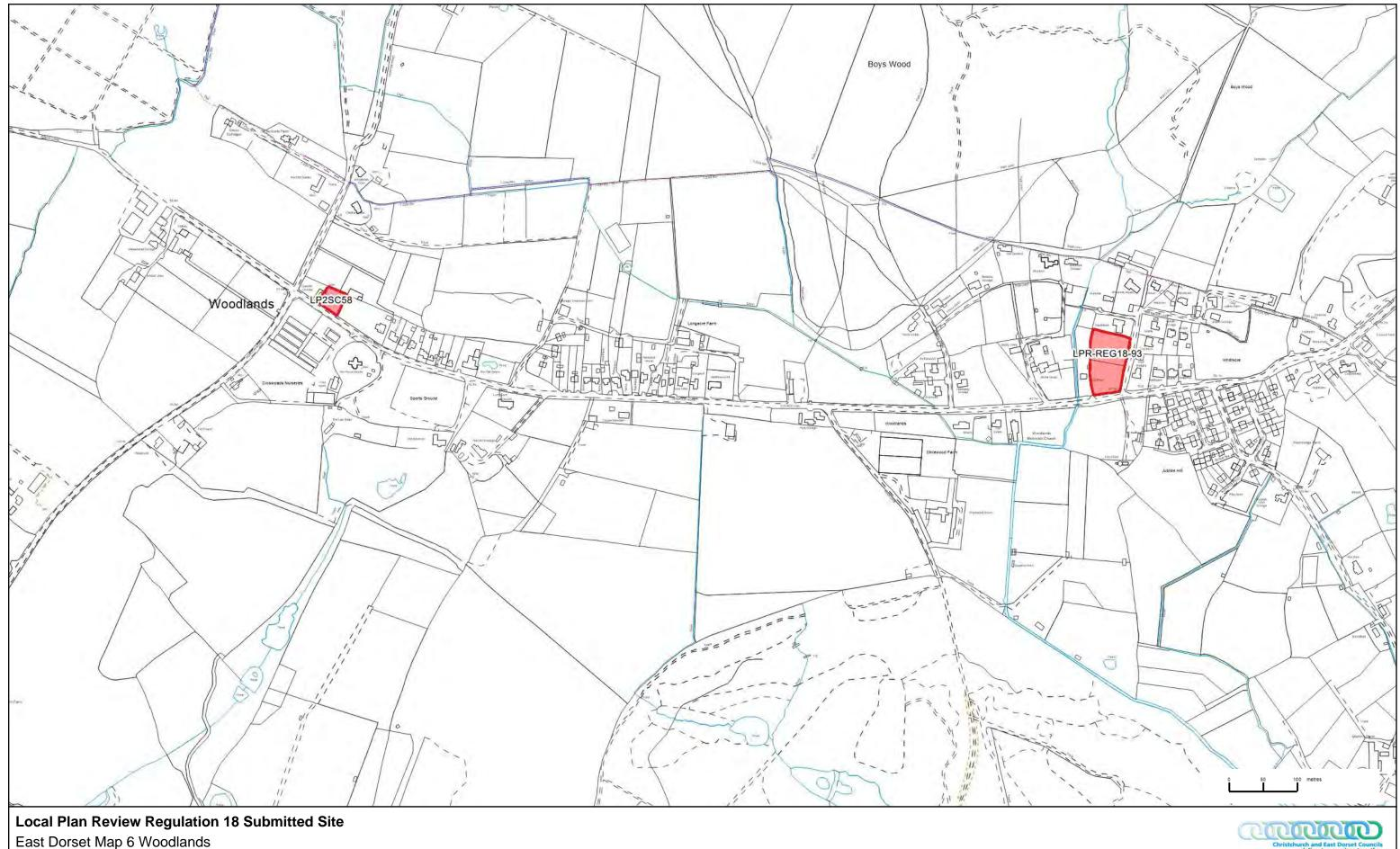


CBC and EDDC Boundary

This map is produced from Ordnance Survey material with the permission of Ordnance Survey on behalf of the Controller of Her Majesty's Stationery Office (-) Crown Copyright. Unauthorised reproduction infringes Crown copyright and may lead to prosecution or civil proceedings.

N



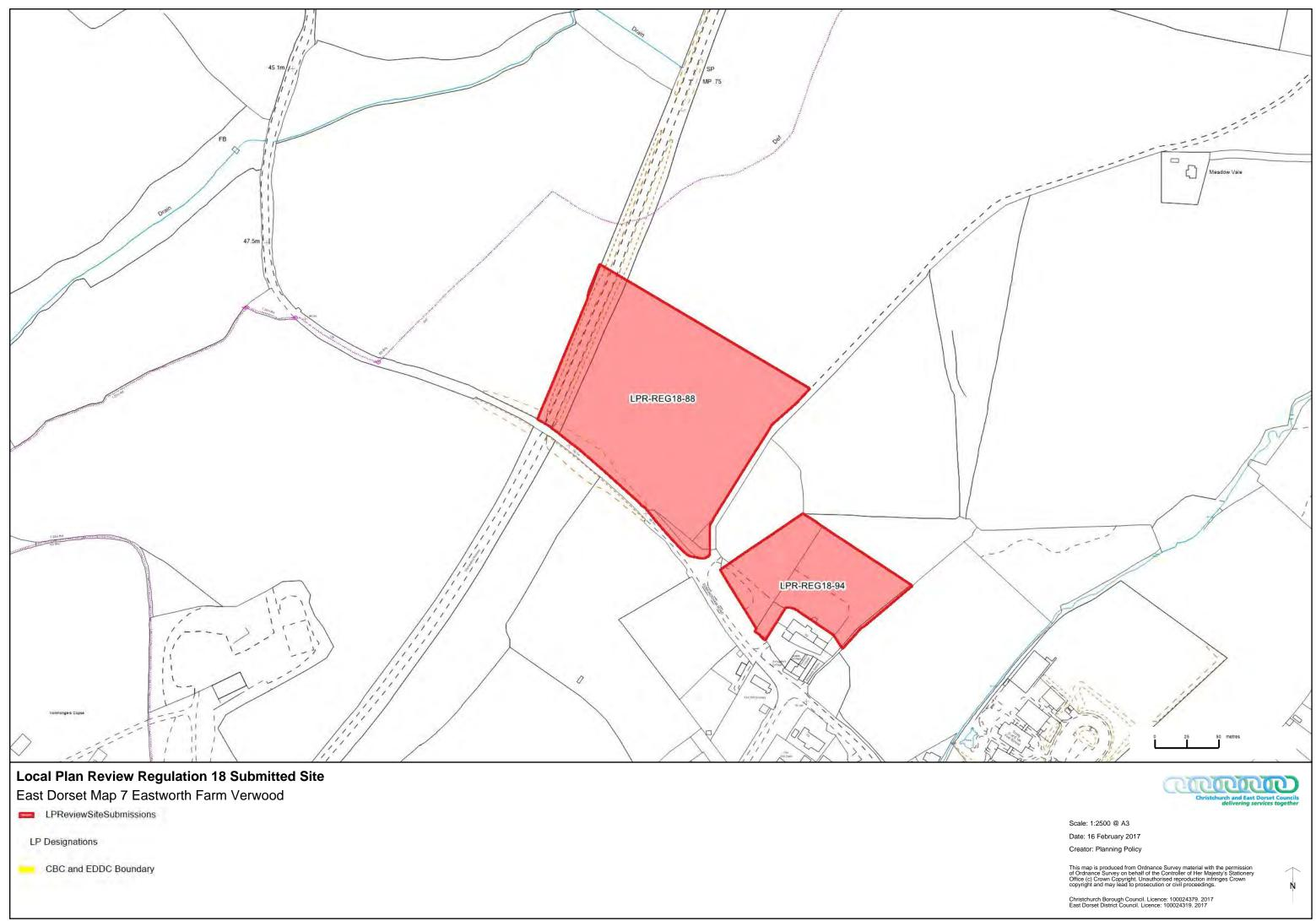


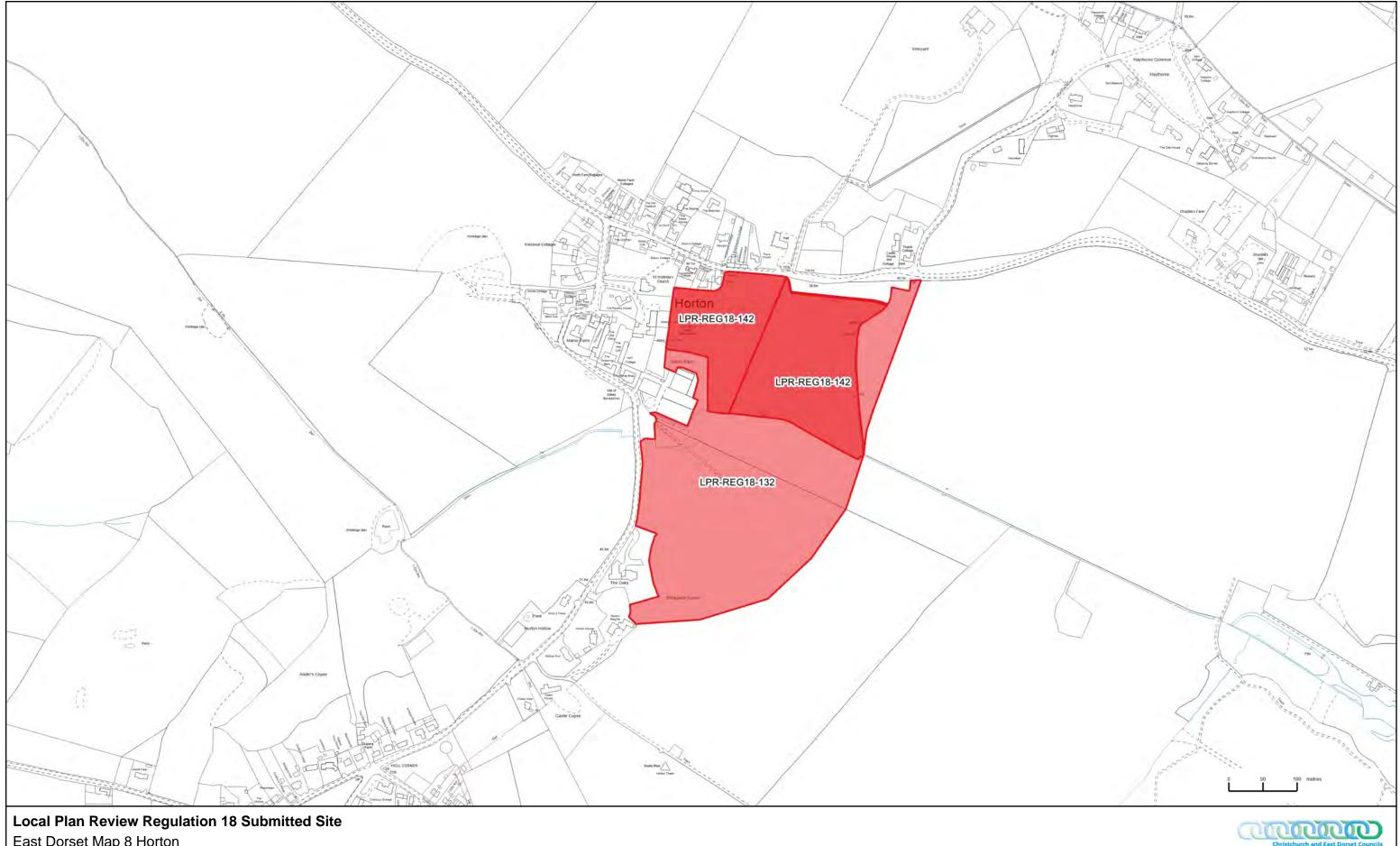
- LPReviewSiteSubmissions
- LP Designations
- CBC and EDDC Boundary

N

Scale: 1:5000 @ A3 Date: 16 February 2017 Creator: Planning Policy

This map is produced from Ordnance Survey material with the permission of Ordnance Survey on behalf of the Controller of Her Majesty's Stationery Office (-) Crown Copyright. Unauthorised reproduction infringes Crown copyright and may lead to prosecution or civil proceedings.



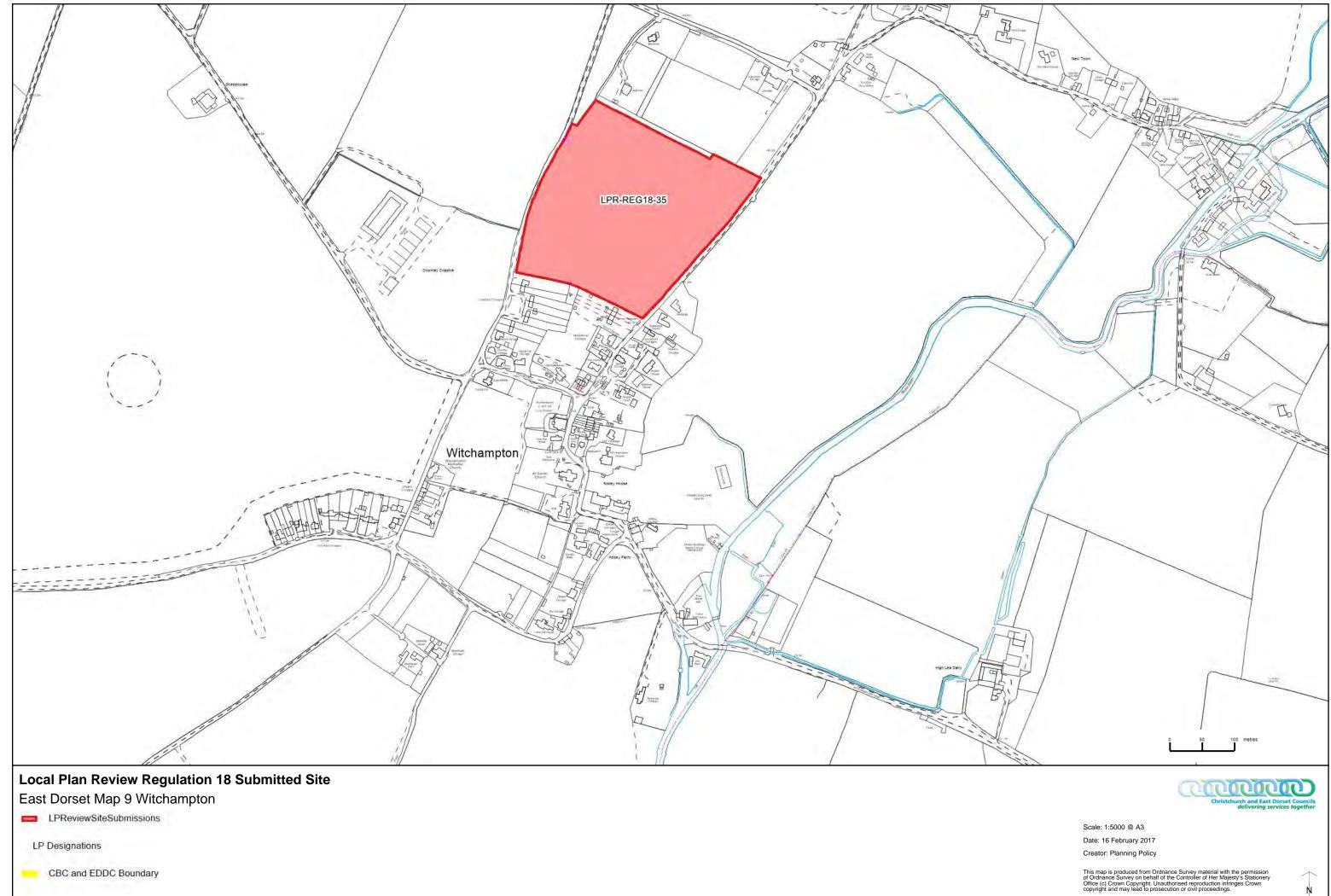


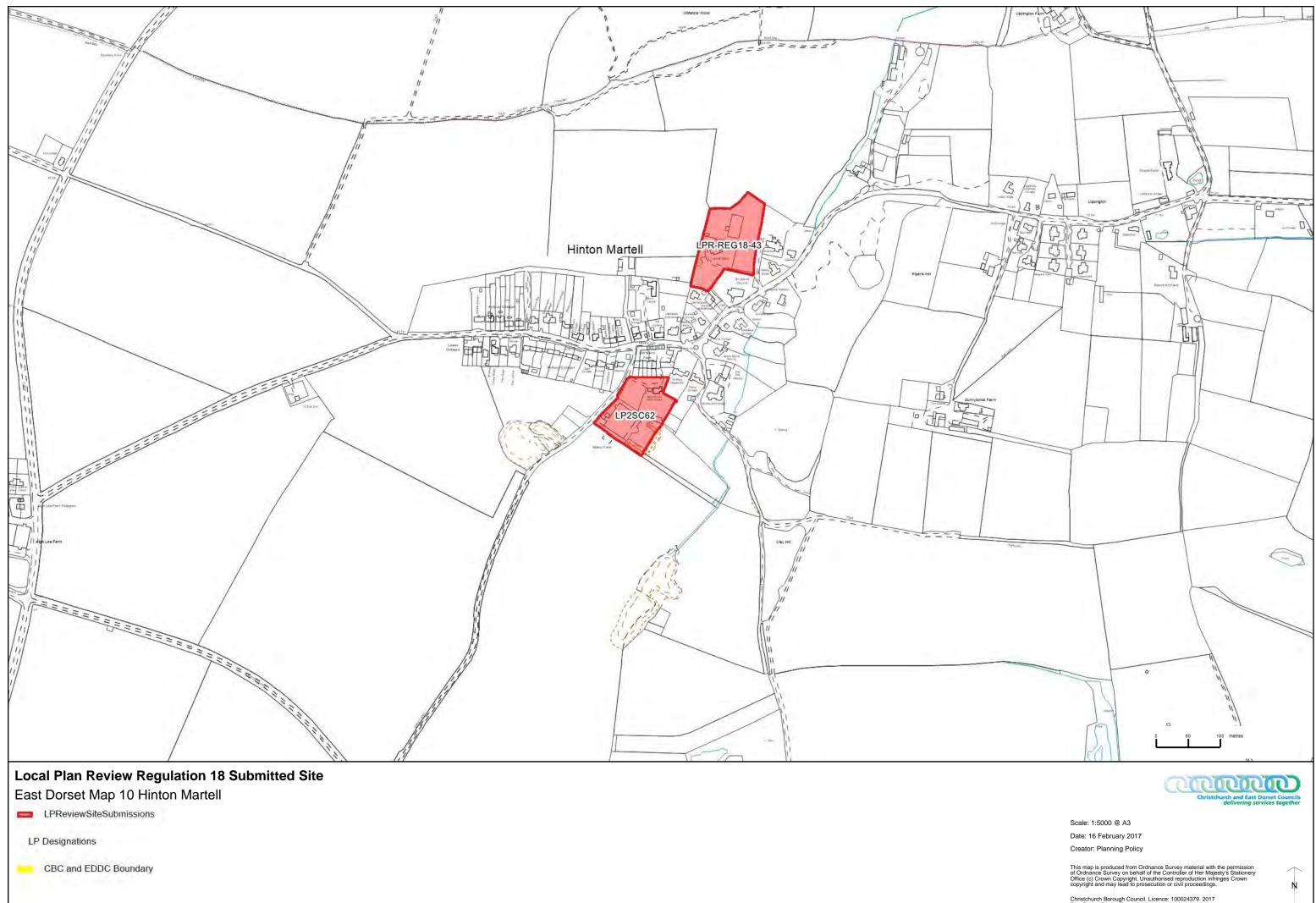
East Dorset Map 8 Horton

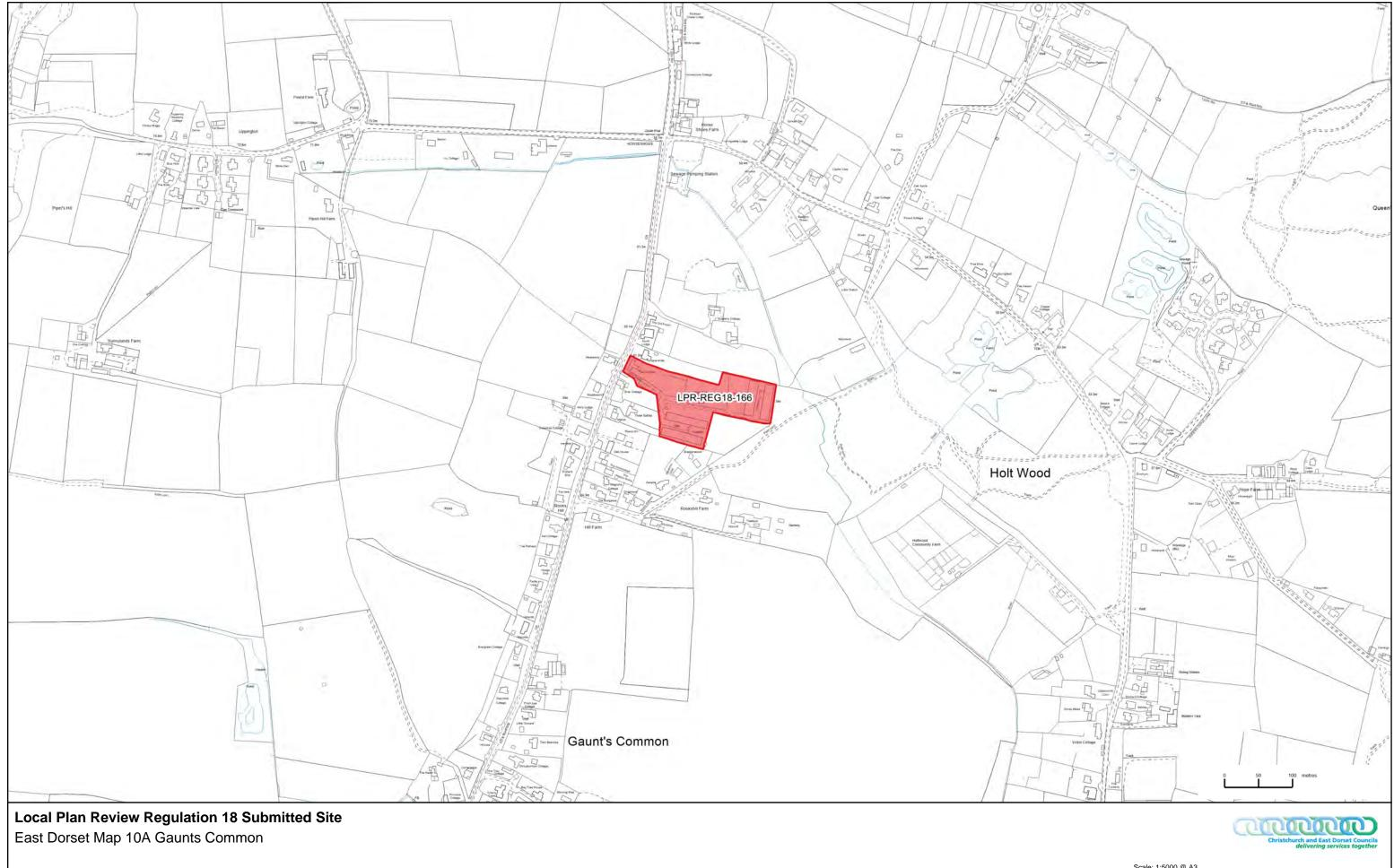
N

Scale: 1:5000 @ A3 Date: 24 October 2017 Creator:

This map is produced from Ordnance Survey material with the pe of Ordnance Survey on behalf of the Controller of Her Majesty's Office (-) Crown Copyright. Unauthorised reproduction infringes of copyright and may lead to prosecution or civil proceedings.



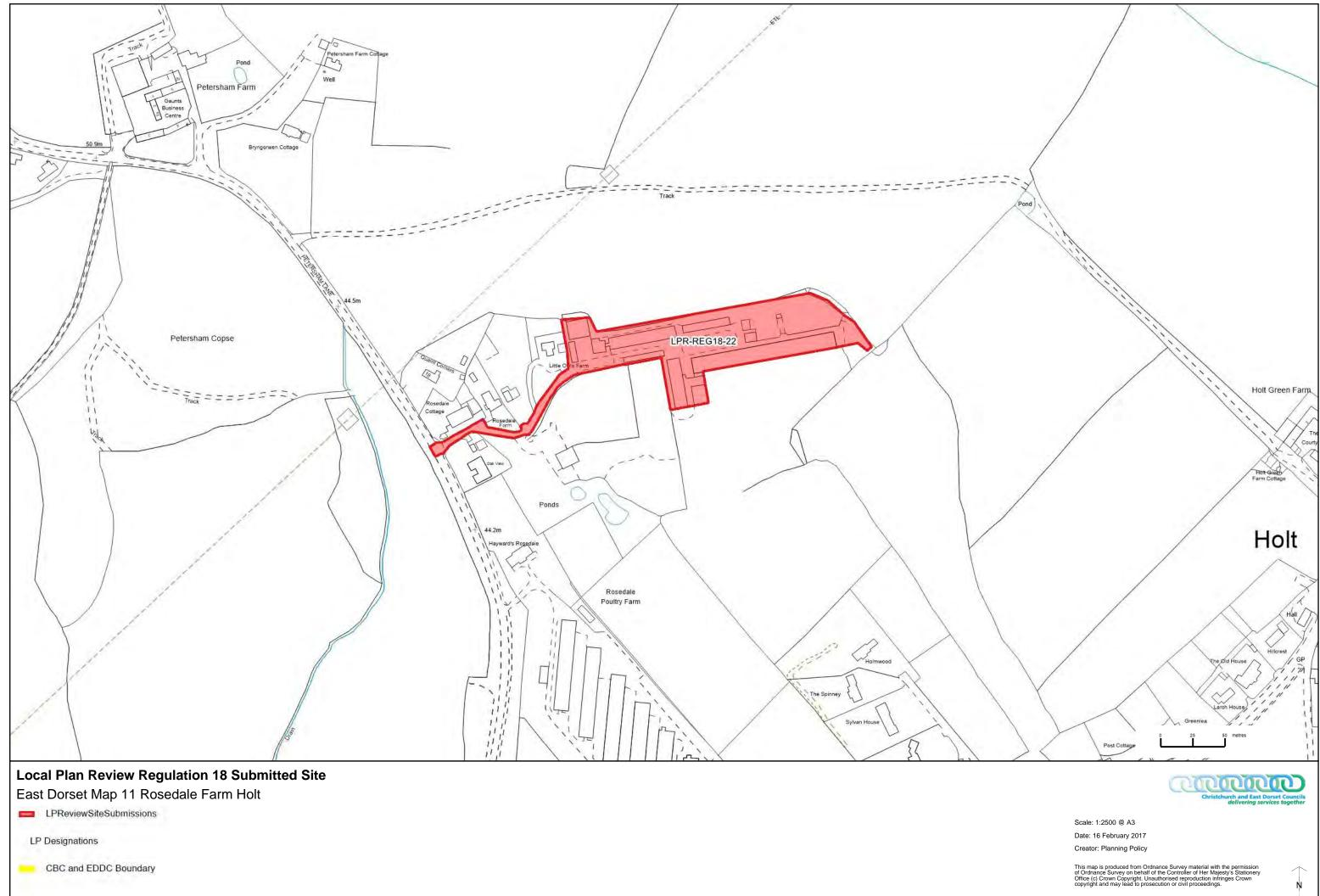


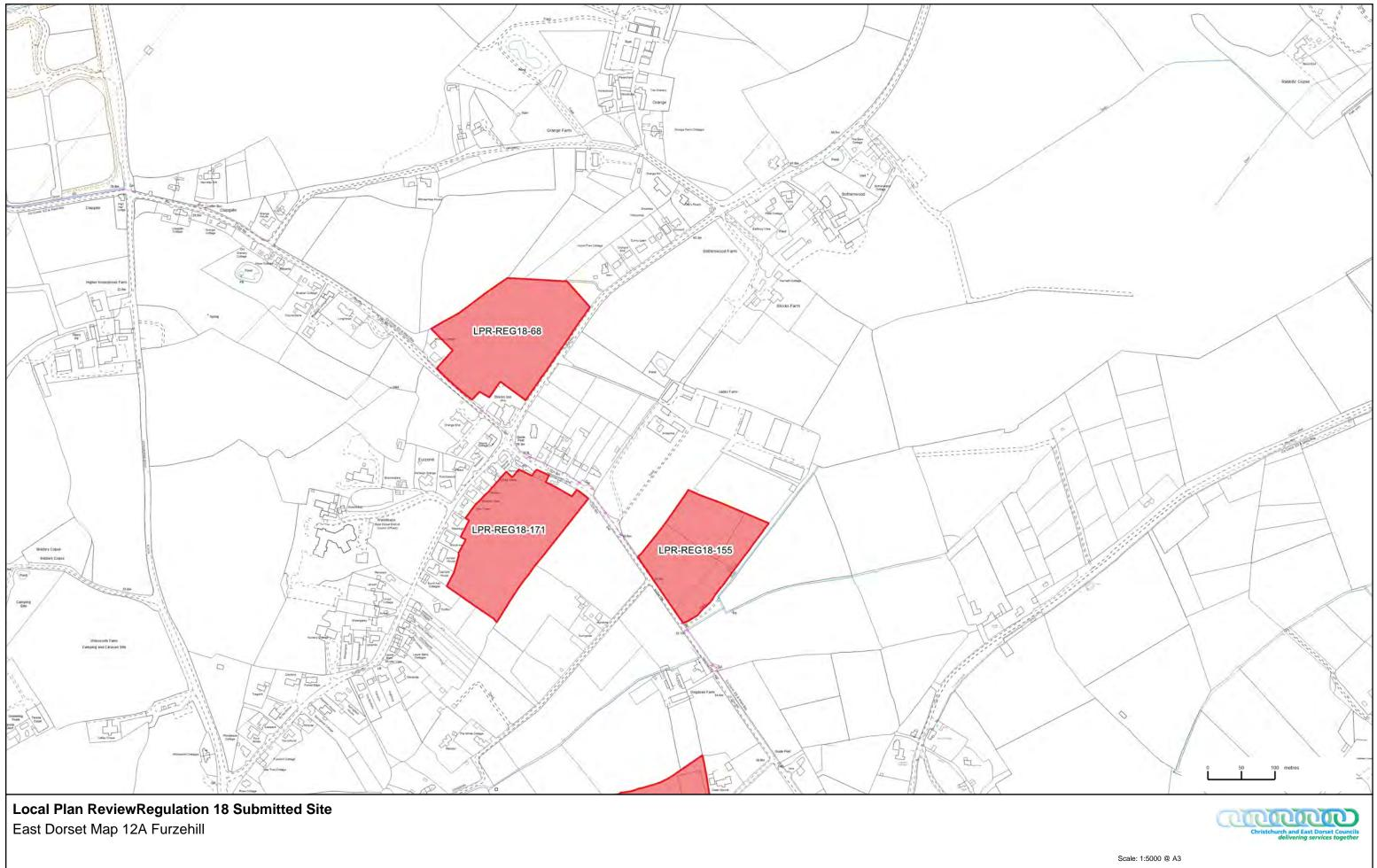


Scale: 1:5000 @ A3 Date: 02 November 2017 Creator:

This map is produced from Ordnance Survey material with the permission of Ordnance Survey on behalf of the Controller of Her Majesty's Stationery Office (c) Crown Copyright. Unauthorised reproduction infringes Crown copyright and may lead to prosecution or civil proceedings.

 $\wedge$ N

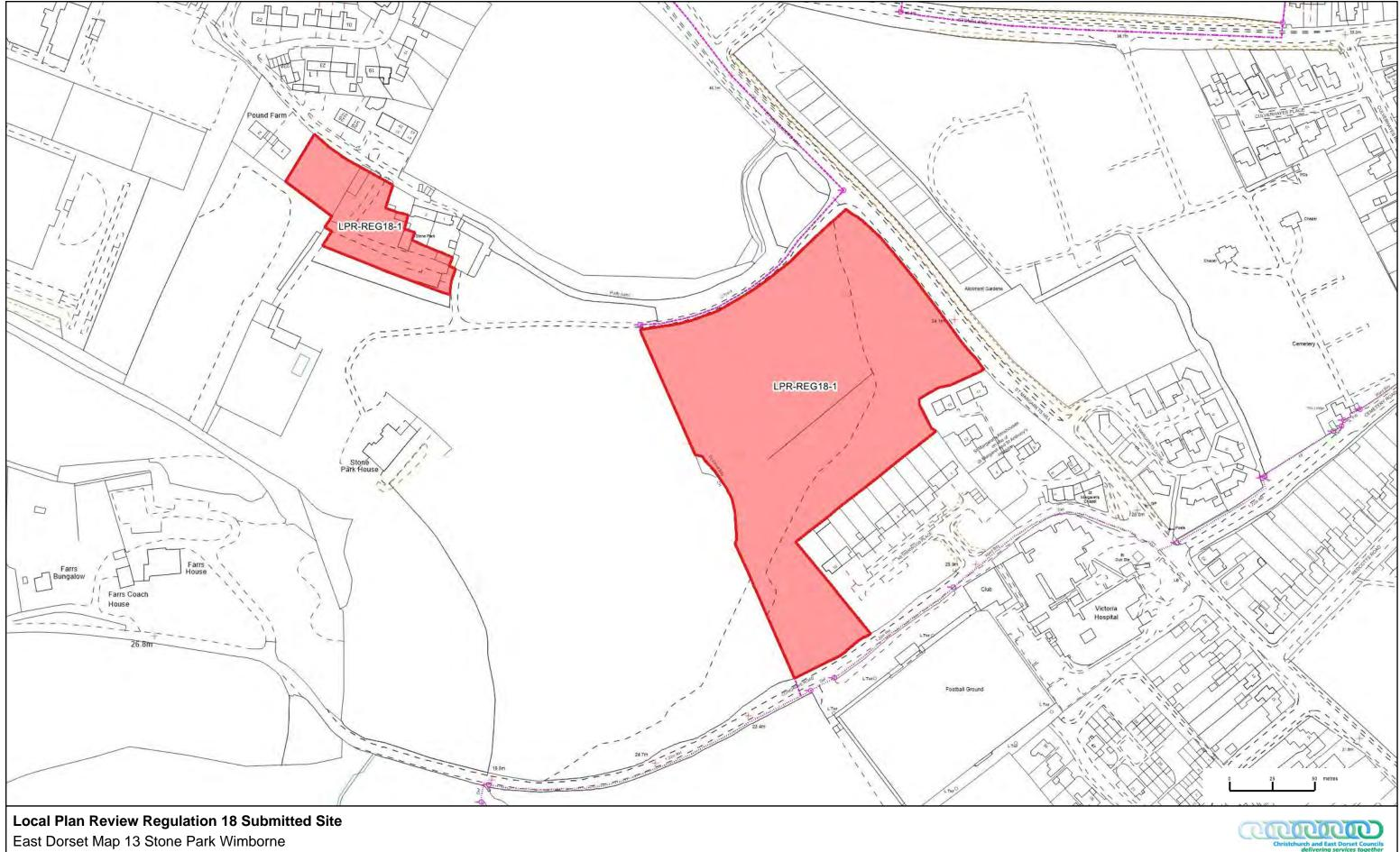




Date: 24 October 2017 Creator:

This map is produced from Ordnance Survey material with the p of Ordnance Survey on behalf of the Controller of Her Majesty's Office (c) Crown Copyright. Unauthorised reproduction infringes copyright and may lead to prosecution or civil proceedings.

N



LPReviewSiteSubmissions

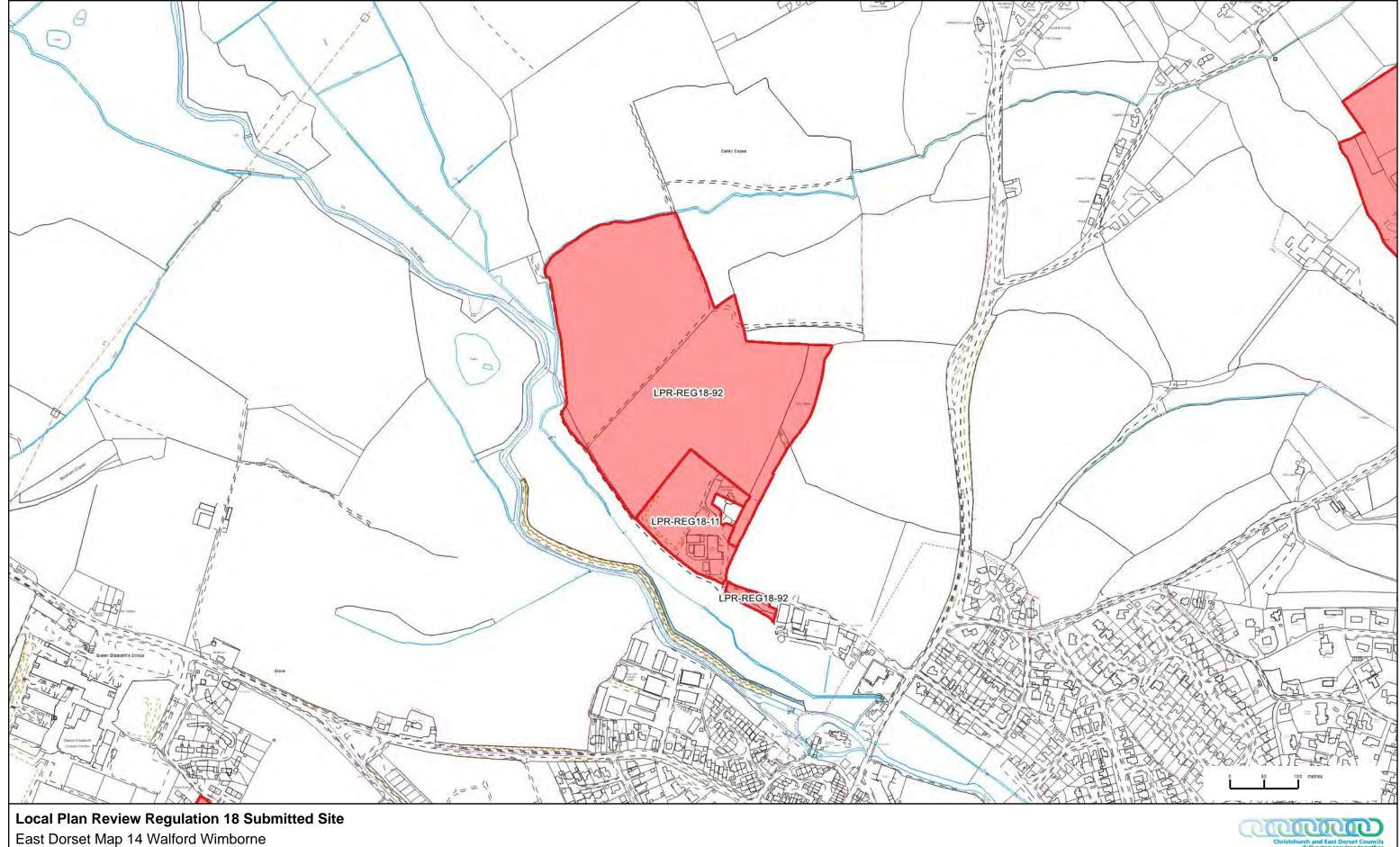
LP Designations

CBC and EDDC Boundary

Scale: 1:2000 @ A3 Date: 16 February 2017 Creator: Planning Policy

This map is produced from Ordnance Survey material with the permi of Ordnance Survey on behalf of the Controller of Her Majesty's Stat Office (c) Crown Copyright. Unauthorised reproduction infringes Crow copyright and may lead to prosecution or civil proceedings.

 $\land$ N



East Dorset Map 14 Walford Wimborne

LPReviewSiteSubmissions

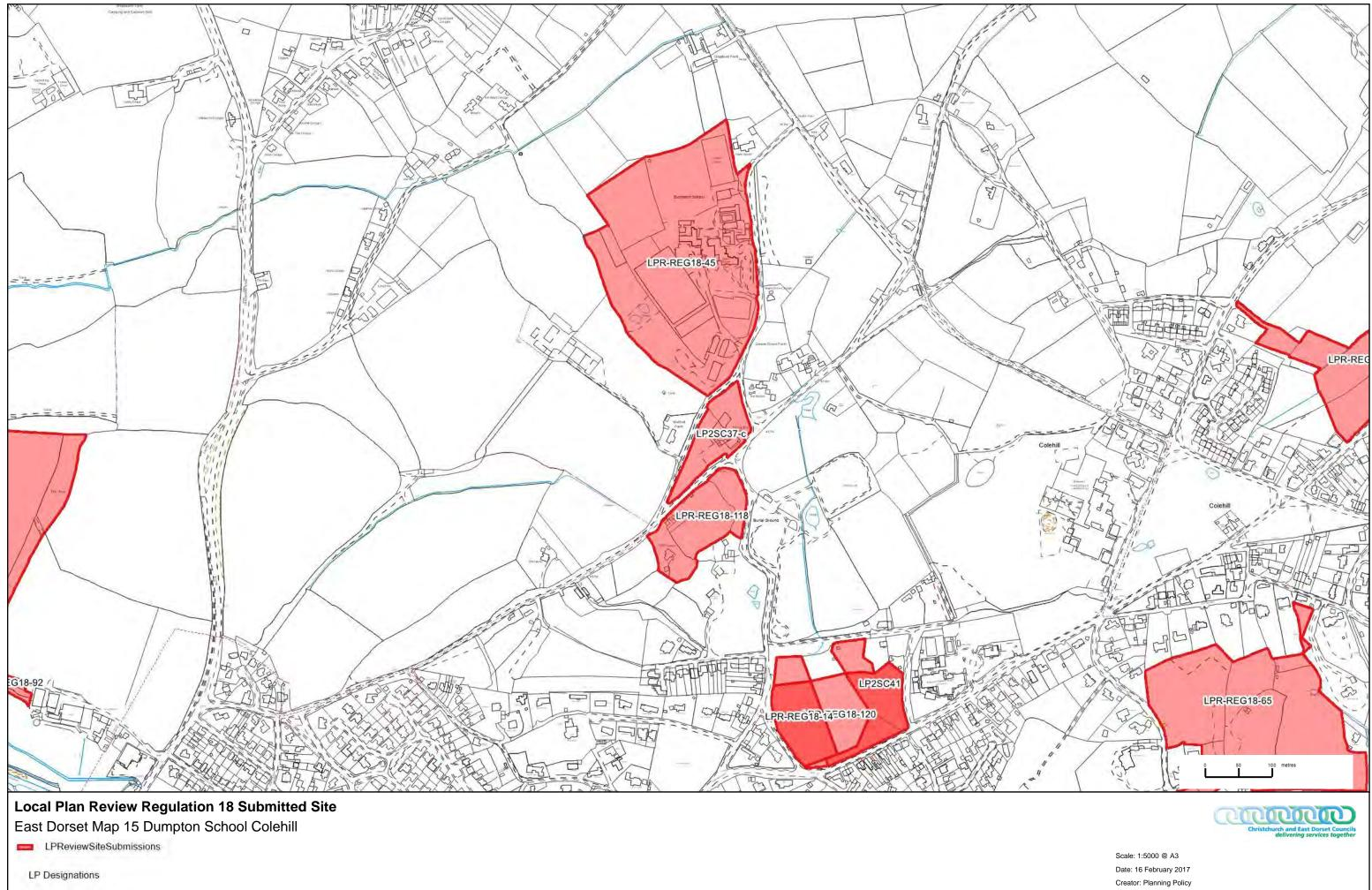
LP Designations

CBC and EDDC Boundary

 $\land$ N

Scale: 1:5000 @ A3 Date: 16 February 2017 Creator: Planning Policy

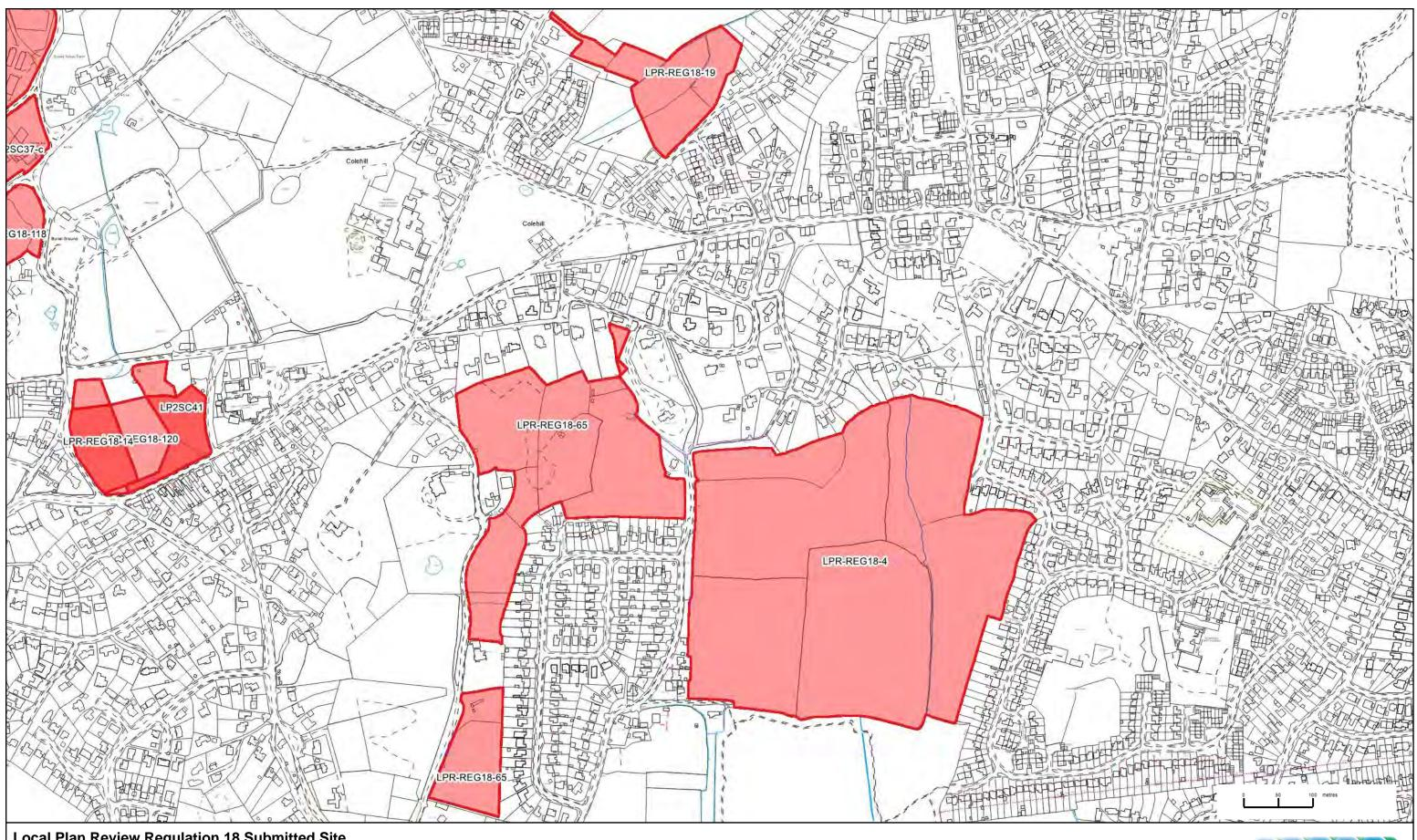
This map is produced from Ordnance Survey material with the perm of Ordnance Survey on behalf of the Controller of Her Majesty's Stat Office (c) Crown Copyright. Unauthorised reproduction infringes Cro copyright and may lead to prosecution or civil proceedings.



CBC and EDDC Boundary

This map is produced from Ordnance Survey material with the permission of Ordnance Survey on behalf of the Controller of Her Majesty's Stationery Office (c) Crown Copyright. Unauthorised reproduction infringes Crown copyright and may lead to prosecution or civil proceedings.

Ń



## Local Plan Review Regulation 18 Submitted Site

### East Dorset Map 16 Colehill

LPReviewSiteSubmissions

LP Designations

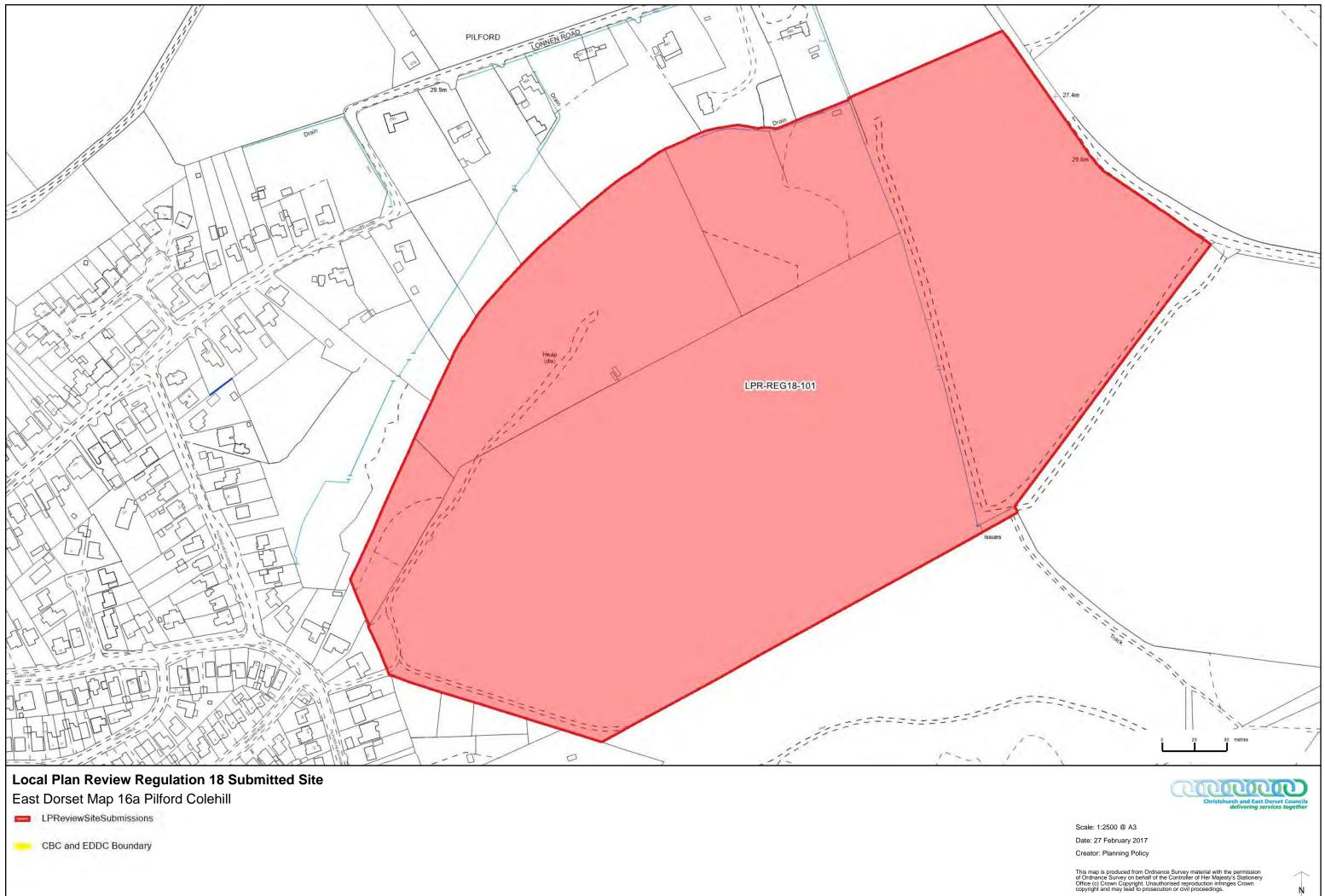
CBC and EDDC Boundary

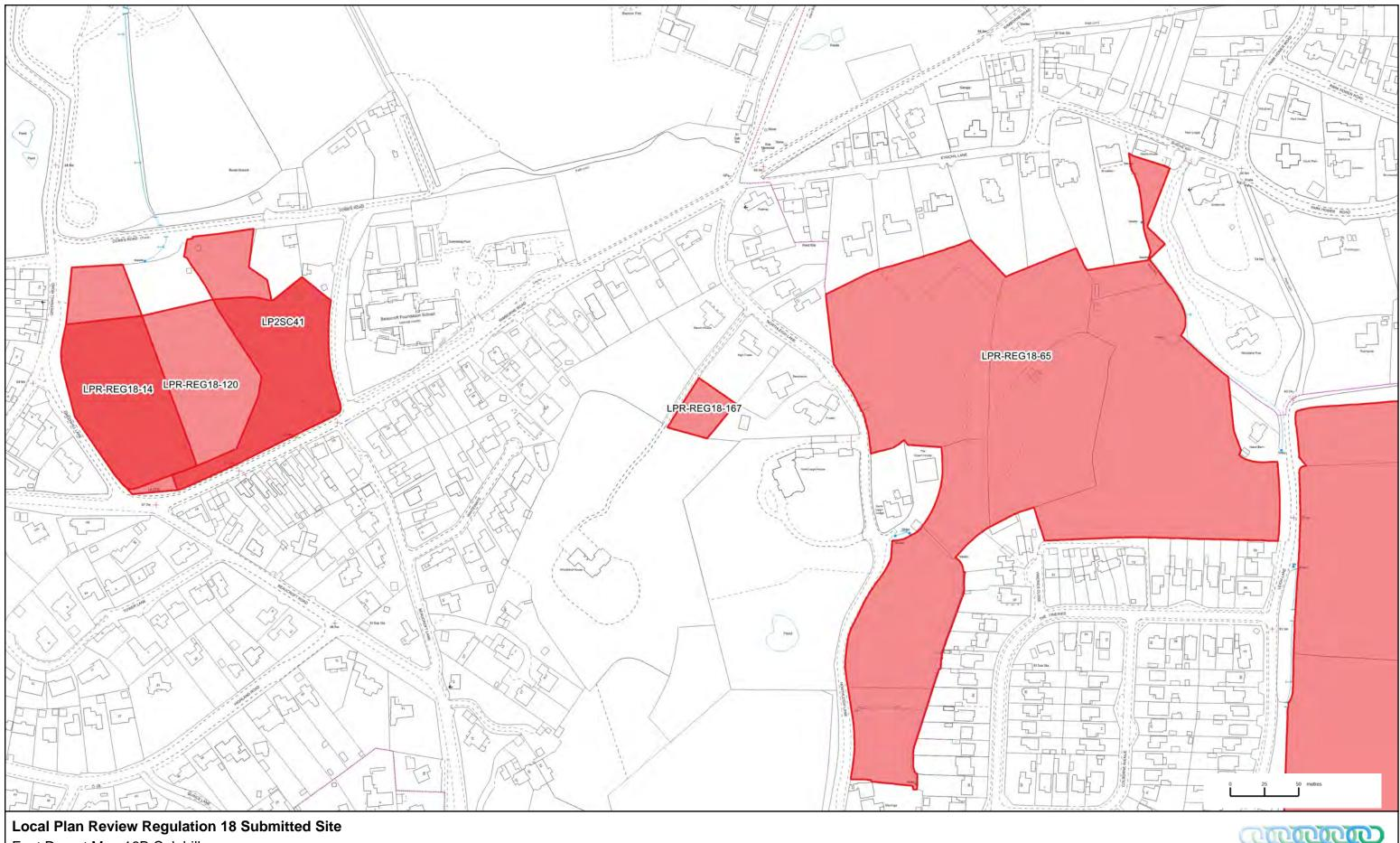
000000 ch and East Dor

N

Scale: 1:5000 @ A3 Date: 16 February 2017 Creator: Planning Policy

This map is produced from Ordnance Survey material with the p of Ordnance Survey on behalf of the Controller of Her Majesty's Office (c) Crown Copyright. Unauthorised reproduction infringes copyright and may lead to prosecution or civil proceedings.





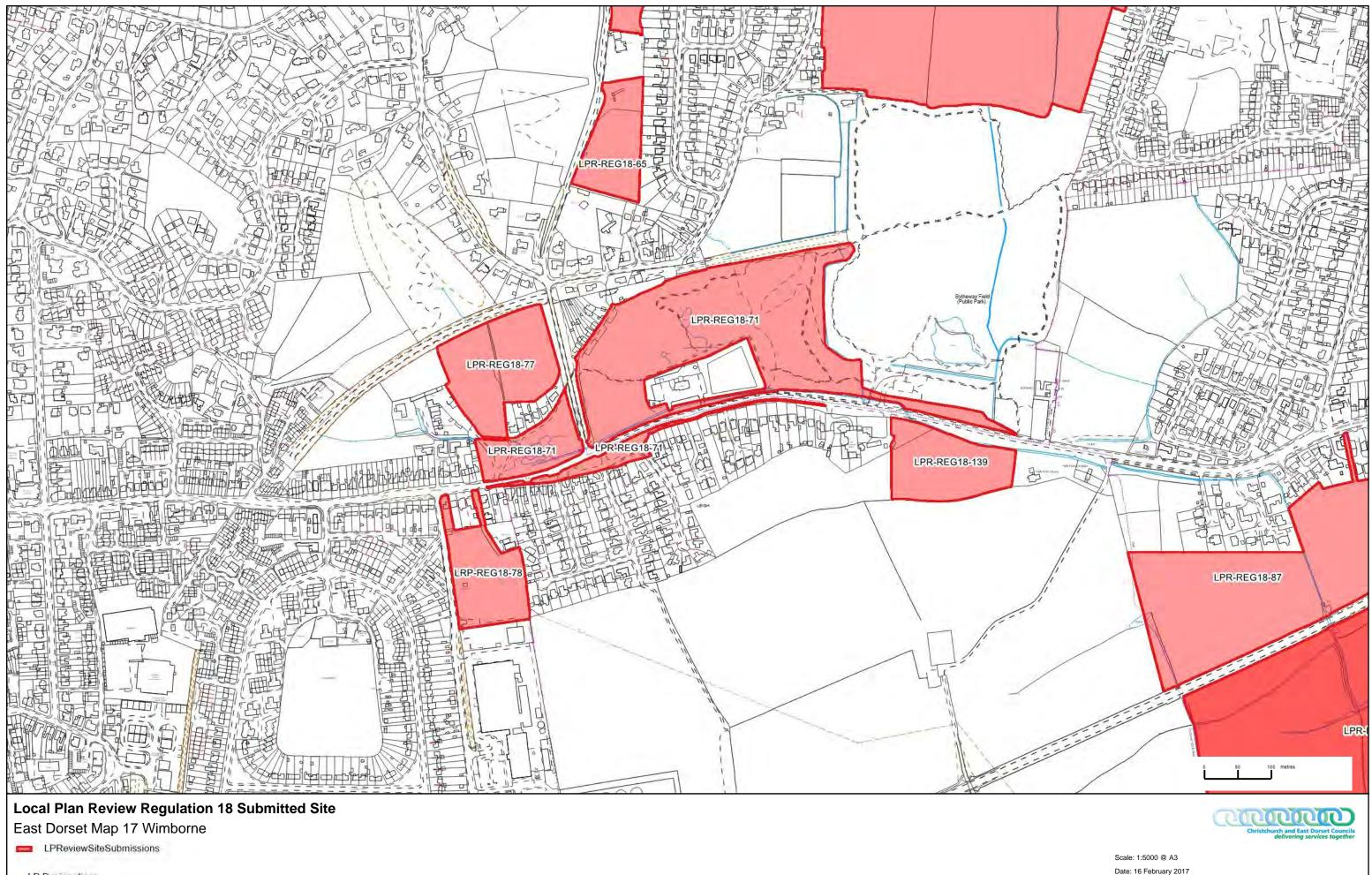
East Dorset Map 16B Colehill

ch and East Do

N

Scale: 1:2500 @ A3 Date: 02 November 2017 Creator:

This map is produced from Ordnance Survey material with the p of Ordnance Survey on behalf of the Controller of Her Majesty's Office (c) Crown Copyright. Unauthorised reproduction infringes copyright and may lead to prosecution or civil proceedings.



LP Designations

CBC and EDDC Boundary

Date: 16 February 2017 Creator: Planning Policy

This map is produced from Ordnance Survey material with the p of Ordnance Survey on behalf of the Controller of Her Majesty's Office (c) Crown Copyright. Unauthorised reproduction infringes copyright and may lead to prosecution or civil proceedings.

Ń

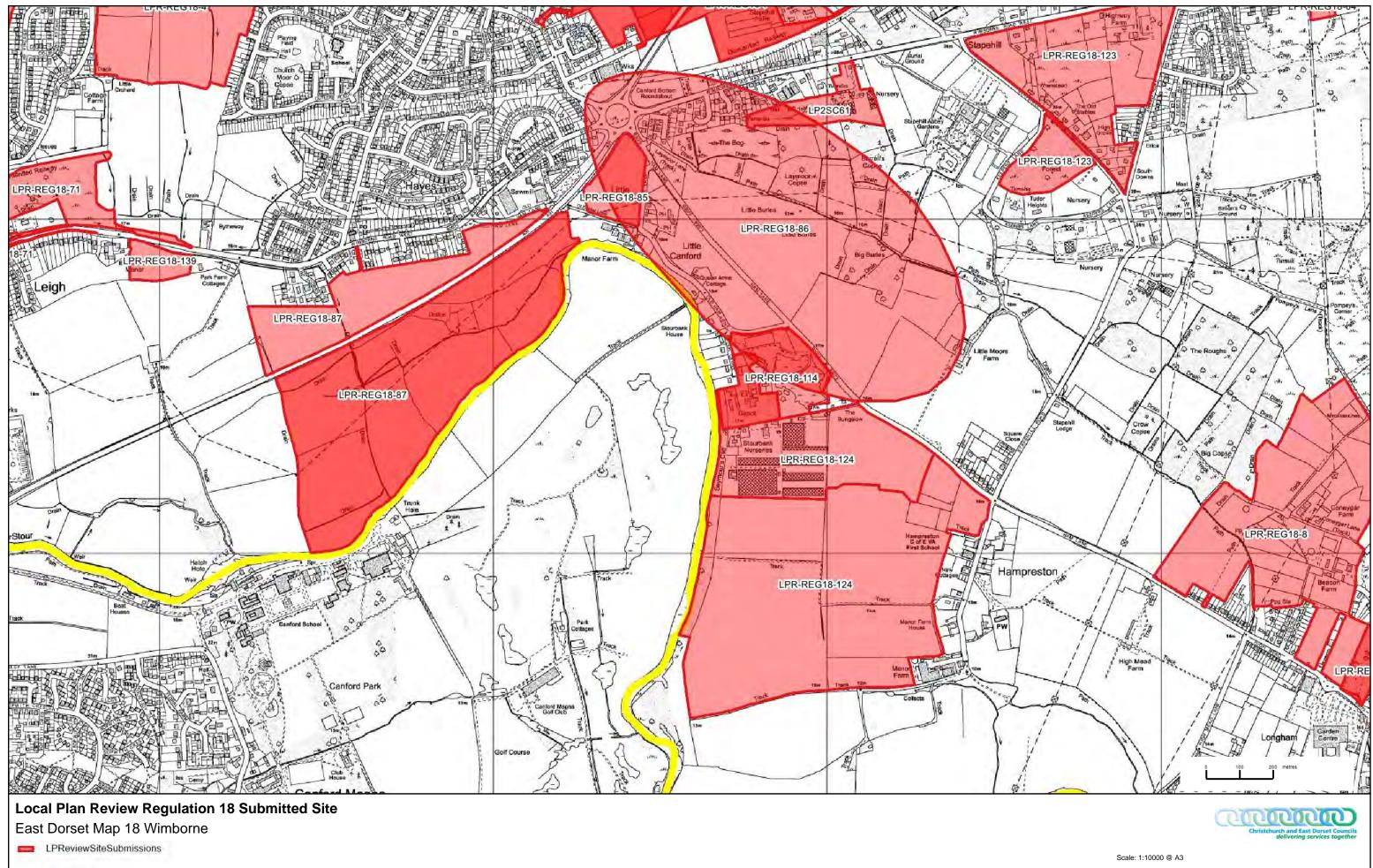


Creator:

This map is produced from Ordnance Survey material with the of Ordnance Survey on behalf of the Controller of Her Majesty' Office (c) Crown Copyright. Unauthor copyright and may lead to prosecution

 $\wedge$ 

N



- LP Designations
- CBC and EDDC Boundary

Date: 16 February 2017 Creator: Planning Policy

This map is produced from Ordnance Survey material with the pe of Ordnance Survey on behalf of the Controller of Her Majesty's S Office (c) Crown Copyright. Unauthorised reproduction infringes ( copyright and may lead to prosecution or civil proceedings.

N

