

Christchurch and East Dorset Local Plan Review

Regulation 18 (1)
Responses to the Consultation on the Scope of Local Plan

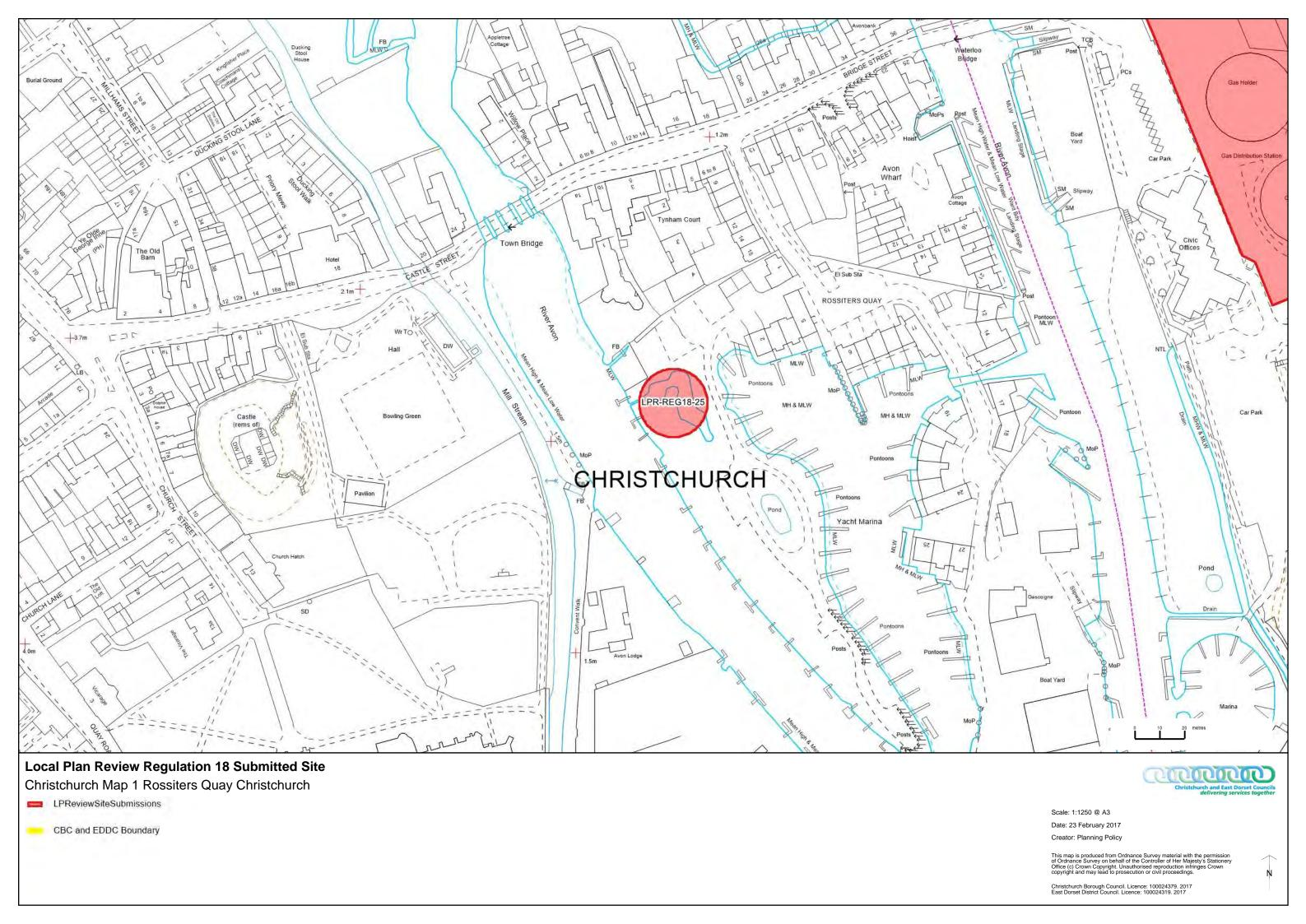
Summary mapping by Response 'Comment ID' Number

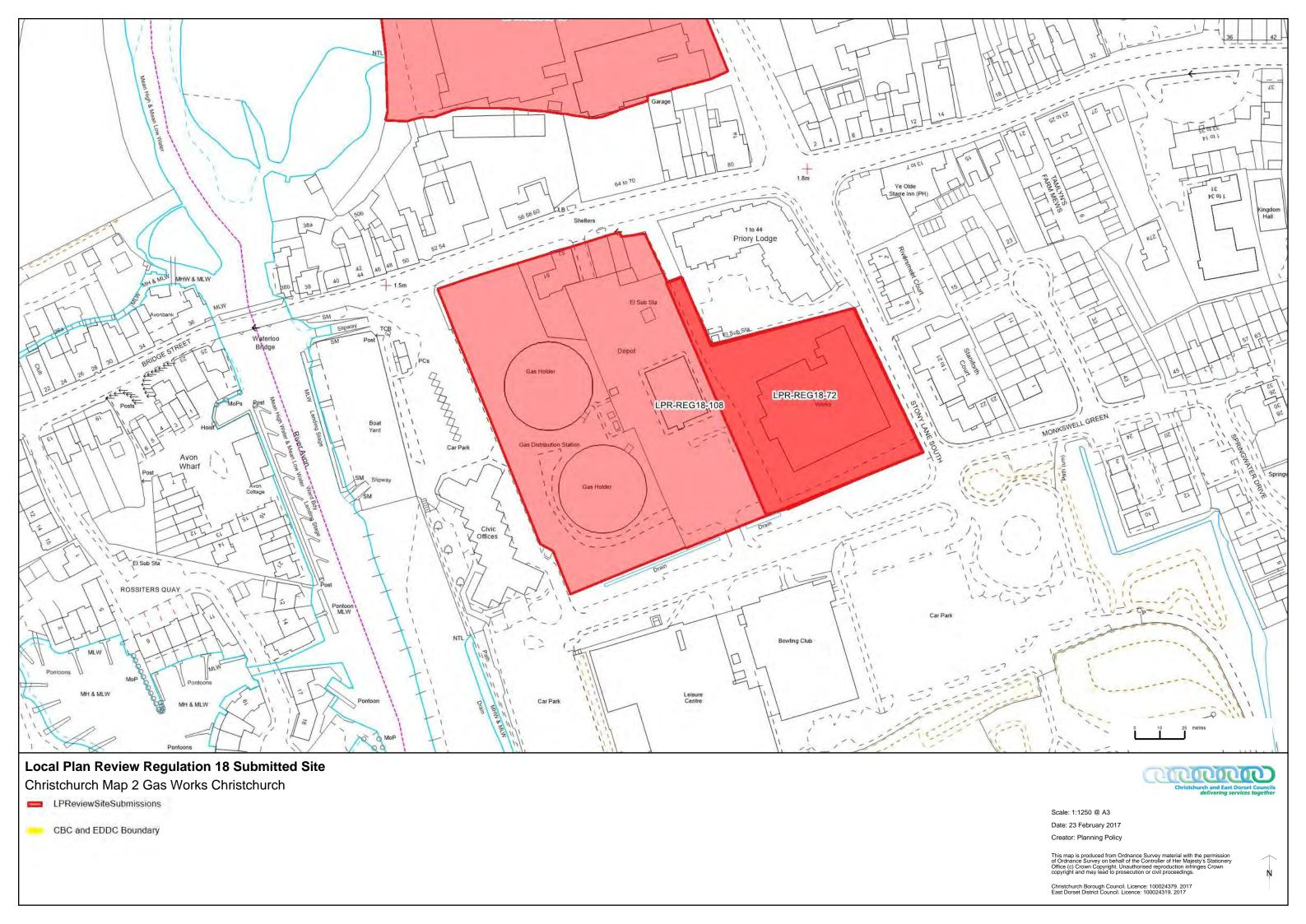
Christchurch Sites



Prepared by Christchurch Borough Council and East Dorset District Council

February 2017







Christchurch Map 3A Purewell



Scale: 1:2500 @ A3

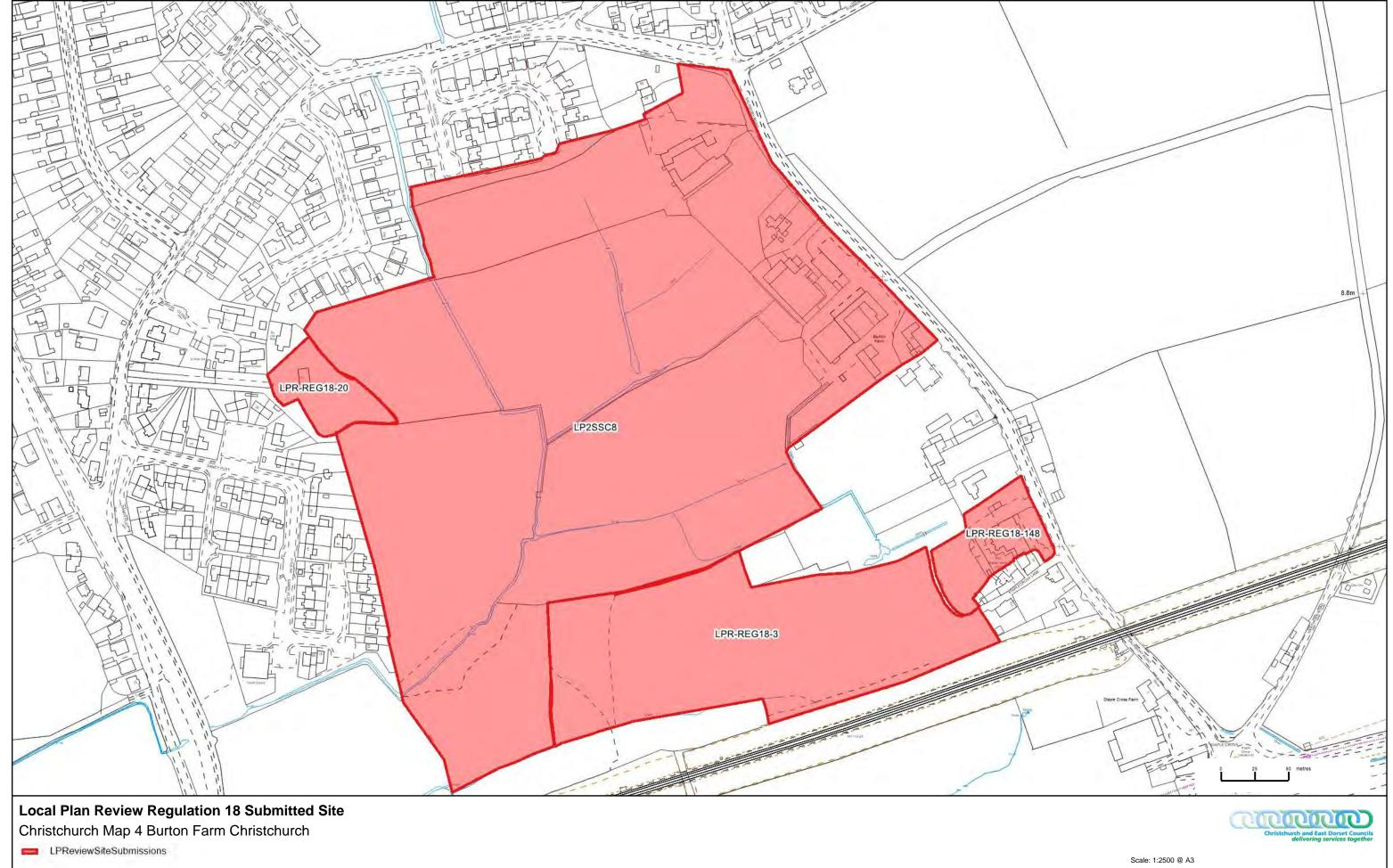
Date: 01 November 2017

Creator:

This map is produced from Ordnance Survey material with the permissio of Ordnance Survey on behalf of the Controller of Her Majesty's Statione Office (c) Crown Copyright. Unauthorised reproduction infringes Crown copyright and may lead to prosecution or civil proceedings.

Christchurch Borough Council, Licence: 100024379, 2017





CBC and EDDC Boundary

Scale: 1:2500 @ A3

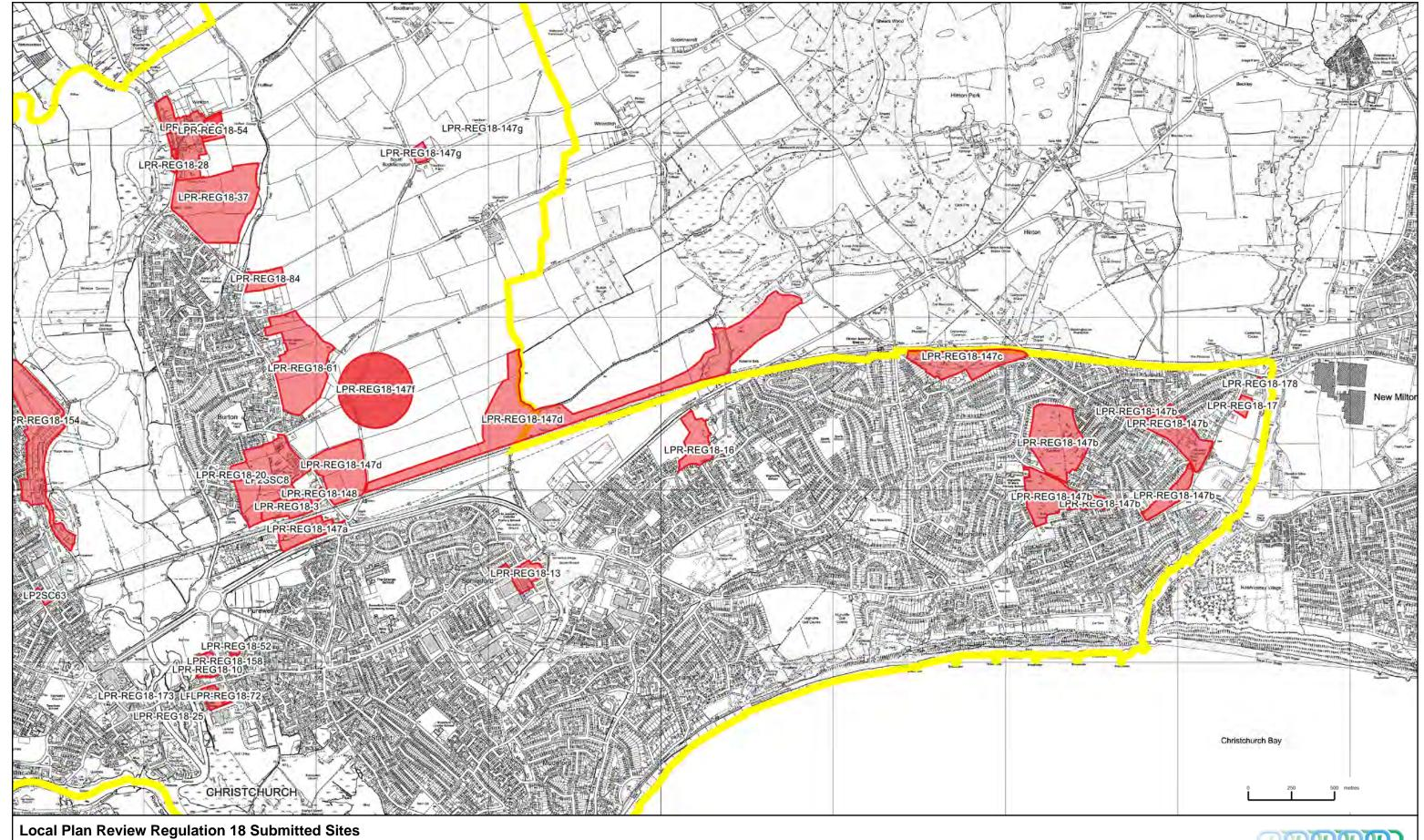
Date: 23 February 2017

Creator: Planning Policy

This map is produced from Ordnance Survey material with the permissio of Ordnance Survey on behalf of the Controller of Her Majesty's Statione Office (c) Crown Copyright. Unauthorised reproduction infringes Crown copyright and may lead to prosecution or civil proceedings.

Christchurch Borough Council, Licence: 100024379, 2017





Christchurch Map 4A SANG Habitat Management Sites



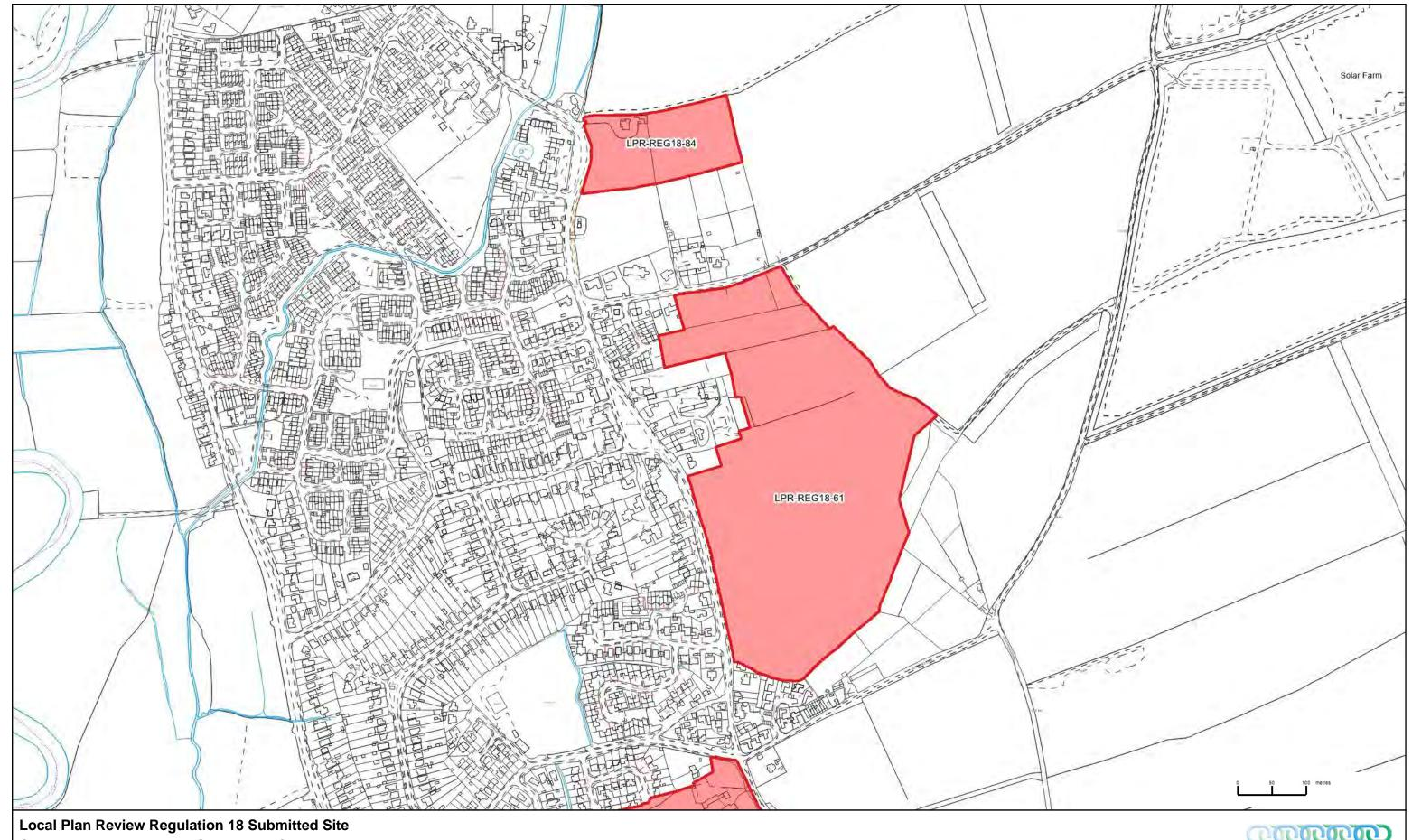
Scale: 1:20000 @ A3

Date: 24 October 2017

Creator:

This map is produced from Ordnance Survey material with the permission of Ordnance Survey on behalf of the Controller of Her Majesty's Stationer Office (c) Crown Copyright. Unauthorised reproduction infringes Crown copyright and may lead to prosecution or civil proceedings.

Christchurch Borough Council, Licence: 100024379, 20



Christchurch Map 5 Burton Green Farm Christchurch

LPReviewSiteSubmissions

CBC and EDDC Boundary

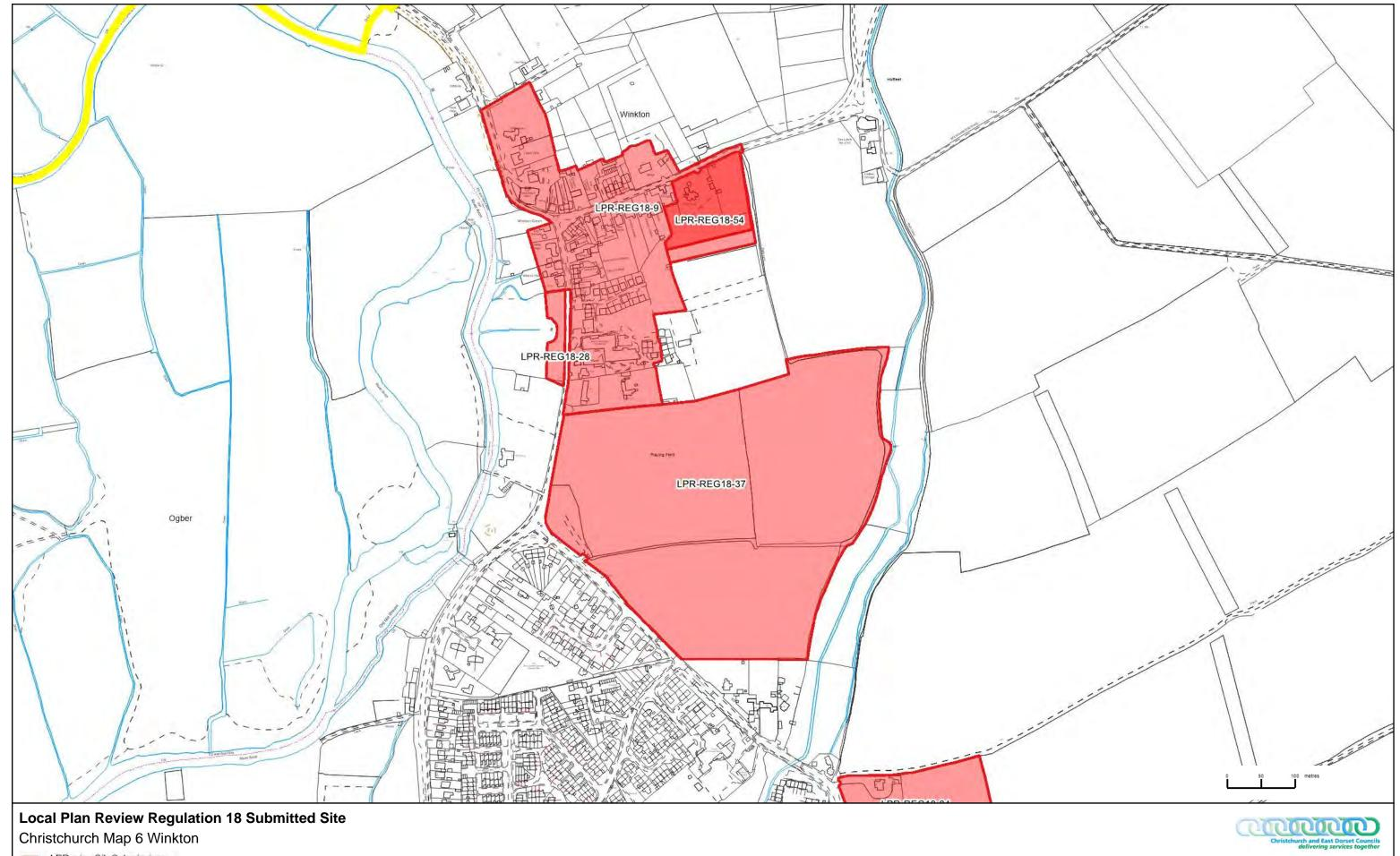


Scale: 1:5000 @ A3

Date: 23 February 2017

Creator: Planning Policy





CBC and EDDC Boundary

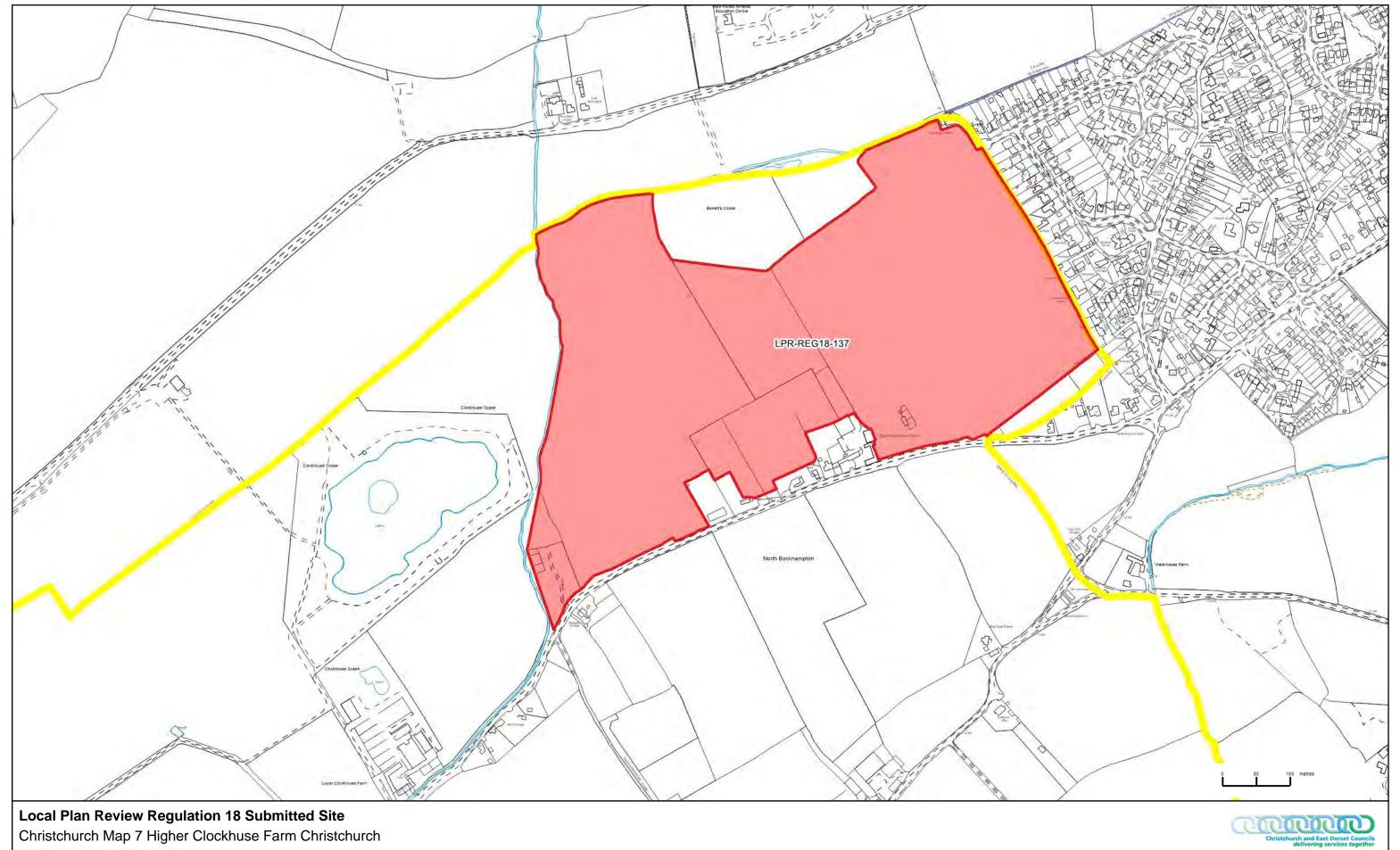
Scale: 1:5000 @ A3
Date: 23 February 2017

Creator: Planning Policy

This map is produced from Ordnance Survey material with the permission of Ordnance Survey on behalf of the Controller of Her Majesty's Stationery Office (c) Crown Copyright. Unauthorised reproduction infringes Crown copyright and may lead to prosecution or civil proceedings.

hristchurch Borough Council, Licence: 100024379, 201





CBC and EDDC Boundary

Scale: 1:5000 @ A3

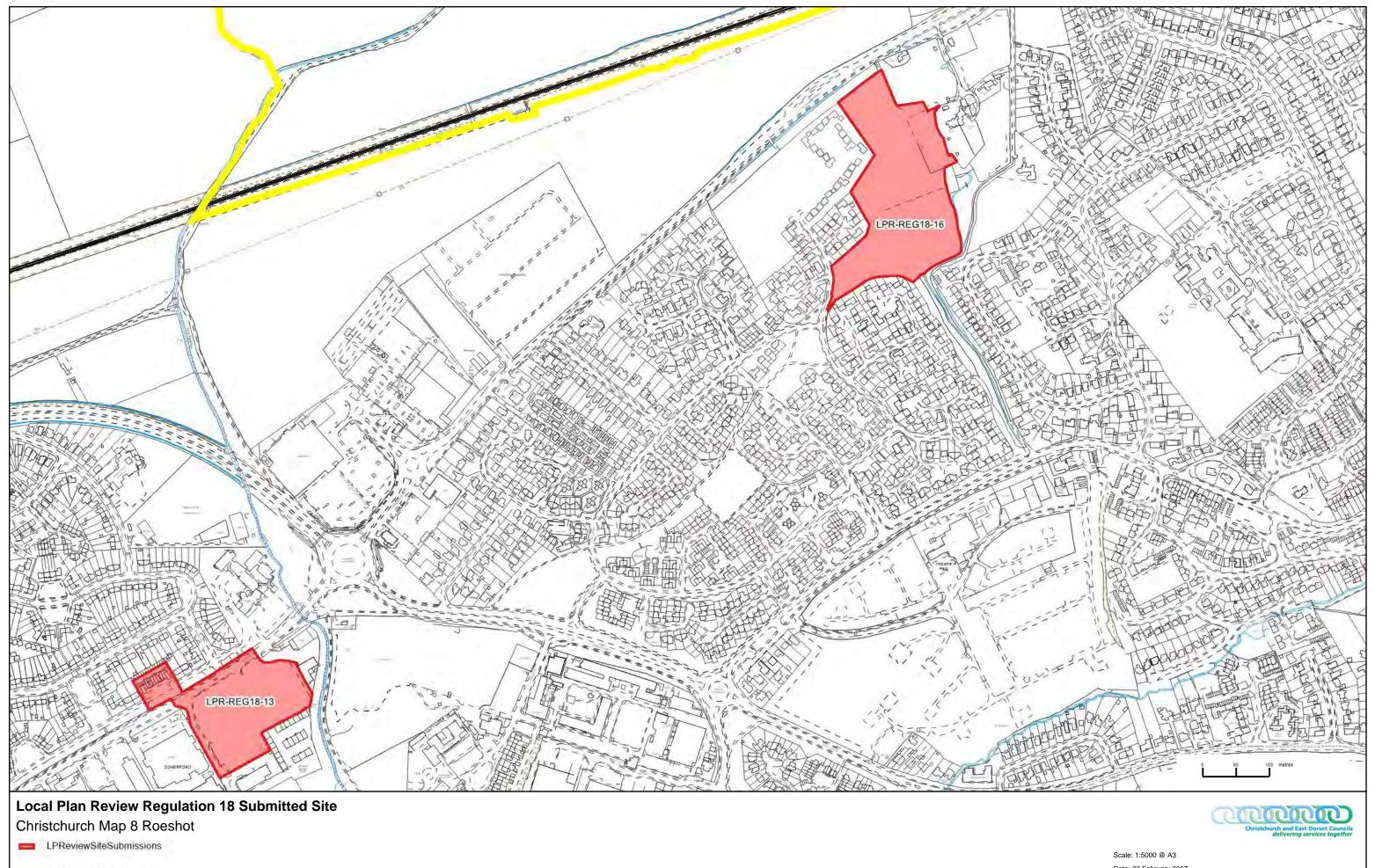
Date: 23 February 2017

Creator: Planning Policy

This map is produced from Ordnance Survey material with the permission of Ordnance Survey on behalf of the Controller of Her Majesty's Stationery Office (c) Crown Copyright. Unauthorised reproduction infringes Crown convirible and may lead to prosecution or civil propeedings.

Christchurch Borough Council. Licence: 100024379, 2017





CBC and EDDC Boundary

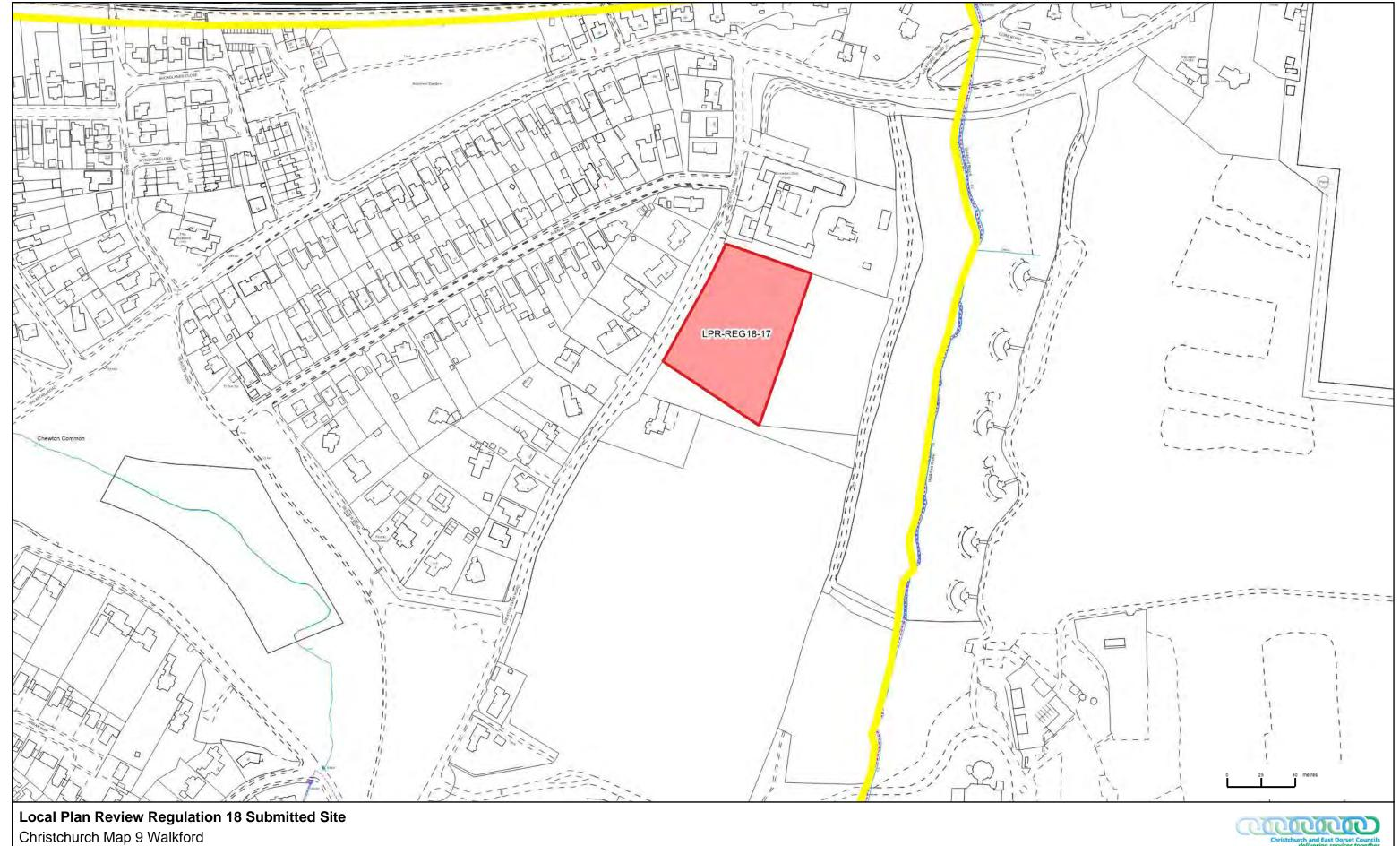
Date: 23 February 2017

Creator: Planning Policy

This map is produced from Ordnance Survey material with the permission of Ordnance Survey on behalf of the Controller of Her Majesty's Stationery Office (c) Crown Copyright. Unauthorised reproduction infringes Crown or the Control of the presentation of the proceedings.

hristchurch Borough Council, Licence: 100024379, 201





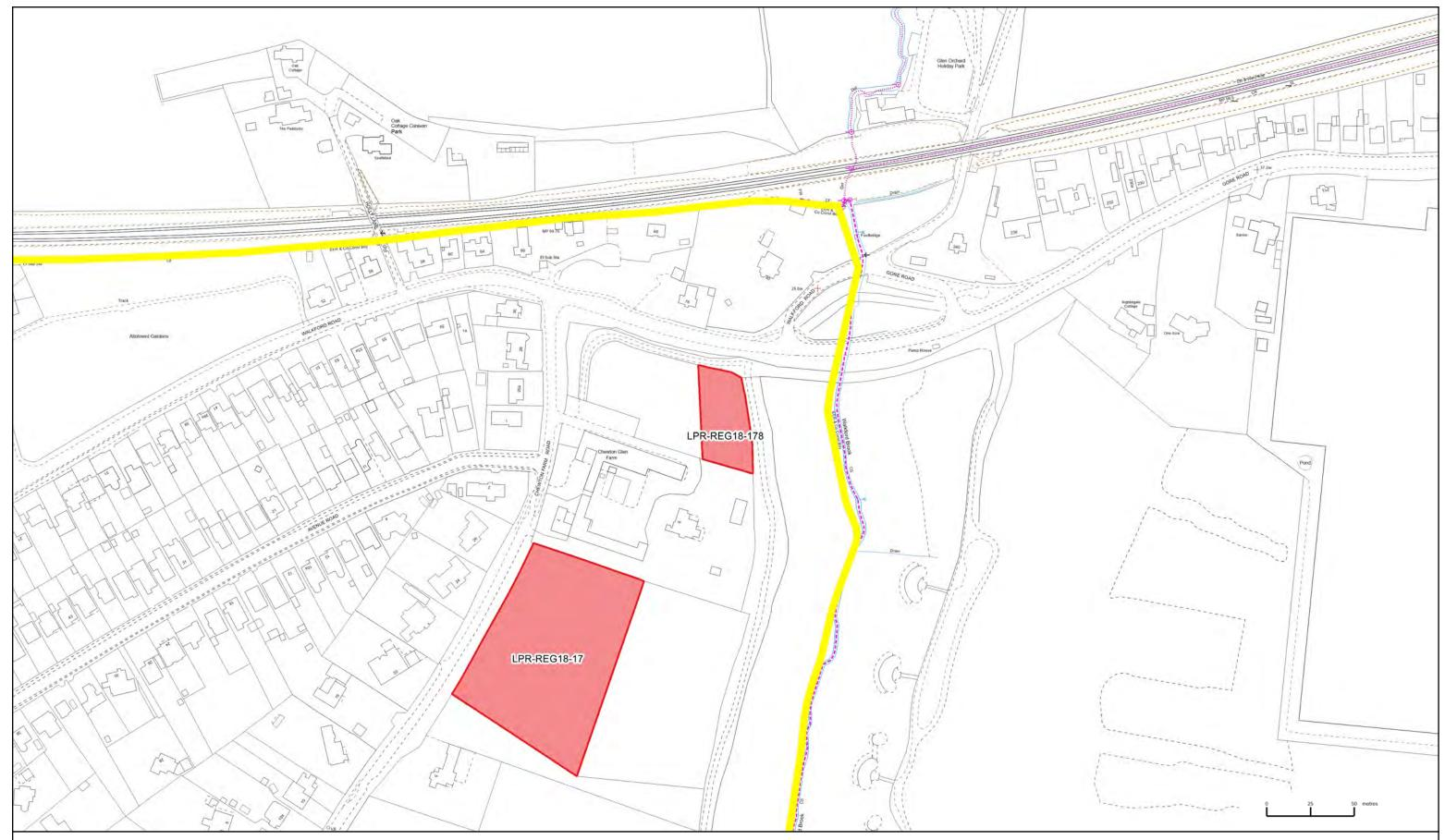
CBC and EDDC Boundary



Scale: 1:2500 @ A3

Date: 23 February 2017 Creator: Planning Policy





Local Plan Review Regulation 18 Submitted Site

Christchurch Map 9A Walkford



Scale: 1:2000 @ A3

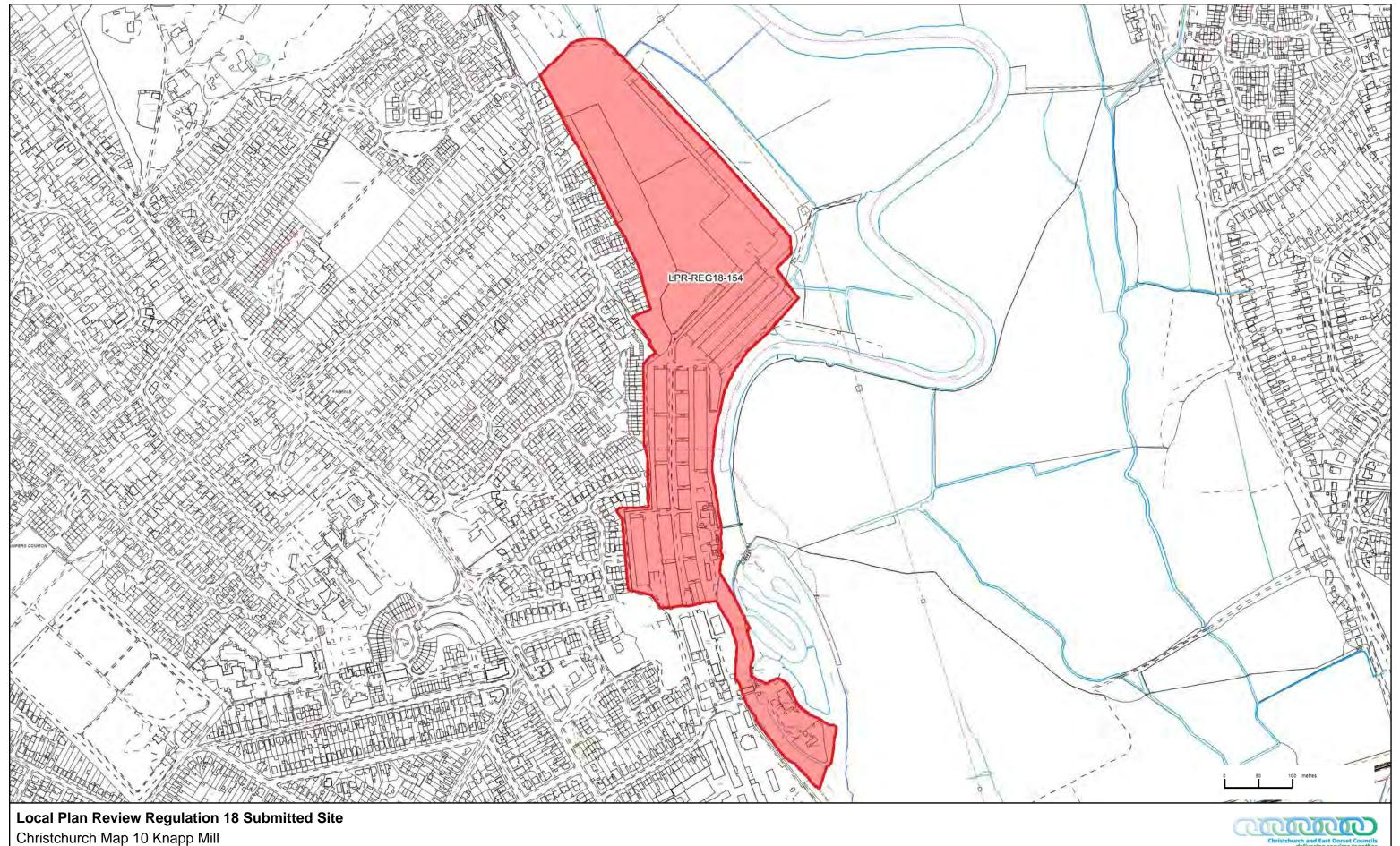
Date: 02 November 2017

Creato

This map is produced from Ordnance Survey material with the permission of Ordnance Survey on behalf of the Controller of Her Majesty's Statione Office (c) Crown Copyright. Unauthorised reproduction infringes Crown copyright and may lead to prosecution or civil proceedings.

Christchurch Borough Council. Licence: 100024379, 2017





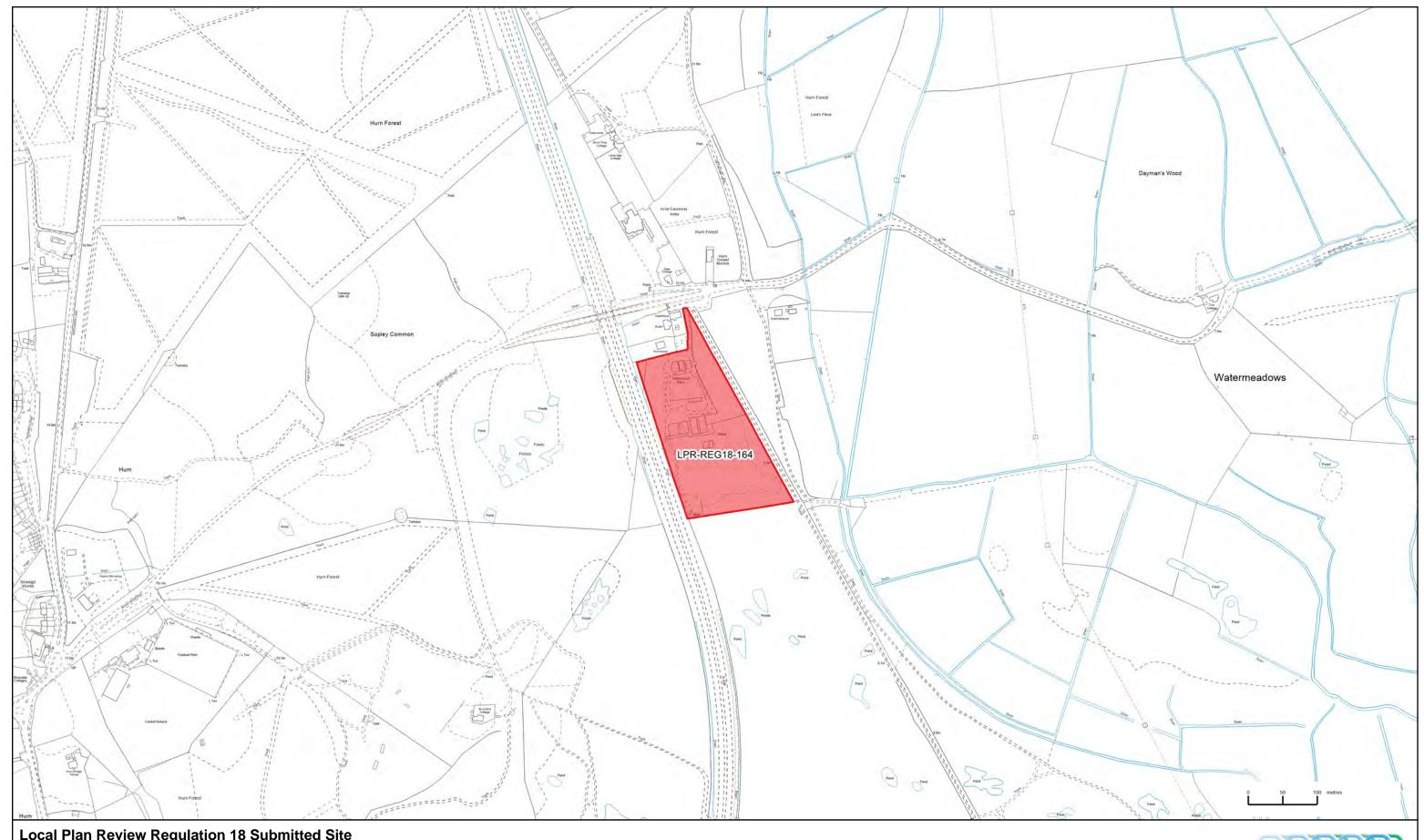
CBC and EDDC Boundary



Scale: 1:5000 @ A3

Date: 27 February 2017

Creator: Planning Policy



Local Plan Review Regulation 18 Submitted Site

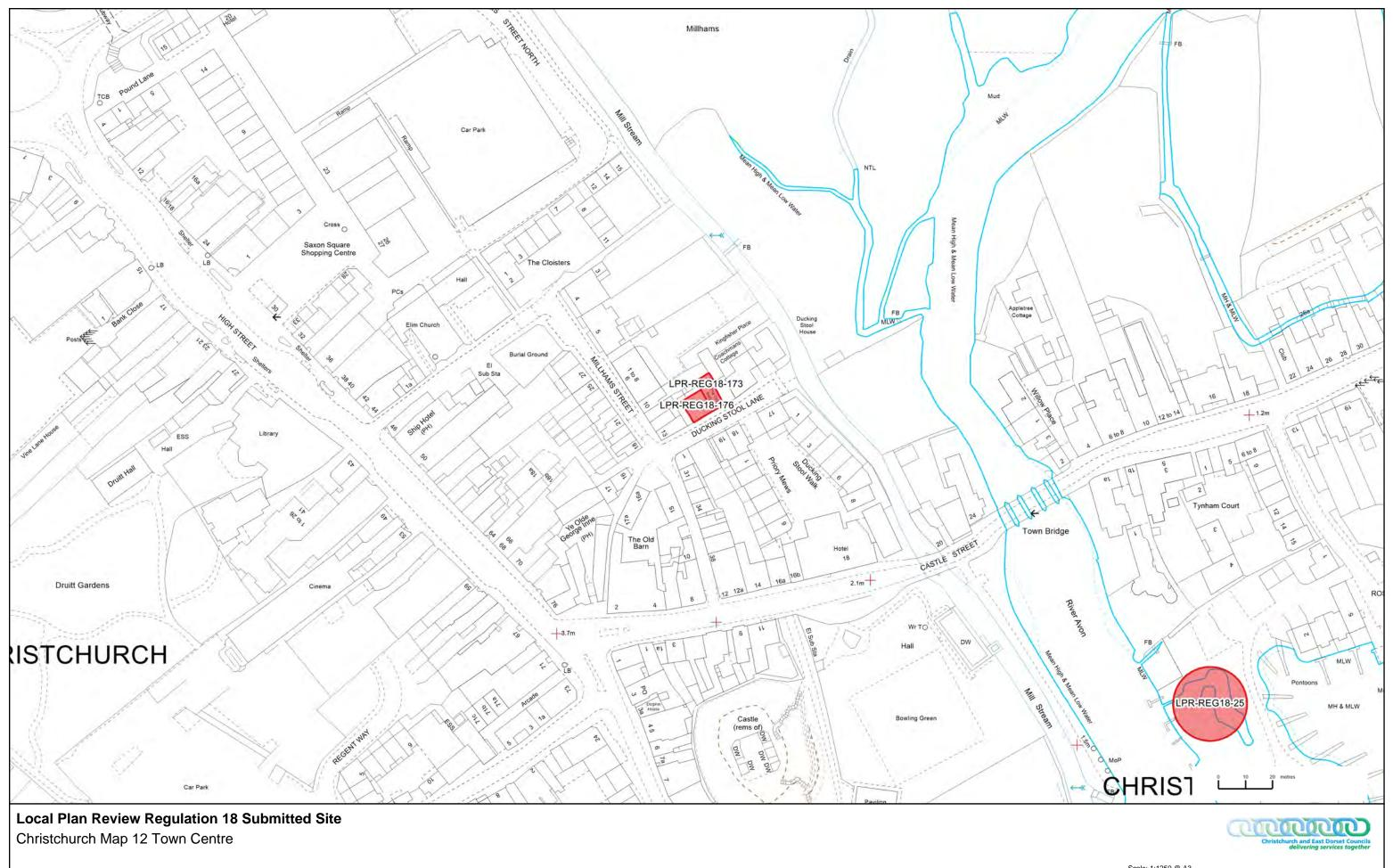
Christchurch Map 11 Hurn



Scale: 1:5000 @ A3

Date: 02 November 2017





Scale: 1:1250 @ A3

Date: 02 November 2017