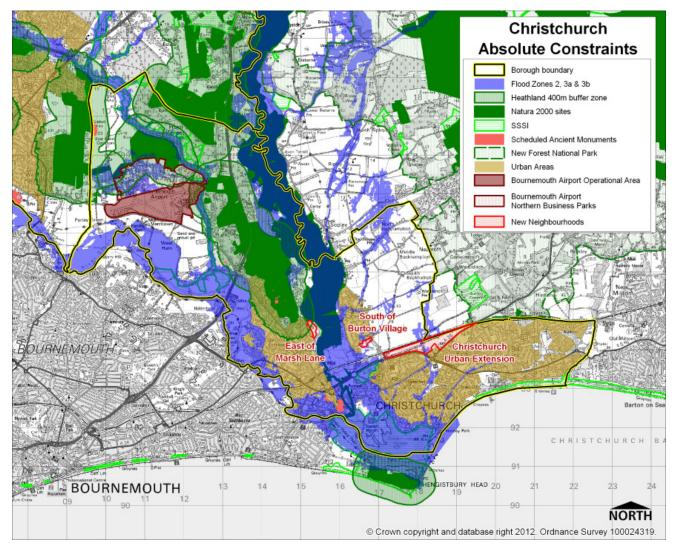
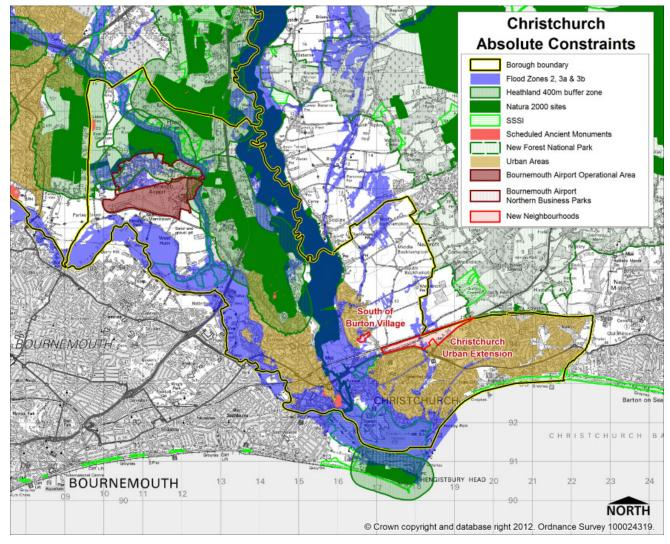
2 Proposed Changes to Maps and Diagrams

2.1 Map 4.2: Existing



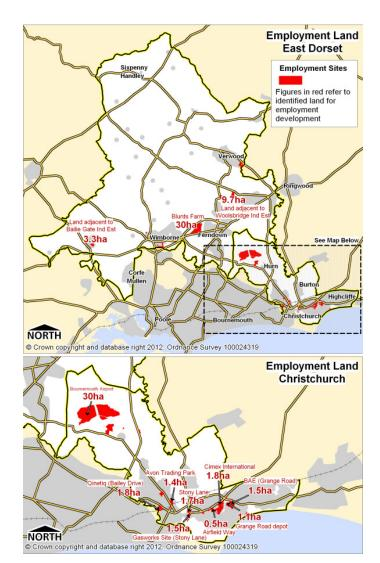
Map 4.2 Christchurch Absolute Constraints (EXISTING)

2.2 Map 4.2: Proposed Change



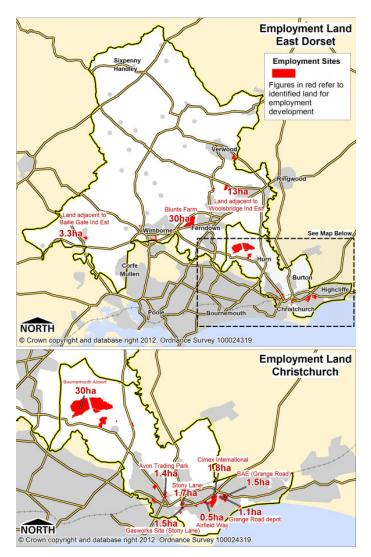
Map 4.2 Christchurch Absolute Constraints (PROPOSED CHANGE)

2.3 Map 4.3: Existing



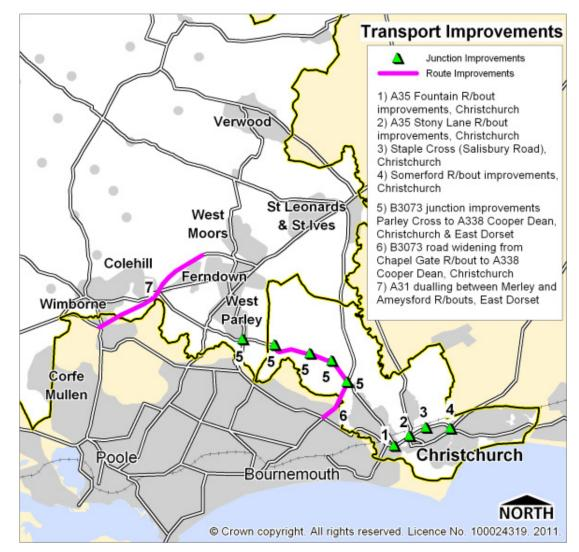
Map 4.3 Provision of Employment Land (EXISTING)

2.4 Map 4.3: Proposed Change



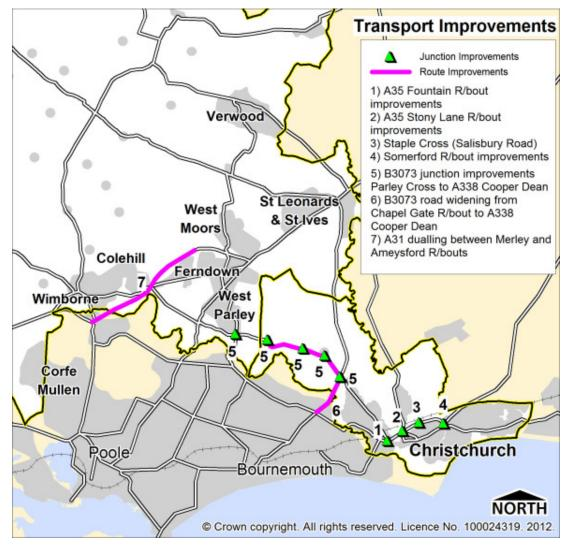
Map 4.3 Provision of Employment Land (PROPOSED CHANGE)

2.5 Map 4.6: Existing



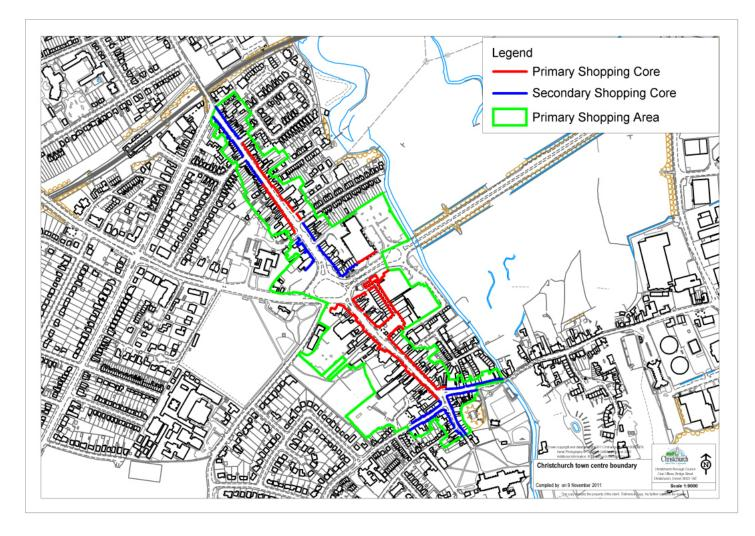
Map 4.6 Strategic Transport Improvements (EXISTING)

2.6 Map 4.6: Proposed Change



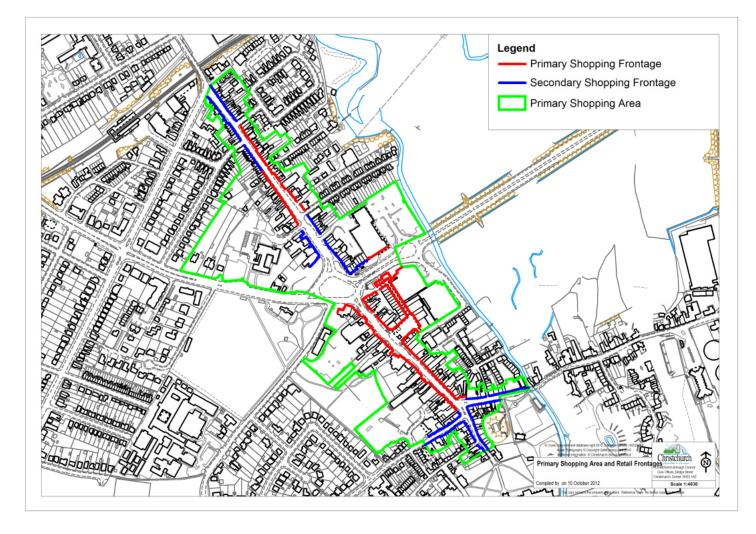
Map 4.6 Strategic Transport Improvements (PROPOSED CHANGE)

2.7 Map 5.3: Existing



Map 5.3 Primary Shopping Area & Shopping Cores (EXISTING)

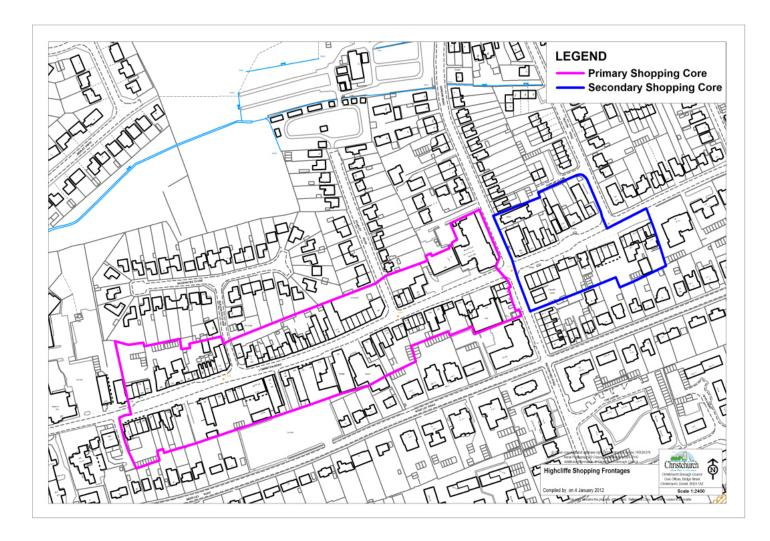
2.8 Map 5.3: Proposed Change



Map 5.3 Primary Shopping Area & Shopping Frontages (PROPOSED CHANGE)

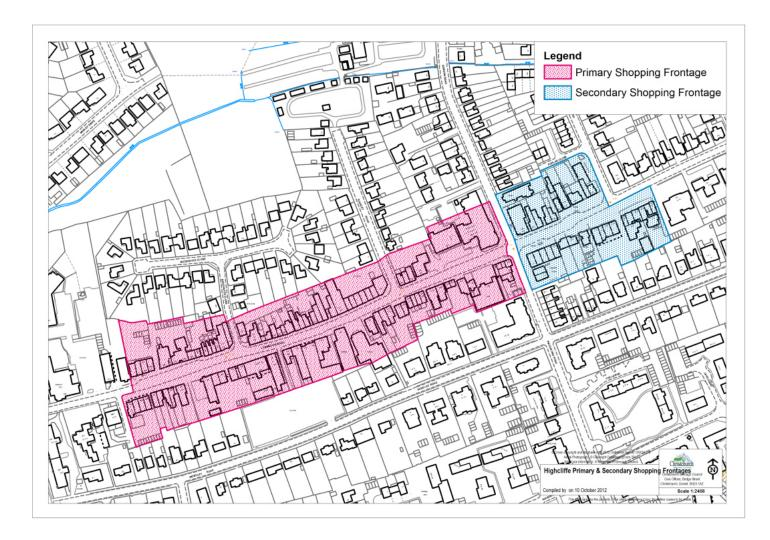
Schedule of Proposed Changes to the Core Strategy Pre-Submission November 2012 - Christchurch and East Dorset 147

2.9 Map 5.4: Existing



Map 5.4 Highcliffe Shopping Cores (EXISTING)

2.10 Map 5.4: Proposed Change



Map 5.4 Highcliffe Shopping Frontages (PROPOSED CHANGE)

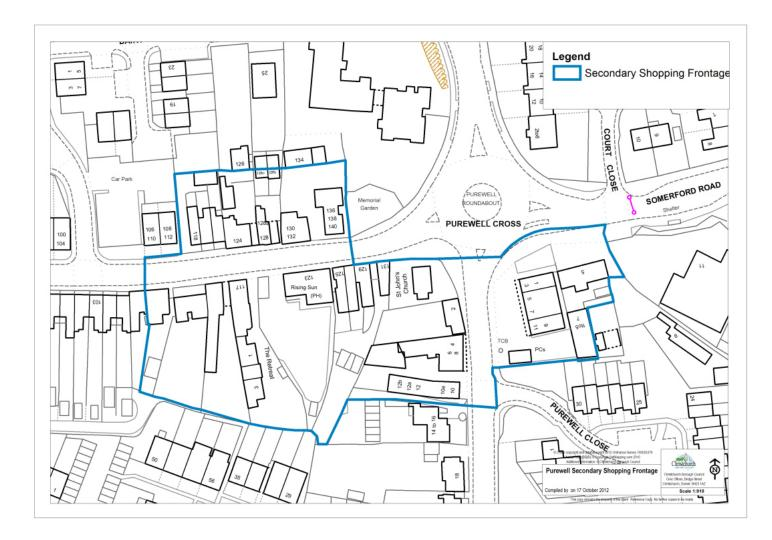
Schedule of Proposed Changes to the Core Strategy Pre-Submission November 2012 - Christchurch and East Dorset 149

2.11 Map 5.5: Proposed New Map



Map 5.5 Barrack Road Secondary Frontage (PROPOSED CHANGE)

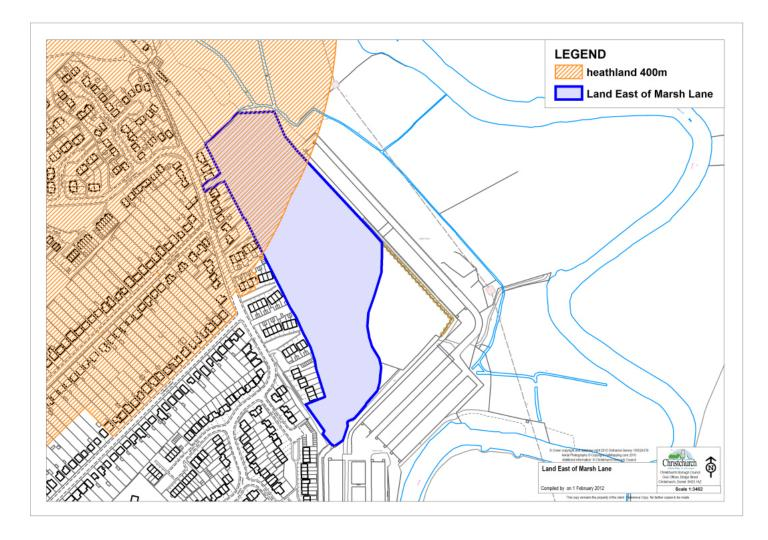
2.12 Map 5.6: Proposed New Map



Map 5.6 Purewell Secondary Shopping Frontage (PROPOSED CHANGE)

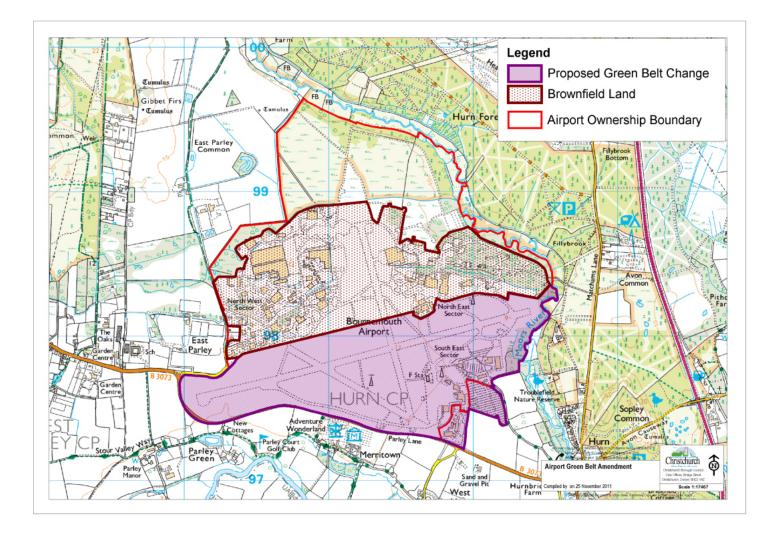
Schedule of Proposed Changes to the Core Strategy Pre-Submission November 2012 - Christchurch and East Dorset 151

2.13 Map 6.4: Proposed Map Deletion



Map 6.4 Land east of Marsh Lane (EXISTING)

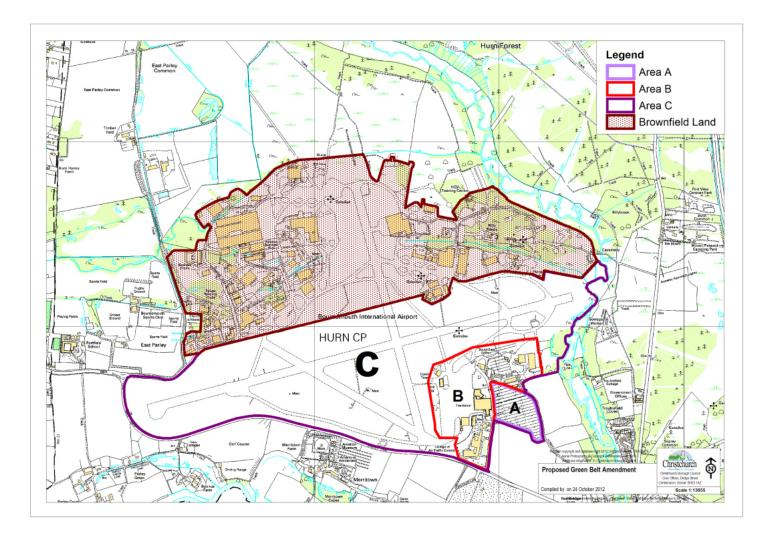
2.14 Map 7.2: Existing



Map 7.2 Proposed Green Belt Amendment (EXISTING)

Schedule of Proposed Changes to the Core Strategy Pre-Submission November 2012 - Christchurch and East Dorset 153

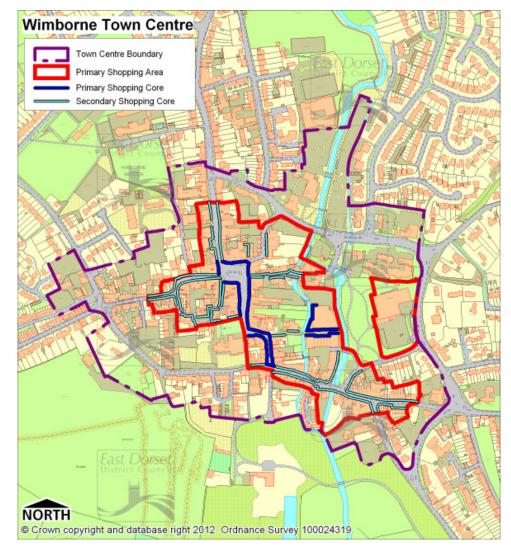
2.15 Map 7.2: Proposed Change



Map 7.2 Proposed Green Belt Amendment (PROPOSED CHANGE)

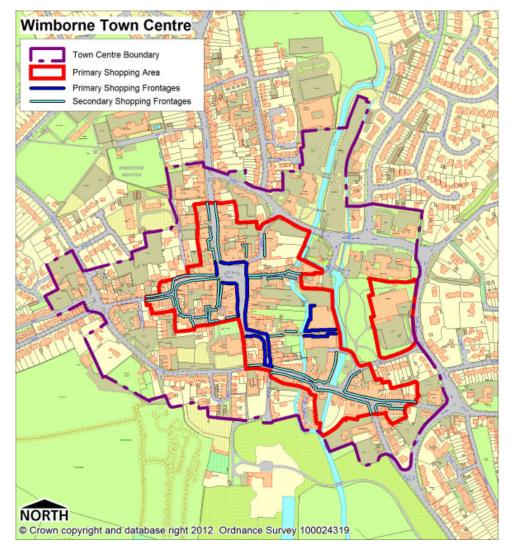
154 November 2012 - Christchurch and East Dorset Schedule of Proposed Changes to the Core Strategy Pre-Submission

2.16 Map 8.1: Existing



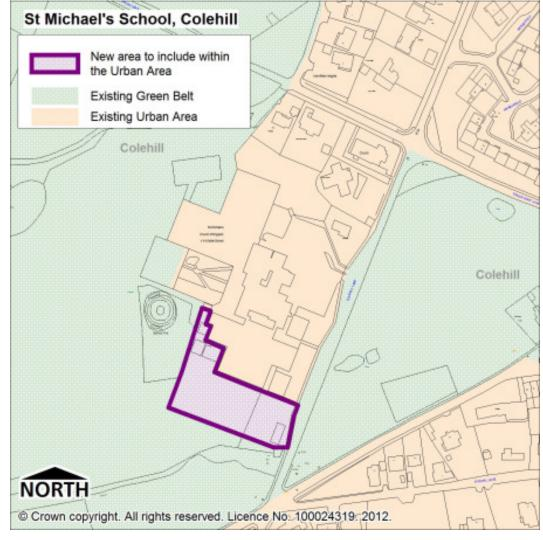
Map 8.1 Wimborne Minster Town Centre (EXISTING)

2.17 Map 8.1: Proposed Change



Map 8.1 Wimborne Minster Town Centre (PROPOSED CHANGE)

2.18 Map 8.8: Proposed New Map



Map 8.8 Proposed Green Belt Boundary Amendment, St Michael's School, Colehill (PROPOSED CHANGE)

2.19 Map 8.9: Proposed New Map

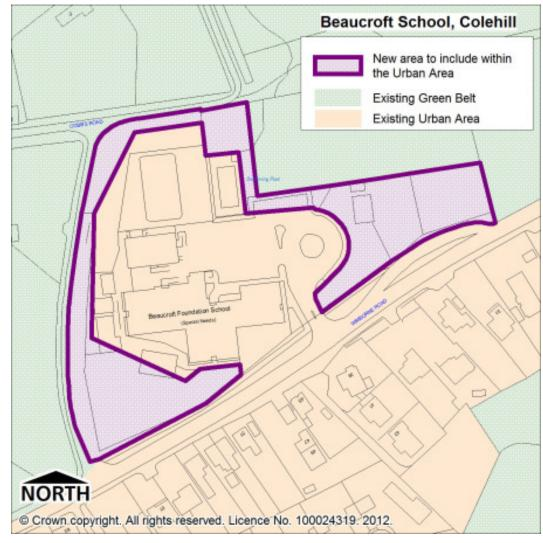
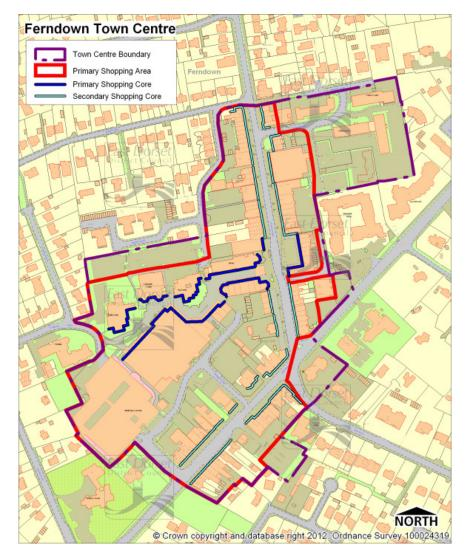


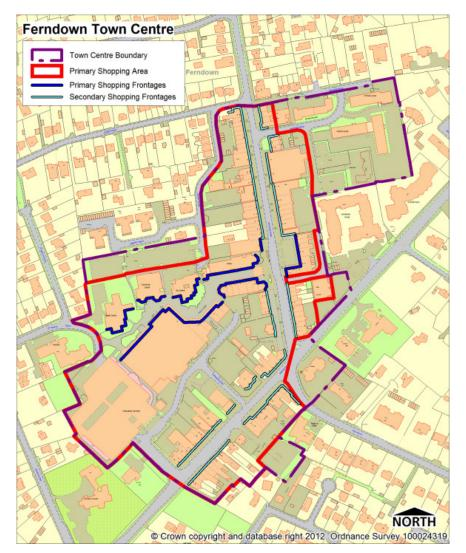
Figure 8.9 Proposed Green Belt Boundary Amendment, Beaucroft School, Colehill (PROPOSED CHANGE)

2.20 Map 10.1:Existing



Map 10.1 Ferndown Town Centre (EXISTING)

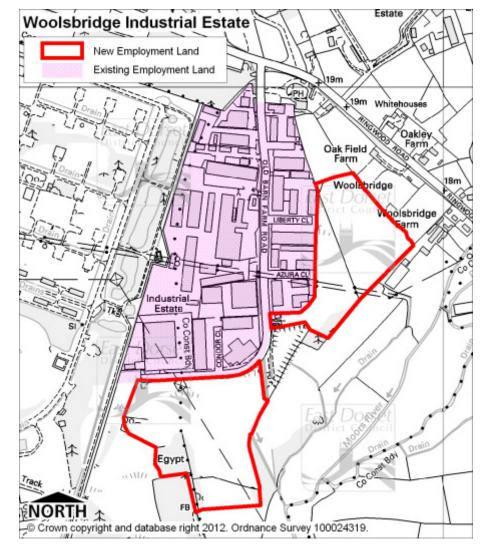
2.21 Map 10.1: Proposed Change





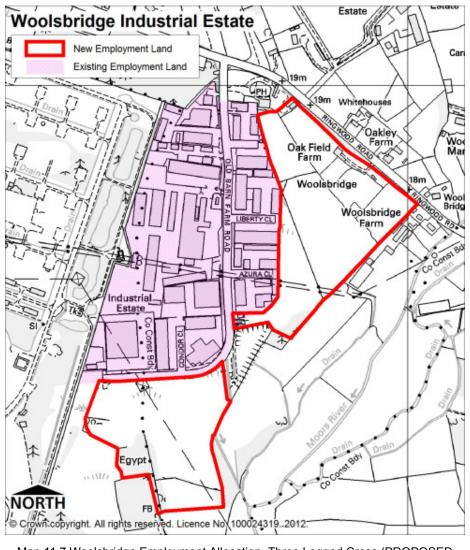
160 November 2012 - Christchurch and East Dorset Schedule of Proposed Changes to the Core Strategy Pre-Submission

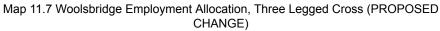
2.22 Map 11.7: Existing



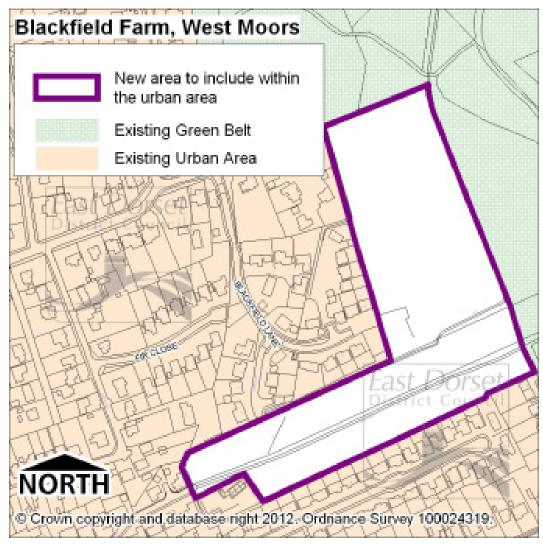
Map 11.7 Woolsbridge Employment Allocation, Three Legged Cross (EXISTING)

2.23 Map 11.7: Proposed Change



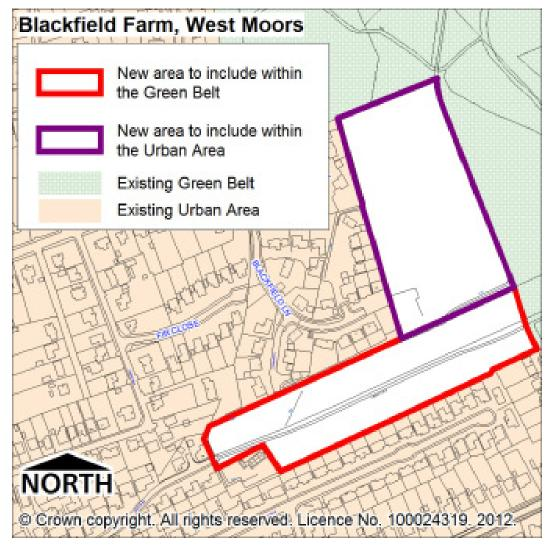


2.24 Map 11.9: Existing



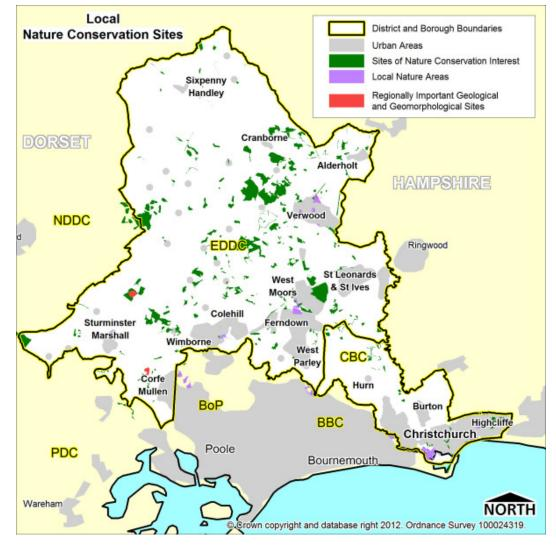
Map 11.9 Blackfield Farn Green Belt Boundaries, West Moors (EXISTING)

2.25 Map 11.9: Proposed Change



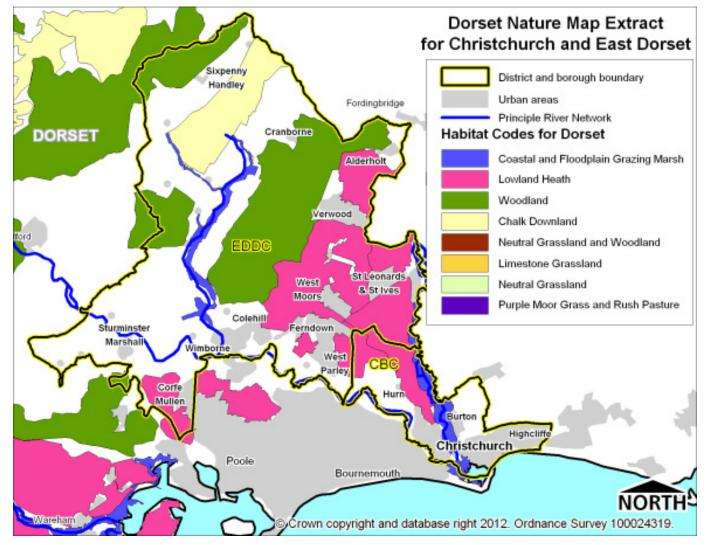
Map 11.9 Blackfield Farm Green Belt Boundaries, West Moors (PROPOSED CHANGE)

2.26 Map 13.5: Proposed New Map



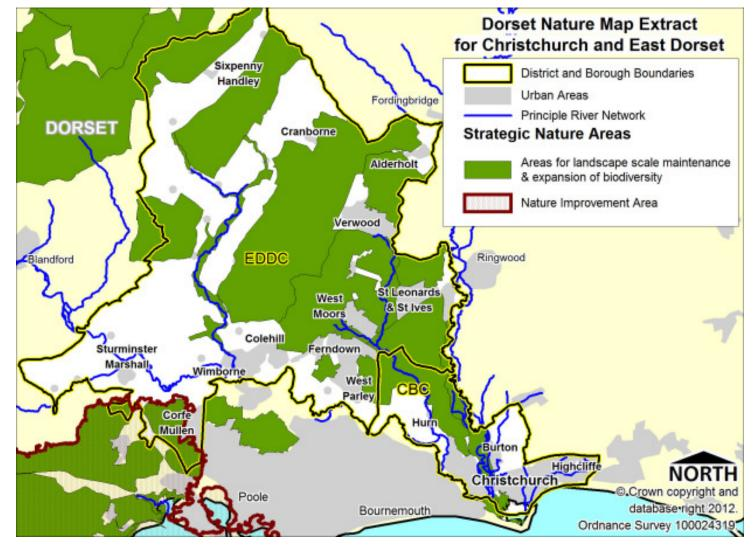
Map 13.5 Local Nature Conservation Sites in Christchurch and East Dorset (PROPOSED CHANGE)

2.27 Map 13.2: Existing



Map 13.2 Dorset Nature Map extract for Christchurch and East Dorset (EXISTING)

2.28 Map 13.2: Proposed Change



Map 13.2 Dorset Nature Map extract for Christchurch and East Dorset (PROPOSED CHANGE)