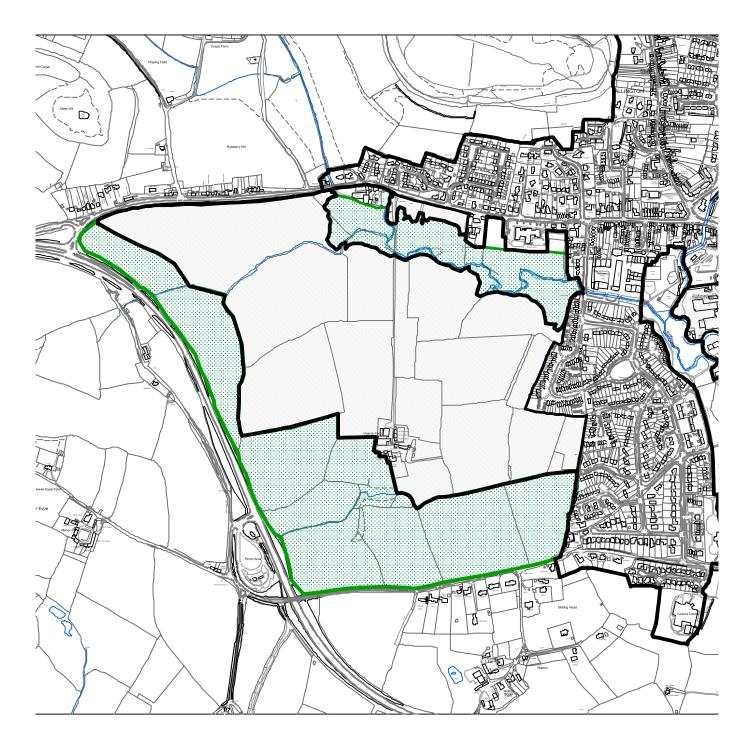
## BRID1 LAND AT VEARSE FARM, BRIDPORT

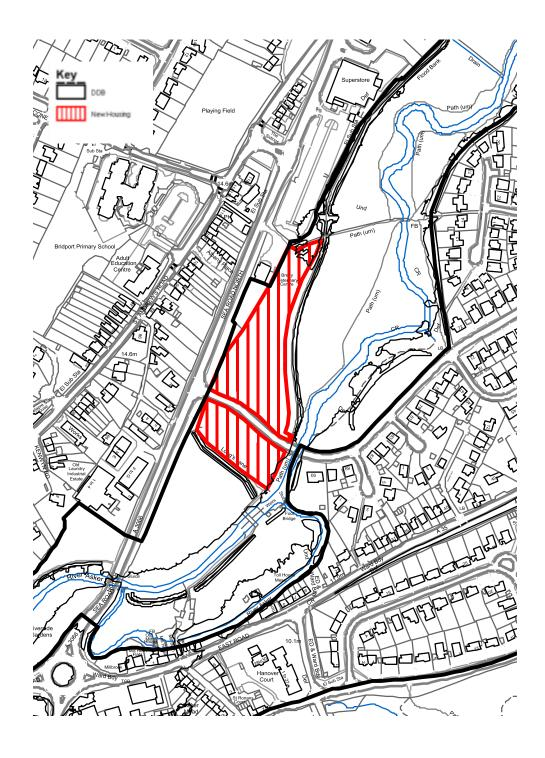
| Key |             |                           |
|-----|-------------|---------------------------|
|     | Floodzone 3 | Public Open Space         |
|     | DDB         | Mixed Use Urban Extension |



## BRID2 LAND OFF SKILLING HILL ROAD, BRIDPORT



# BRID3 LAND TO THE EAST OF BREDY VET CENTRE, OFF JESSOPS AVENUE, BRIDPORT



## BRID4 FUTURE TOWN CENTRE EXPANSION, BRIDPORT

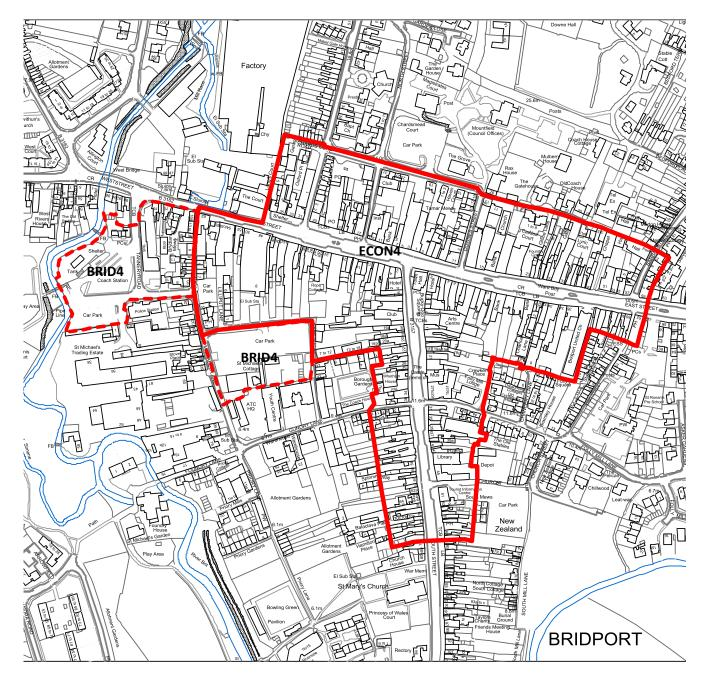
Also showing ECON4 Town Centre Area, Bridport

# Key

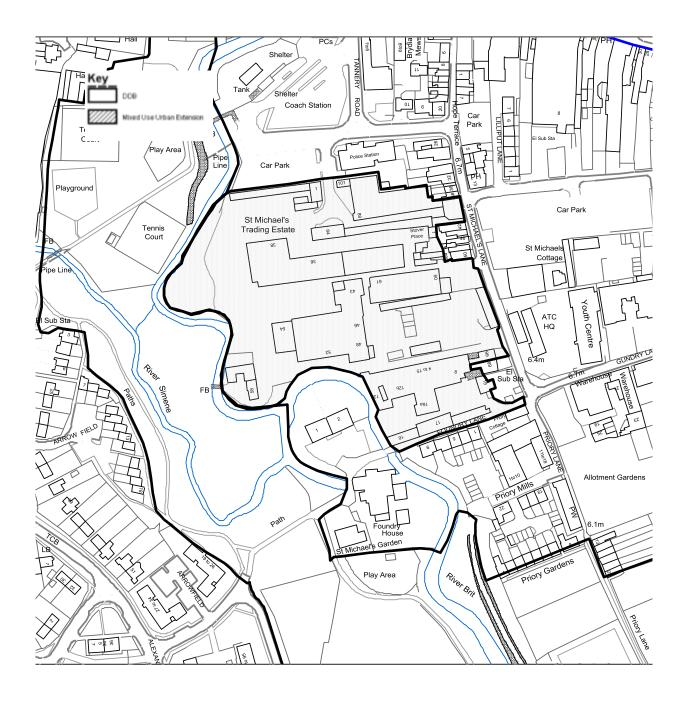
**Town Centre Area** 

----

**Extension to Town Centre** 



## BRID5 ST. MICHAEL'S TRADING ESTATE, BRIDPORT



# BRID6 BROOMHILLS WASTE MANAGEMENT FACILITY, BRIDPORT



