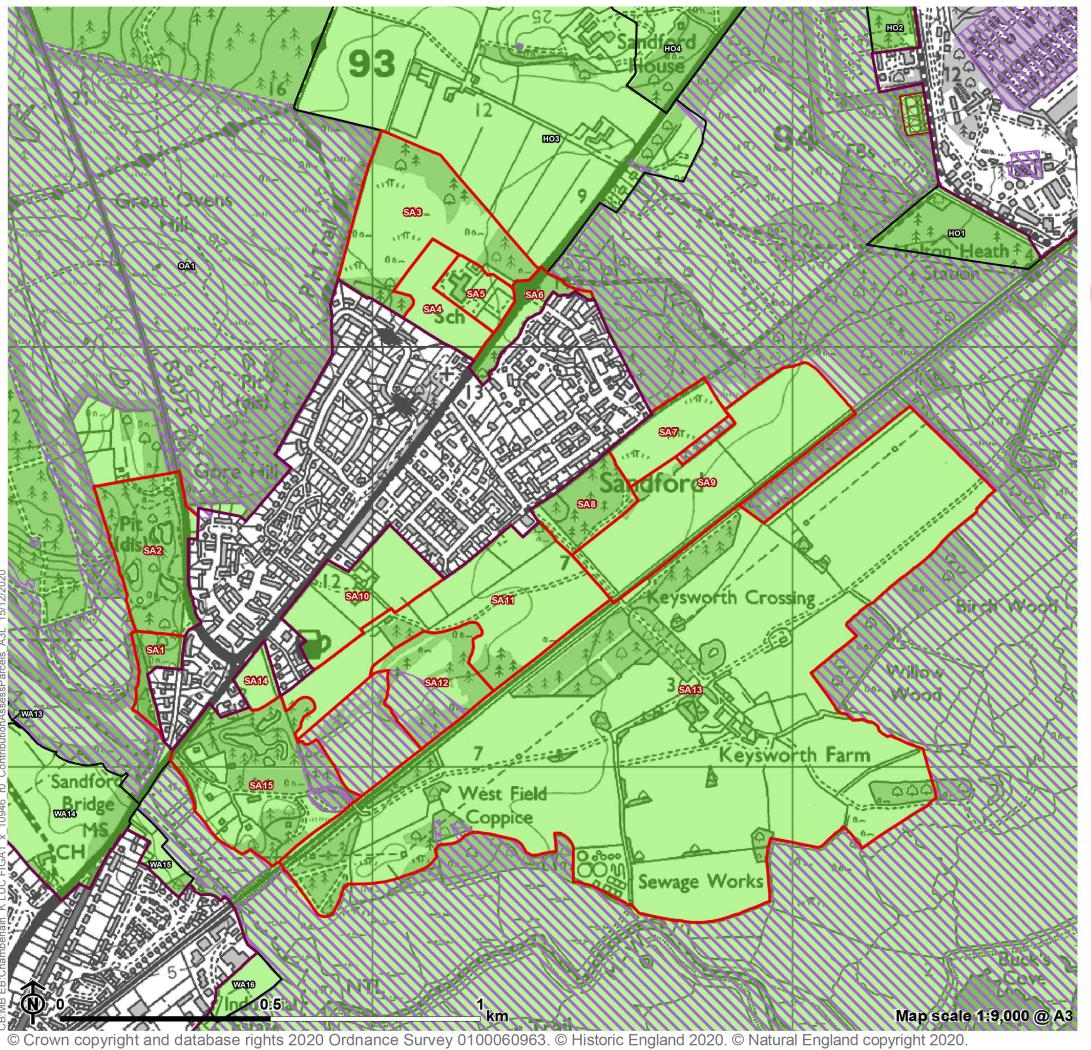
## Appendix A


Maps Showing Contribution
Assessment (for each purpose)
for Parcels around Inset
Settlements:
Sandford

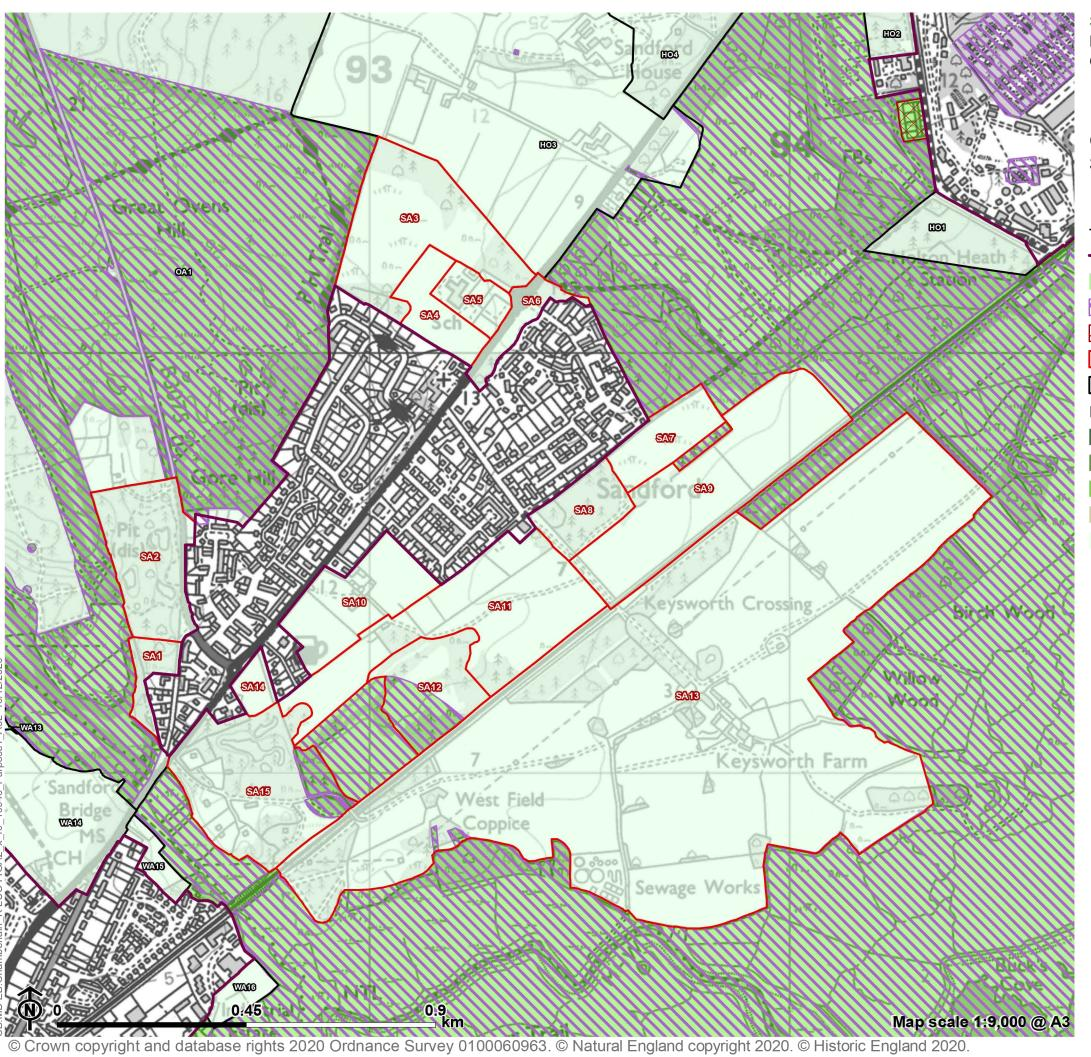




### Figure A1.14

# **Contribution Assessment Parcels: Sandford**

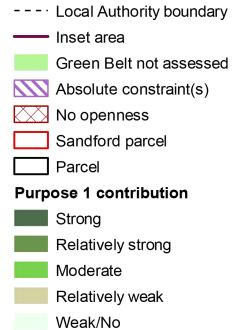


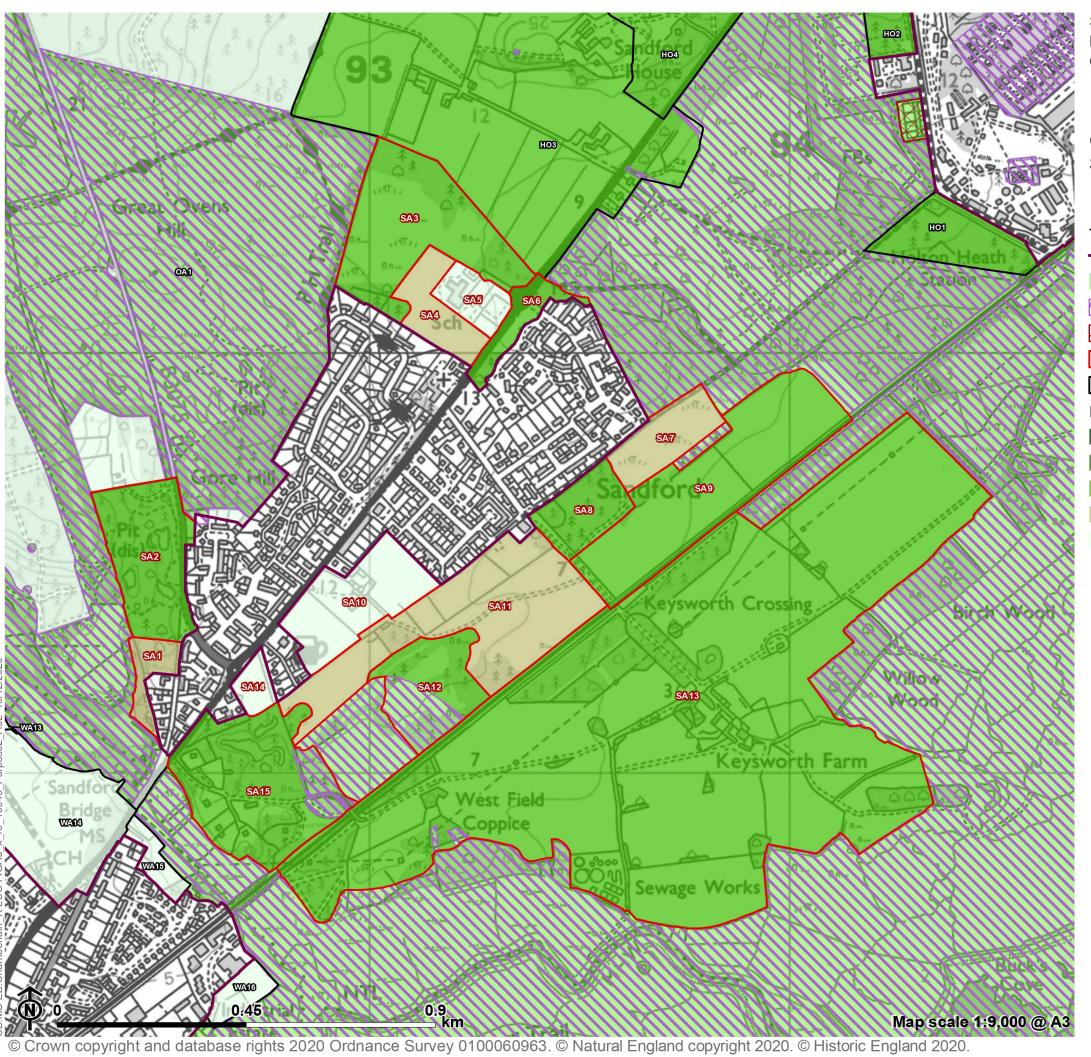




### Figure A2.14

# **Green Belt Purpose 1 Contribution: Sandford**

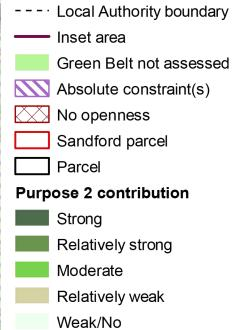


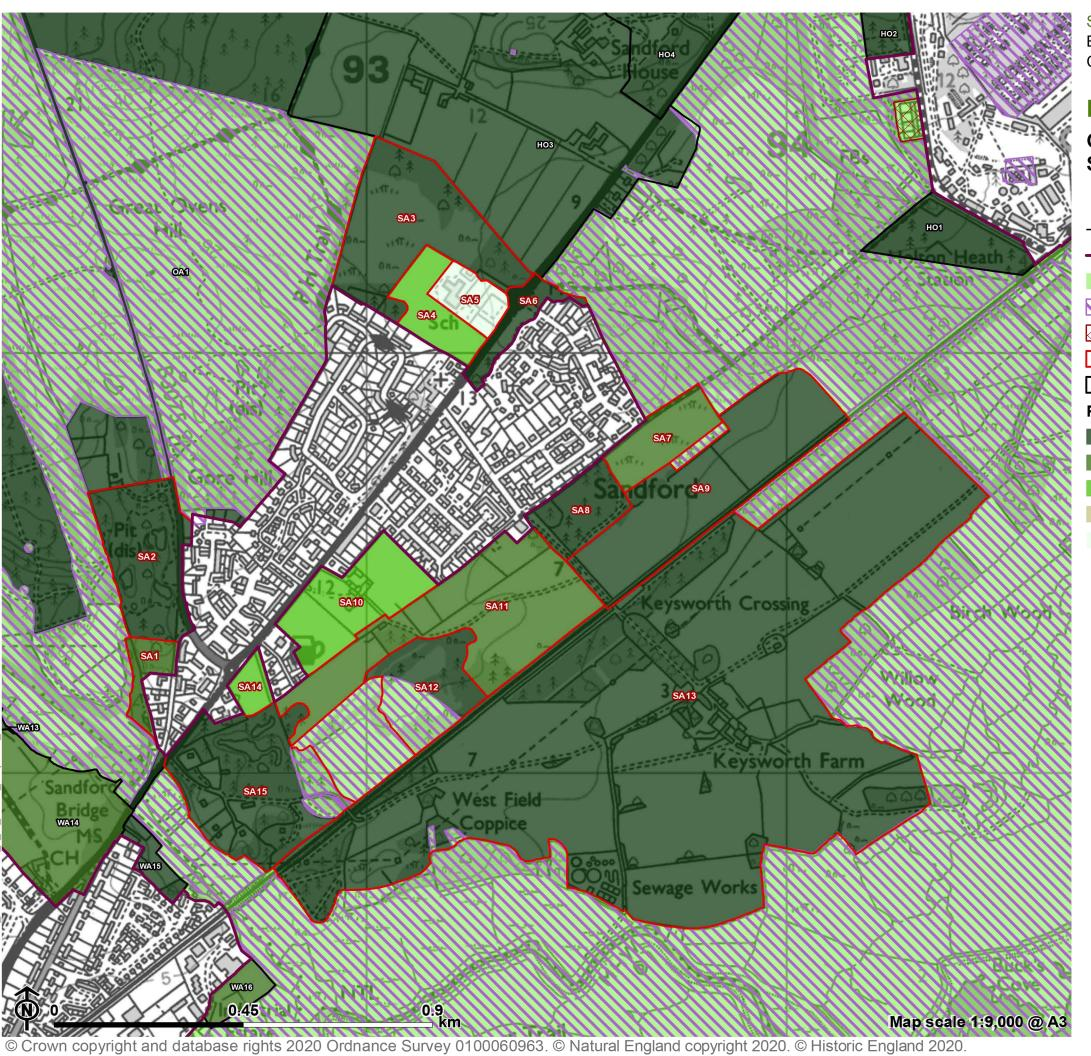




### Figure A3.14

# **Green Belt Purpose 2 Contribution: Sandford**

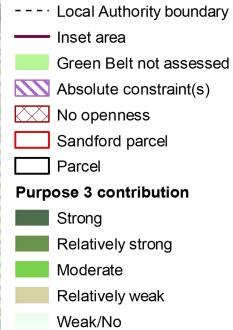


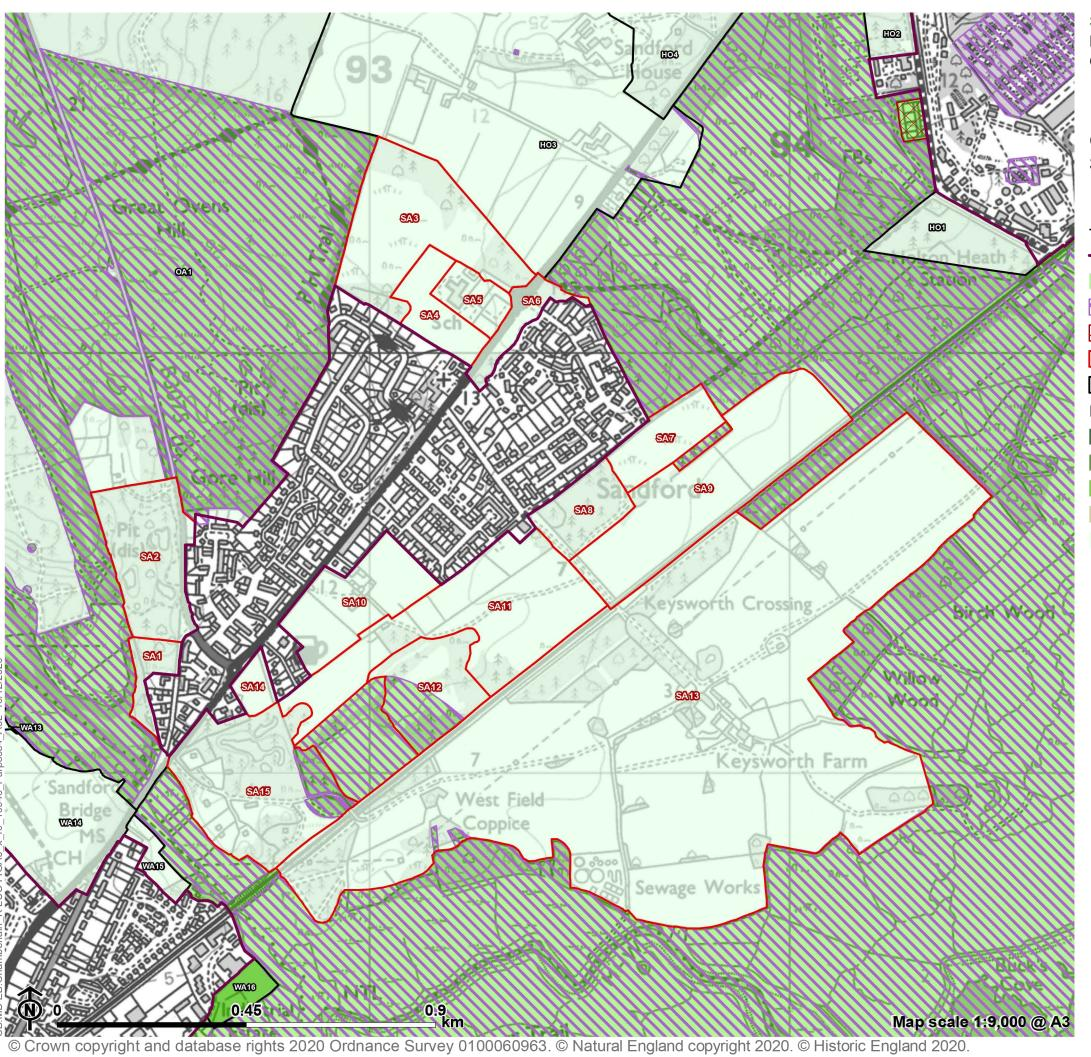




### Figure A4.14

# **Green Belt Purpose 3 Contribution: Sandford**







### Figure A5.14

# **Green Belt Purpose 4 Contribution: Sandford**

