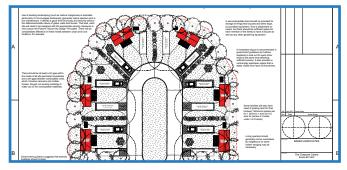
Dorset-wide Gypsy, Traveller and Travelling Showpeople Site Allocations Joint Development Plan Document

Consultation – November 2011

Site Options Report:
Part 2 Poole Site Assessments



























Contents

Part 2: Site assessments

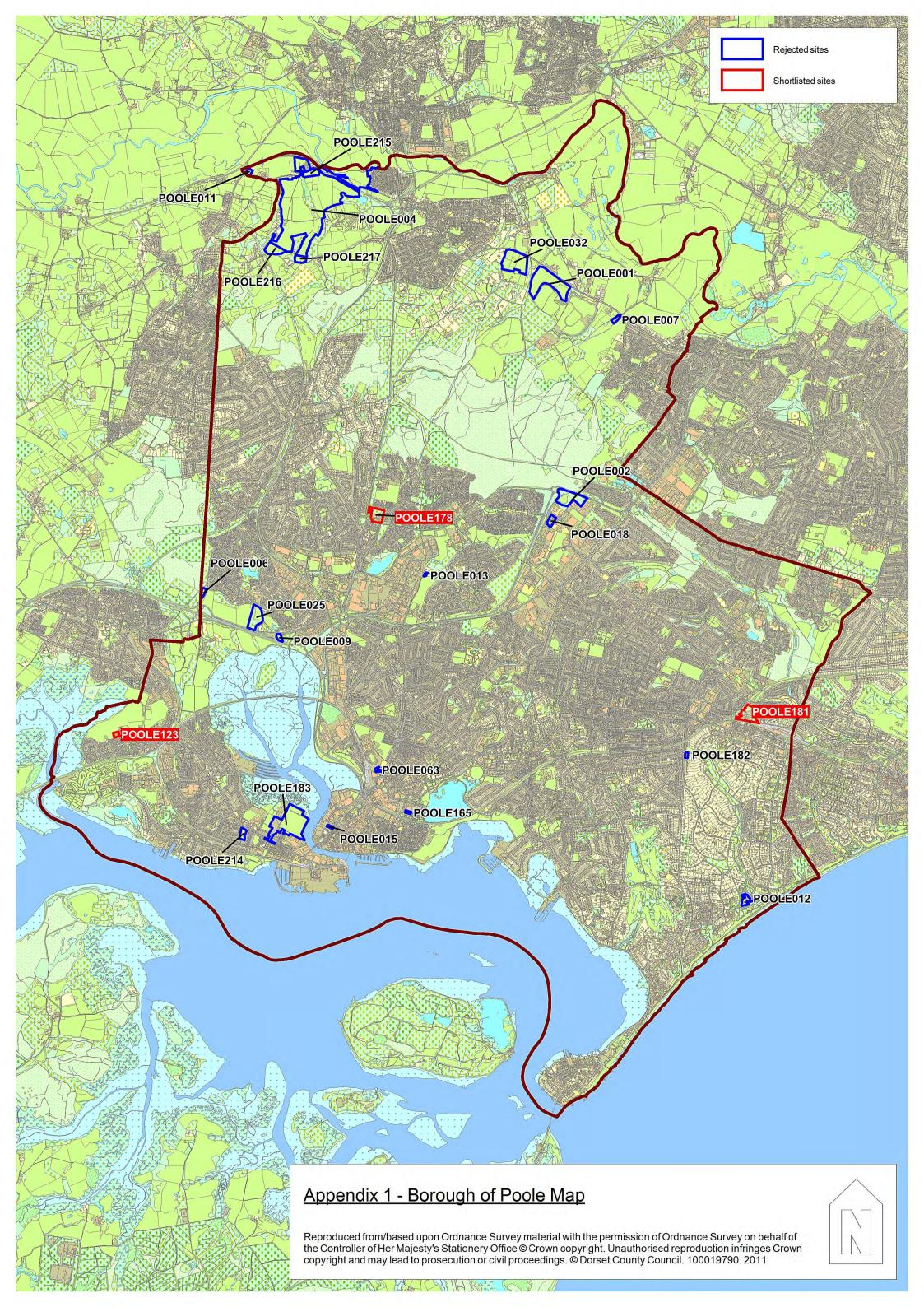
Appendix 1: Map of all sites assessed

Appendix 2: Stage 1 assessment report

Appendix 3: Stage 2 - Shortlisted sites

Appendix 4: Stage 2 - Rejected sites

Appendix 5: Stage 2 - Sites for possible further investigation



SPA RAMSAR SAC WHS AONB NNR SSSI GCRS GSPZ SAM Listed Conser RHPG Green Agri Agri Agri Open Community Emp LNR TPO Ancient SNCI RIGS Heritage LIZ Heritage Contaminat AQMA Flood Flood Flood Coast Assets ed Land Sone 1 Flood Flood HSE Firing APSZ Availability Zone 1 Zone 2 Zone Zone 3a Landuse Zones <u>Area</u> <u>1,2</u> 4,5 Zone 3 3b Green Green Orange Orange Green N/A N/A N/A N/A N/A N/A Green Orange Green Green Green N/A N/A N/A Green

Recommendation

Consider at stage 2

Appendix 2: Stage 1 - Assessment Report

Site ref: POOLE002

SPA RAMSAR SAC WHS AONB NNR SSSI GCRS GSPZ SAM Listed Conser RHPG Green Agri Agri <u>Agri</u> Open Community Emp LNR TPO Ancient SNCI RIGS Heritage LIZ Heritage Contaminat AQMA Flood Flood Flood Flood HSE Firing APSZ **Availability** Build vation belt Grade Grade Grade Space Facilities Areas Wood Zone 1 Zone 2 Zone Zone 3a Landuse Zones Coast 1,2 <u>3</u> 4,5 <u>Zone</u> Orange Green Orange Green Gree N/A N/A N/A Orange Green Orange Green Orange Green Green Green Green N/A

Recommendation

Consider at stage 2

Appendix 2: Stage 1 - Assessment Report

Site ref: POOLE006

SSSI GCRS GSPZ SAM Listed Conser RHPG Green Agri Agri Open Community Emp LNR TPO Ancient SNCI RIGS Heritage LIZ Heritage Contaminat AQMA Flood F HSE Firing APSZ Build vation belt Grade Grade Grade Space Facilities Areas Wood Coast <u>Assets</u> ed Land Zone 1 Zone 2 Zone Zone 3a Landuse Zones Area 1,2 3 4,5 3b Zone Orange Orange Orange Green Orange N/A N/A Orange N/A N/A Green Green Green Green Green Green Green N/A N/A Green

Recommendation

Consider at stage 2

Appendix 2: Stage 1 - Assessment Report

Site ref: POOLE007

SPA RAMSAR SAC WHS AONB NNR SSSI GCRS GSPZ SAM Listed Conser RHPG Green Agri Agri Open Community Emp LNR TPO Ancient SNCI RIGS Heritage LIZ Heritage Contaminat AQMA Flood Flood Flood Flood HSE Firing APSZ Availability Grade Grade Grade Space Facilities Areas Wood Assets ed Land Build <u>belt</u> Coast Zone Zone 3a Landuse Zones vation Zone 1 Zone 2 1,2 Area <u>3</u> 4,5 Zone 3b Green Green Green N/A Orange N/A N/A Green

Recommendation

Consider at stage 2

Appendix 2: Stage 1 - Assessment Report

Site ref: POOLE009

Open Community Emp LNR TPO Ancient SNCI RIGS Heritage LIZ Heritage Contaminat AQMA Flood Flood <u>SPA RAMSAR SAC WHS AONB NNR</u> SSSI GCRS GSPZ SAM Listed Conser RHPG Green Agri <u>Agri</u> <u>Agri</u> Flood Flood HSE Build vation belt Grade Grade Grade Space **Facilities** <u>Areas</u> Wood Coast <u>Assets</u> ed Land Zone 1 Zone 2 Zone Zone 3a Landuse Zones 1,2 4,5 Zone Orange Orange Green Orange N/A N/A N/A N/A Green Green Green Green Green Green Green N/A N/A N/A Green

Recommendation

SPA RAMSAR SAC WHS AONB NNR SSSI GCRS GSPZ SAM Listed Conser RHPG Green Agri Agri Agri Open Community Emp LNR TPO Ancient SNCI RIGS Heritage LIZ Heritage Contaminat AQMA Flood Flood Flood Coast Assets ed Land Sone 1 Flood Flood HSE Firing APSZ Availability Zone 1 Zone 2 Zone Zone 3a Landuse Zones <u>Area</u> <u>1,2</u> 4,5 Zone <u>3</u> 3b Green Green Orange Green Orange N/A Orange N/A N/A N/A N/A N/A Green

Recommendation

Consider at stage 2

Appendix 2: Stage 1 - Assessment Report

Site ref: POOLE012

SPA RAMSAR SAC WHS AONB NNR SSSI GCRS GSPZ SAM Listed Conser RHPG Green Agri Agri Agri Open Community Emp LNR TPO Ancient SNCI RIGS Heritage LIZ Heritage Contaminat AQMA Flood Flood Flood Flood HSE Firing APSZ **Availability** Build vation belt Grade Grade Space Facilities Areas Wood Zone 1 Zone 2 Zone 3a Landuse Zones Coast 1,2 <u>3</u> Green N/A N/A N/A N/A Green Orange Green Green Green Green Green

Recommendation

Consider at stage 2

Appendix 2: Stage 1 - Assessment Report

Site ref: POOLE013

SSSI GCRS GSPZ SAM Listed Conser RHPG Green Agri Agri Open Community Emp LNR TPO Ancient SNCI RIGS Heritage LIZ Heritage Contaminat AQMA Flood F HSE Firing APSZ belt Grade Grade Space Facilities Areas Build vation Wood Coast <u>Assets</u> ed Land Zone 1 Zone 2 Zone Zone 3a Landuse Zones 1,2 Area 3 4,5 <u>3b</u> Zone Green M/A N/A N/A Green Green Green Green Green Green Green N/A N/A Green

Recommendation

Consider at stage 2

Appendix 2: Stage 1 - Assessment Report

Site ref: POOLE015

SPA RAMSAR SAC WHS AONB NNR SSSI GCRS GSPZ SAM Listed Conser RHPG Green Agri Agri Open Community Emp LNR TPO Ancient SNCI RIGS Heritage LIZ Heritage Contaminat AQMA Flood Flood Flood Flood HSE Firing APSZ Availability Grade Grade Grade Space Facilities Areas Wood Coast Assets ed Land Build vation <u>belt</u> Zone 1 Zone 2 Zone Zone 3a Landuse Zones 1,2 Area 3 4,5 Zone Green Orange Green Green Green N/A N/A N/A N/A Green Orange Green Green Green Green N/A Orange Orange Orange Green

Recommendation

Consider at stage 2

Appendix 2: Stage 1 - Assessment Report

Site ref: POOLE018

<u>SPA RAMSAR SAC WHS AONB NNR</u> SSSI GCRS GSPZ SAM Listed Conser RHPG Green Agri <u>Agri</u> <u>Agri</u> Open Community Emp LNR TPO Ancient SNCI RIGS Heritage LIZ Heritage Contaminat AQMA Flood Flood Flood Flood HSE Build vation belt Grade Grade Grade Space **Facilities** <u>Areas</u> Wood Coast <u>Assets</u> ed Land Zone 1 Zone 2 Zone Zone 3a Landuse Zones 1,2 4,5 Zone Green Green Green Green Green Green Green Green N/A N/A N/A Green Green Green Green Green Green N/A N/A

Recommendation

SPA RAMSAR SAC WHS AONB NNR SSSI GCRS GSPZ SAM Listed Conser RHPG Green Agri Agri Agri Open Community Emp LNR TPO Ancient SNCI RIGS Heritage LIZ Heritage Contaminat AQMA Flood Flood Flood Coast Assets ed Land Sone 1 Flood Flood HSE Firing APSZ Availability Zone 1 Zone 2 Zone Zone 3a Landuse Zones 1,2 <u>Area</u> <u>4,5</u> Zone 3 3b Green Green Green Orange N/A N/A Orange N/A Orange N/A N/A N/A Green

Recommendation

Consider at stage 2

Appendix 2: Stage 1 - Assessment Report

Site ref: POOLE032

SPA RAMSAR SAC WHS AONB NNR SSSI GCRS GSPZ SAM Listed Conser RHPG Green Agri Agri Open Community Emp LNR TPO Ancient SNCI RIGS Heritage LIZ Heritage Contaminat AQMA Flood Flood Flood Flood HSE Firing APSZ **Availability** Build vation belt Grade Grade Grade Space Facilities Areas Wood Zone 1 Zone 2 Zone Zone 3a Landuse Zones Coast 1,2 <u>3</u> <u>Zone</u> Green Orange Green Orange Orange Orange Orange N/A Green Orange Green Green Green Green Green N/A N/A

Recommendation

Consider at stage 2

Appendix 2: Stage 1 - Assessment Report

Site ref: POOLE063

SSSI GCRS GSPZ SAM Listed Conser RHPG Green Agri Agri Open Community Emp LNR TPO Ancient SNCI RIGS Heritage LIZ Heritage Contaminat AQMA Flood F HSE Firing APSZ belt Grade Grade Space Build vation Facilities <u>Areas</u> Wood Coast Assets ed Land Zone 1 Zone 2 Zone Zone 3a Landuse Zones 1,2 Area <u>3</u> 4,5 <u>3b</u> Zone Orange Orange Green WA N/A N/A N/A Green Green Green Green Green Green Green Green N/A N/A N/A N/A Green

Recommendation

Consider at stage 2

Appendix 2: Stage 1 - Assessment Report

Site ref: POOLE123

SPA RAMSAR SAC WHS AONB NNR SSSI GCRS GSPZ SAM Listed Conser RHPG Green Agri Agri Open Community Emp LNR TPO Ancient SNCI RIGS Heritage LIZ Heritage Contaminat AQMA Flood Flood Flood Flood HSE Firing APSZ Availability Grade Grade Grade Space Facilities Areas Wood Coast Assets ed Land Build <u>belt</u> Zone 1 Zone 2 Zone Zone 3a Landuse Zones vation 1,2 Area 3 4,5 Zone 3b Green Green Green N/A N/A N/A N/A Green

Recommendation

Consider at stage 2

Appendix 2: Stage 1 - Assessment Report

Site ref: POOLE165

SPA RAMSAR SAC SSSI GCRS GSPZ SAM Listed Conser RHPG Green Agri <u>Agri</u> <u>Agri</u> Open Community Emp LNR TPO Ancient SNCI RIGS Heritage LIZ Heritage Contaminat AQMA Flood Flood Flood Flood HSE Availability Build vation belt Grade Grade Grade Space **Facilities** <u>Areas</u> Wood Coast <u>Assets</u> ed Land Zone 1 Zone 2 Zone Zone 3a Landuse Zones 1,2 4,5 Zone Green Green Green Green Green Green N/A N/A N/A Green Green Green Green Green Green N/A N/A

Recommendation

| SPA RAMSAR SAC WHS AONB NNR SSSI GCRS GSPZ | SAM Listed Conser RHPG Green Build vation belt | Agri Agri Grade Grade | Agri O Grade S | <u> Open Community En</u> Space <u>Facilities</u> <u>Arc</u> | np LNR eas | TPO Ancient SNCI Wood | RIGS <u>Heritage</u> <u>Coast</u> | LIZ Herita Asse | ge Contaminat A | QMA Flood Zone 1 | Flood Flo | ne Zone 3a | HSE Firing Landuse Zones | APSZ A | wailability |
|---|--|--------------------------|-------------------|---|---------------|--------------------------|--------------------------------------|--------------------|-----------------|---------------------|-----------|------------|--------------------------|--------|-------------|
| | <u>Area</u> | <u>1,2</u> <u>3</u> | <u>4,5</u> | | | | | | | | <u>;</u> | <u>Bb</u> | <u>Zone</u> | | |
| Green | Green Green Green Green | N/A N/A | N/A | N/A N/A N | V/A Green | Green Green Green | Green Green | Green Gree | en Green (| Green Green | N/A M | I/A N/A | Green Green | Green | Green |

Recommendation

Consider at stage 2

Appendix 2: Stage 1 - Assessment Report

Site ref: POOLE181

SPA RAMSAR SAC WHS AONB NNR SSSI GCRS GSPZ SAM Listed Conser RHPG Green Agri Agri Agri Open Community Emp LNR TPO Ancient SNCI RIGS Heritage LIZ Heritage Contaminat AQMA Flood Flood Flood Flood HSE Firing APSZ **Availability** Build vation belt Grade Grade Grade Space Facilities Areas Wood Coast Zone 1 Zone 2 Zone 3a Landuse Zones 1,2 4,5 Zone <u>3</u> Green N/A N/A N/A N/A Green Green Orange Green Green Green Green N/A

Recommendation

Consider at stage 2

Appendix 2: Stage 1 - Assessment Report

Site ref: POOLE182

SSSI GCRS GSPZ SAM Listed Conser RHPG Green Agri Agri Open Community Emp LNR TPO Ancient SNCI RIGS Heritage LIZ Heritage Contaminat AQMA Flood F HSE Firing APSZ Build vation belt Grade Grade Grade Space Facilities Areas Wood Coast <u>Assets</u> ed Land Zone 1 Zone 2 Zone Zone 3a Landuse Zones 1,2 <u>Area</u> 3 4,5 <u>3b</u> Zone N/A N/A Green M/A N/A N/A N/A N/A Green

Recommendation

Consider at stage 2

Appendix 2: Stage 1 - Assessment Report

Site ref: POOLE183

SPA RAMSAR SAC WHS AONB NNR SSSI GCRS GSPZ SAM Listed Conser RHPG Green Agri Agri Open Community Emp LNR TPO Ancient SNCI RIGS Heritage LIZ Heritage Contaminat AQMA Flood Flo HSE Firing APSZ Availability Grade Grade Grade Space Facilities Areas Wood Coast Assets ed Land Zone 1 Zone 2 Zone Zone 3a Landuse Zones Build vation <u>belt</u> 1,2 Area 3 4,5 Zone Orange Orange Green M/A N/A N/A Orange Green N/A Orange Orange Green

Recommendation

Consider at stage 2

Appendix 2: Stage 1 - Assessment Report

Site ref: POOLE214

Open Community Emp LNR TPO Ancient SNCI RIGS Heritage LIZ Heritage Contaminat AQMA Flood Flood Flood Flood SPA RAMSAR SAC SSSI GCRS GSPZ SAM Listed Conser RHPG Green Agri <u>Agri</u> Agri HSE Build vation belt Grade Grade Space **Facilities** <u>Areas</u> Wood Coast <u>Assets</u> Zone 1 Zone 2 Zone Zone 3a Landuse Zones 1,2 4,5 Zone Green Green Green Green Green Green Green M/A N/A N/A N/A N/A Green Green Green Green Green Green Green Green N/A N/A N/A

Recommendation

| <u>SPA</u> <u>F</u> | RAMSAR SAC | WHS | AONB NN | SSSI | GCRS | GSPZ | SAM L | <u>_isted</u> Con | <u>er RHPC</u> | G Green | <u>Agri</u> | Agri | <u>Agri</u> | Open | Community | <u>Emp</u> | LNR | TPO Ancient SNC | RIGS | <u>Heritage</u> | LIZ | <u>Heritage</u> | Contaminat | | | | | | | <u>Availability</u> |
|---------------------|------------|-----|---------|------|-------------|------|-------|-------------------|----------------|-------------|-------------|-------|-------------|-------|-------------------|--------------|-----|-----------------|------|-----------------|-----|-----------------|------------|--------|--------|----------|---------|---------|-------|---------------------|
| | | | | | | | | Build vatid | <u>n</u> | <u>belt</u> | Grade | Grade | Grade | Space | <u>Facilities</u> | <u>Areas</u> | | <u>Wood</u> | | <u>Coast</u> | | <u>Assets</u> | ed Land | Zone 1 | Zone 2 | Zone | Zone 3a | Landuse | Zones | |
| | | | | | | | | Arc | <u>∗</u> a | | 12 | 3 | 4.5 | | | | | | | | | | | | | 3h | | Zone | | |
| | | | | | | | | | _ | | | _ | ,- | | | | | | | | | | | | | <u> </u> | | | | |

Recommendation

Consider at stage 2

Appendix 2: Stage 1 - Assessment Report

Site ref: POOLE216

| <u>SPA RAMSAR SAC WHS AONB NNR SSSI GCRS GSPZ SAM</u> | <u>Listed Conser RHPG Green Agri</u> <u>Build vation belt Grade</u> | Agri Agri Open Community Emp LNI Grade Grade Space Facilities Areas | | Heritage Contaminat AQMA Flood Flood Flood Assets ed Land Zone 1 Zone 2 Zone 2 | ood Flood HSE Firing APSZ Availability one Zone 3a Landuse Zones |
|---|--|---|----------------------------------|--|--|
| | <u>Area</u> <u>1,2</u> | <u>3</u> <u>4,5</u> | | 3 | <u>Zone</u> |
| Green Green Green Green Green Green Green Green Green | Green Green Green Orange N/A | N/A Orange N/A N/A N/A Gree | en Green Green Green Green Green | Green Green Green N/A M | V/A N/A Green Green Green Green |

Recommendation

Consider at stage 2

Appendix 2: Stage 1 - Assessment Report

Site ref: POOLE217

| <u>s</u> | SPA E | AMSAR | SAC | <u>whs</u> | <u>AONB</u> | <u>NNR</u> | <u>SSSI</u> | GCRS | <u>GSPZ</u> | SAM | <u>Listed</u> <u>Build</u> | Conser vation | RHPG | Green belt | Agri Grade | <u>Agri</u> Grade | Agri Grade | Open Space | Community Facilities | Emp Areas | <u>LNR</u> | <u>TPO</u> | Ancient S Wood | NCI RIGS | Heritage Coast | <u>LIZ</u> | Heritage Assets | Contaminat | AQMA | Flood Zone 1 | Flood Zone 2 | Flood Zone | Flood Zone 3a | HSE Landuse | Firing APSZ Zones | Availability |
|----------|-------|-------|--------|------------|-------------|------------|-------------|-------|-------------|-------|-------------------------------|------------------|-------|---------------|---------------|----------------------|---------------|---------------|-------------------------|--------------|------------|------------|-------------------|--------------------------|-------------------|------------|--------------------|------------|-------|-----------------|-----------------|---------------|------------------|----------------|----------------------|--------------|
| | | | | | | | | | | | | <u>Area</u> | | | <u>1,2</u> | <u>3</u> | <u>4,5</u> | | | | | | | | | | | | | | | <u>3b</u> | | Zone | | |
| G | reen | Green | Orange | Green | Green | Green | Green | Green | Green | Green | Green | Green | Green | Orange | N/A | N/A | Orange | N/A | N/A | N/A | Green | Green | Green Or | ange <mark>Gree</mark> r | Green | Green | Green | Green | Green | N/A | N/A | N/A | N/A | Green | Green Green | Green |

Recommendation

| Site ref | Site name | | Se | ettlemer | nt | |
|--|--|---|----------------------------------|------------------------|-----------------------------------|----|
| POOLE123 | Land at Former Community Centre Sit | te | | oole | | |
| Site address | | | | | | |
| 122-124 Turlin Road | | | | | | |
| demolished leaving hard star | edge of a 1970's housing estate at Tur nding including former car parking area screen to the large open flat expanse of |). The northern and wes | tern sides are d | defined by | y a loose belt of tree | s |
| | | | | | | |
| Source: current unau | | ✓ Source: pu | blic owned ia | and | | |
| Source: current auth | | у | | | | |
| ☐ Source: privately pro | omoted Source: other | | | | | |
| Planning history | | | | | | |
| There is no planning history. | | | | | | |
| | | | | | | |
| Policy constraints | | | | | | |
| community premises is restri | of a SPA, SAC, Ramsar and SSSI. The icted by Core Strategy policy PCS25. It delivered or whether there is a need for | However, there is curren | | | | r |
| Availability | | | | | | |
| • | ough Council and was previously used | as a community centre. | | | | |
| | | | | | | |
| Topography | | | | | | |
| The site is flat. | | | | | | |
| A H- III In the normal and | ("\) OD(m) | D'ahaal | Ob | | D .= -1 | |
| Accessibility to services | | - | Shop | | Bus stop | 77 |
| | 2006 | 82 | | 1181 | | 77 |
| Site Access | | | | | | |
| Adequate or good access. | | | | | | |
| Safety | | | | | | |
| Not affected by safety issues | | | | | | |
| | | | | | | |
| Summary of physical co | | | | | | |
| The site is contaminated and | d the land would need remedial work. | | | | | |
| Green Belt assessment | | | | | | |
| Not in Green Belt | | | | | | |
| Landscape assessment | | | | | | |
| No unacceptable impact on la No significant landscape issu to provide a more robust scre | | es that will need to be re | moved in the fu | uture (the | ere is scope for some | Э |
| | | | | | | |
| Ecology assessment | | | | | | |
| Impact capable of mitigation | | | | | | |
| designated heathland could of than 400m from heathland, the | of a SPA, SAC, Ramsar and SSSI. The override need for development in this lothen effects of development on the near the to wildlife is unlikely to be an overriding Harbour. | ocation; site at about 400 by Poole Harbour SSSI |)m from Ham Co / SPA / Ramsaı | common S r site wou | SSSI etc.; if more uld need to be | |

Historic assessment

No unacceptable impact on historic environment

Noise

Not affected by noise issues - Noise exposure category A

Residential amenity/nuisance - impact of site on adjoining uses

Potential impact of site on adjacent uses capable of mitigation

Residential amenity/nuisance - impact of adjoining uses

Unlikely impact on site from adjacent uses

Summary of potential impacts

The site is on the edge of a local authority housing estate, although there is only adjacent one residential property. A Gypsy and Traveller site may impact on this property. The site is in close proximity of a SPA, SAC, Ramsar and SSSI.

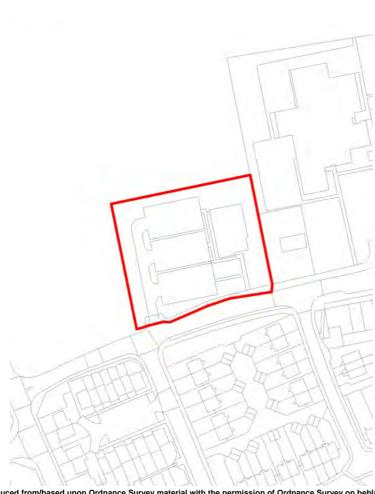
Achievability

Site constraints capable of mitigation but extent and costs unclear

The site is contaminated so any development will require remedial works, but the cost of this work is unknown at present.

Conclusion

The site was previously used as a community centre. The loss of community premises is restricted by Core Strategy policy PCS25. However, there is currently no clear evidence at this stage as to whether replacement facilities will be delivered or whether there is a need for the use in this location. Further work would be required regarding the need for a community centre in this area. If policy PCS25 criteria can be met, then the site is deemed suitable for Gypsy and Traveller use. There is a possible impact on an adjacent residential property, which is capable of mitigation. The site is in close proximity of a SPA, SAC, Ramsar and SSSI, and the impact from this location may need to be assessed further. Remedial work to clear contamination on site would be required, the cost of which is currently unclear.



| Potential yield | | | | | | | |
|-----------------|---|--|--|--|--|--|--|
| 2013-18 | 4 | | | | | | |
| 2018-23 | 0 | | | | | | |
| 2023-28 | 0 | | | | | | |

Reproduced from/based upon Ordnance Survey material with the permission of Ordnance Survey on behlaf of the Controller of Her Majesty's Stationery Office © Crown copyright. Unauthorised reproduction infringes Crown copyright and may lead to prosecution or civil proceedings. ©Dorset County Council. 100019790. 2011

| Site ref | Site name | | Settleme | nt |
|---|---|---------------------------|---------------------------|-------------------------|
| POOLE178 | Lodge Hill | | Poole | TIL . |
| Site address | | | | |
| Canford Heath Road | | | | |
| | | | | |
| Description of site | ===ial Cahaal and related grounds and | - building bouging a cw | | |
| setting provided by extensive | pecial School and related grounds and e mature trees. Housing lies to the north rundary. The western edge is mainly def | h and east, and south of | the tree lined B3074 Ca | anford Heath Road |
| Source: current unau | uthorised | Source: ni | ıblic owned land | |
| Source: current unau | | = | DIIC OWNED IAND | |
| Source: privately pro | | · y | | |
| | moteu oource. ourci | | | |
| Planning history The site is not allocated for a | educational use in the Local Plan. Ident | titied in work completed | for Site Specific Allocat | tiona: antions include: |
| housing, community use/faci | ility, education, nursing/car homes, Suit 09.1999) - erect a new science and tecl | table Alternative Natural | Greenspace (SANG). | No of units/density - |
| Policy constraints | | | | |
| Strategy policy PCS25. How | Idult learning centre which moved to a favever, there is currently no clear evident more school places in the location. | | | |
| Availability | | | | |
| The site is still partially in use | e as storage space for the adjoining Mo | ontacute School. | | |
| <u> </u> | | | | |
| Topography This is a level site | | | | |
| This is a level site. | | , | | |
| Accessibility to services | | Primary school | Shop | Bus stop |
| | 656 | 1327 | 1030 | 207 |
| Site Access | | | | |
| Adequate or good access. | | | | |
| Safety | | | | |
| Not affected by safety issues | ; | | | |
| Summary of physical co | onstraints | | | |
| There are no known physical | | | | |
| Green Belt assessment | | | | |
| Not in Green Belt | | | | |
| Landscape assessment | | | | |
| No unacceptable impact on la | andscape | | | |
| Ecology assessment | | | | |
| | ecology, protected species or habitat | | | |
| Sustainability Appraisal of Si | ite Specific Allocations - 52/2003 Wood onmental habitat in conjunction with fut | | ual. Significant tree cov | er presents |
| | | | | |

Historic assessment

No unacceptable impact on historic environment

Noise

Not affected by noise issues - Noise exposure category A

Residential amenity/nuisance - impact of site on adjoining uses

Unlikely impact of site on adjacent uses

Residential amenity/nuisance - impact of adjoining uses

Unlikely impact on site from adjacent uses

Summary of potential impacts

The site has significant tree cover which should be protected within any scheme. There are no other known potential impacts related to this site.

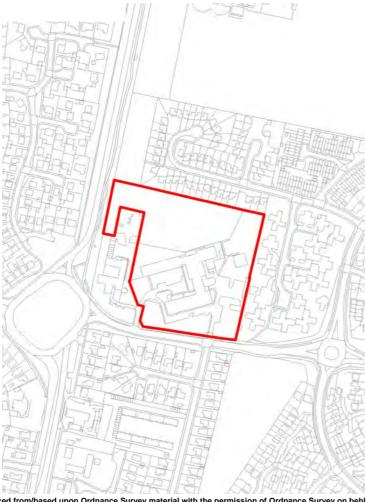
Achievability

No abnormal site constraints needing to be overcome

The site is Council owned and partially used for education. If there are no other essential educational need for the site, then the site (or part of the site) is achievable for Gypsy and Traveller use.

Conclusion

The site was previously used as an adult learning centre. The loss of community premises is restricted by Core Strategy policy PCS25. The facility has moved to another location, however there is currently no clear evidence at this stage to whether there is a need for other community uses in this location. Further work would be required regarding the need for community uses in this area. If policy PCS25 criteria can be met, then the site (or part of the site) is deemed suitable for Gypsy and Traveller use. With intensification of the site, both community facilities, school facilities and Gypsy and Traveller uses could potentially be delivered on this large site. There is significant tree cover which should be protected within any scheme. There are no other known potential impacts or constraints related to this site. The site is also achievable.



| Potential yield | | | | | | | |
|-----------------|----|--|--|--|--|--|--|
| 2013-18 | 0 | | | | | | |
| 2018-23 | 15 | | | | | | |
| 2023-28 | 0 | | | | | | |

Reproduced from/based upon Ordnance Survey material with the permission of Ordnance Survey on behlaf of the Controller of Her Majesty's Stationery Office © Crown copyright. Unauthorised reproduction infringes Crown copyright and may lead to prosecution or civil proceedings. ©Dorset County Council. 100019790. 2011

| Site ref | Site name | | Settleme | ant . |
|---|---|---|---|--------------------------------------|
| POOLE181 | Branksome Triangle | | Poole | ent |
| | Diametric Hangle | | 1 00.0 | |
| Site address Bourne Valley Road | | | | |
| <u> </u> | | | | |
| Description of site | L. Charles and Making Co. | and a laterant (CNI) | ON to the condition of another | |
| third of the southern part of the enclosed on all its boundarie | and which includes a Site of Nature Conhe site. The remainder of the site is used is either by existing or former railway lineard as it rises in level and is narrow. It | sed for car parking and ones. It is an awkward sit | overgrown areas to the rate with unkempt bounda | north. The site is ries. Access from |
| ☐ Source: current unau | uthorised | ✓ Source: pu | ıblic owned land | |
| ☐ Source: current auth | | - | | |
| Source: privately pro | | | | |
| park of a park and ride scher housing, affordable housing, units/density - notional 12. Policy constraints Approximately a third of the s | newal of temporary planning permission me for Liverpool and Victoria staff - Gra student accommodation, employment site, to the south and eastern edge, is a | anted. Site Specific Allo uses, nursing/care hom | cation work - options ide e, park and ride facility. | entified include Number of |
| Conservation Interest. | | | | |
| Availability | | | | |
| | ough of Poole Council. It is currently usends 31 October 2014. If the site was unned for. | | | |
| Topography | | | | |
| Level within site but raised si | ignificantly above development to west | and east; level with rail | way to south. | |
| Accessibility to services | s (by car): GP surgery (m) | Primary school 1587 | Shop 630 | Bus stop 362 |
| Site Access | | | | |
| Adequate or good access. | | <u></u> | | |
| Safety | | | | |
| Not affected by safety issues | ; | | | |
| Summary of physical co | onstraints | | | |
| | nay also need to be considered, as hist | orical use may have be | en related to the railway | or other polluting |
| Green Belt assessment | | | | |
| Not in Green Belt | | | | |
| Landscape assessment | | | | |
| | andscape able for accommodating Gypsy and Tra e safeguarded and care should be take | | | |
| Ecology assessment | | | | |
| Impact capable of mitigation | | | | |
| contaminated with Japanese Conservation Interest for san | k identified issues relation to environme Knotweed. Approximately a third of th ad lizard. The county ecologist says: Co nt in this location. The site is not within | e site, to the south and onstraint of proximity to | eastern edge, is a Site e European designated he | of Nature |

Historic assessment

No unacceptable impact on historic environment

Noise

Likely to be affected by noise pollution but this is capable of mitigation - Noise exposure category B

Residential amenity/nuisance - impact of site on adjoining uses

Unlikely impact of site on adjacent uses

Residential amenity/nuisance - impact of adjoining uses

Unlikely impact on site from adjacent uses

Summary of potential impacts

Potential impact of uses on areas of SNCI within site on sand lizards and site is contaminated with Japanese Knotweed. Noise may also be an issue here as the site is located in the gap between two rail lines.

Achievability

No abnormal site constraints needing to be overcome

Conclusion

Parts of the site are SNCI protecting sand lizards, but with mitigation the remaining parts of the site are deemed suitable for Gypsy and Traveller use. It is currently used as a temporary Park and Ride site for employees of Liverpool Victoria. The current lease ends 31 October 2014. If the site was used by Gypsy and Travellers then alternative parking for Liverpool Victoria would have to be planned for. Noise and potential for contamination may also be an issue here as the site is located in the gap between two rail lines. There are no abnormal site constraints and the site does not have any hope value for more profitable uses.



| Potential yield | | | | | | | |
|-----------------|--|--|--|--|--|--|--|
| 0 | | | | | | | |
| 16 | | | | | | | |
| 0 | | | | | | | |
| | | | | | | | |

Reproduced from/based upon Ordnance Survey material with the permission of Ordnance Survey on behlaf of the Controller of Her Majesty's Stationery Office © Crown copyright. Unauthorised reproduction infringes Crown copyright and may lead to prosecution or civil proceedings. ©Dorset County Council. 100019790. 2011

| Site ref | Site name | Settlement | Reason for rejection |
|----------|----------------------------|------------|---|
| POOLE001 | Land south of Magna Road | Poole | The site would have an unacceptable impact on the landscape character and the purposes of the Green Belt. |
| POOLE002 | Land at Yarrow Road | Poole | The site is adjacent, and therefore within 400 metres of, a designated heathland habitat (SAC, SPA and SSSI). |
| POOLE006 | Longmeadow Lane | Poole | The site is directly adjacent, and provides an entrance to, a heathland area designated as SAC, SSSI, Ramsar and SPA. |
| POOLE007 | Land south of Magna Road | Poole | The site is not available for Gypsy and Traveller use. |
| POOLE009 | Park & Ride site | Poole | The site is allocated for Park and Ride in the Local Plan and identified to be allocated within the Site Specific Allocations and Development Management DPD. It is also within the Green Belt and therefore special circumstances would be required to justify allocation. |
| POOLE011 | Land north of Willett Road | Poole | The site would have an unacceptable impact on landscape character, the purposes of the Green belt and on Ashington Conservation Area. |
| POOLE012 | Beach Road Car Park | Poole | The site would have an unacceptable impact within a Conservation Area. |
| POOLE013 | Darby's Lane North | Poole | Development of this site would have a harmful affect on the character of the area and visual amenity. |
| - | | | |

| Site ref | Site name | Settlement | Reason for rejection |
|----------|---|------------|---|
| POOLE015 | Land off West Quay Road | Poole | This site is likely to be detrimental to the setting of adjacent Listed Buildings. |
| POOLE018 | Yarrow Close | Poole | This is an existing Gypsy and Traveller site and there is no potential for expansion or intensification of the site. |
| POOLE025 | Four fields stretching north from Upton Road to Northmead Drive | Poole | The site would have an unacceptable impact on the purposes of the Green Belt. |
| POOLE032 | Land to the South of Queen Anne Drive and east of Arrowsmith Road | Poole | The site would have an unacceptable impact on the landscape character and purposes of the Green Belt. |
| POOLE063 | Poole Stadium Lorry Park | Poole | The western part of the site is allocated as a Coach and Lorry Park. The whole site is well used by HGV lorries and coaches, and therefore not available for Gypsy and Traveller use. |
| POOLE165 | Car Park | Poole | The site is not available for Gypsy and Traveller use. |
| POOLE182 | Penn Hill Public Car Park | Poole | The site would have an unacceptable impact on Branksome Park Conservation Area. |
| POOLE183 | Former Power Station Site | Poole | The site is not available for Gypsy and Traveller use. |
| - | | | |

| Site ref | Site name | Settlement | Reason for rejection |
|----------|--------------------------|------------|---|
| POOLE214 | Ex school site | Poole | The site is within 400m of a SPA and Ramsar. Land sold to David Wilson Homes (subject to contract as at 20.12.10), therefore the site is not available. |
| POOLE215 | Site at Willett Road | Poole | The site would have an unacceptable impact on the landscape character, Conservation Area and the purposes of the Green Belt. |
| POOLE216 | Land at Ashington Lane | Poole | The site would have an unacceptable impact on the landscape character, Conservation Area and the purposes of the Green Belt. |
| POOLE217 | Land at Merley Park Road | Poole | The site would have an unacceptable impact on the landscape character and the purposes of the Green Belt. |

Appendix 5: Stage 2 - Sites for possible further investigation

There are no Green Belt sites for possible further investigation.

