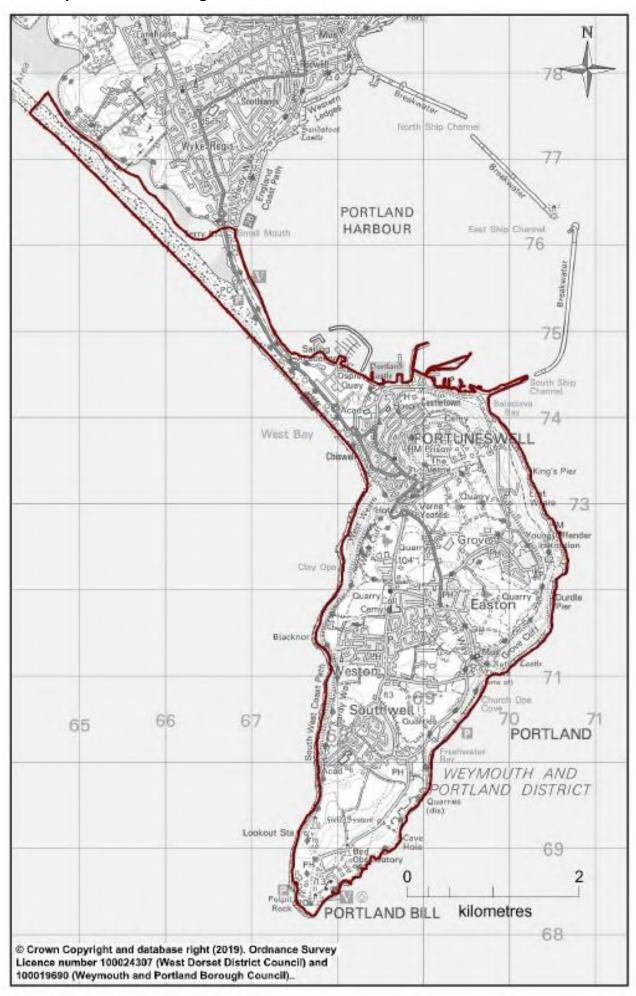
# Portland Neighbourhood Plan

**Policy Maps** 

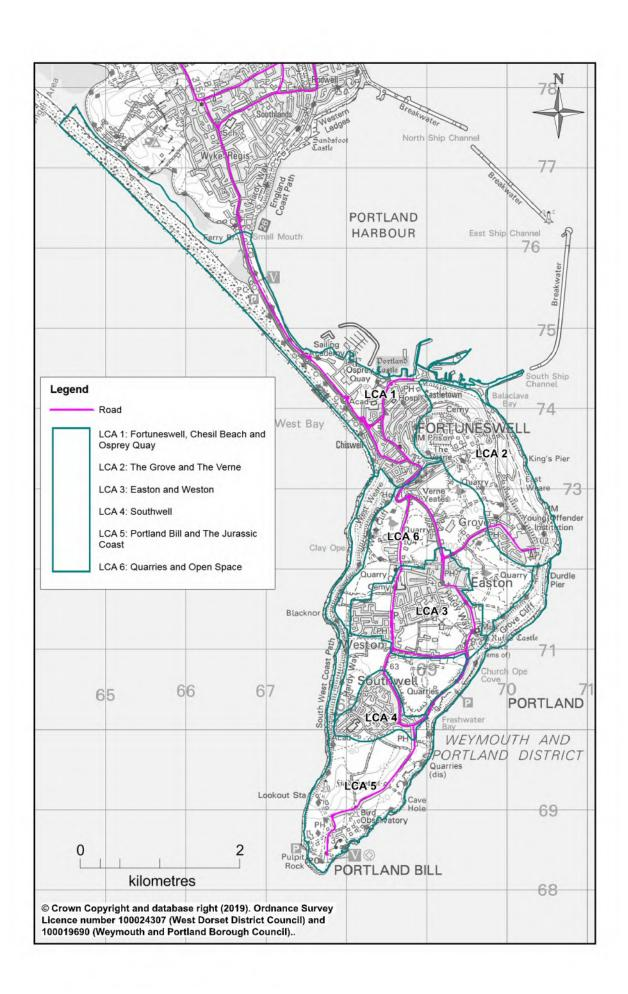
Referendum Version

Sections	Map No
Introduction and Background	-
Portland Neighbourhood Plan Area	1
Character Areas	2
Minerals Consultation Area	3
Designated Ecological Areas	4
Designated Geological Areas	5
Policy Number and Policy Name	
Environment	
Port/ENO Protection of European Sites	4
Port/EN1 Prevention of Flooding and Erosion	6
Port/EN2 Renewable Energy Development	
Port/EN3 The Portland Quarries Nature Park	7
Port/EN4 Local Heritage Assets	
Port/EN5 Historic Piers	
Port/EN6 Defined Development Boundaries	8
Port/EN7 Design and Character	2
Port/EN8 The Verne	9 and 9a
Port/EN9 Public Realm Improvements	
Business and Employment	
Port/BE1 Protecting Existing Business Sites and Premises	10 and 10a-10d
Port/BE2 Up-grading of Existing Employment Sites and Premises	
Port/BE3 New Employment Premises	
Port/BE4 New Business Centres	
Port/BE5 Facilitating Home Working	
Port/BE6 The Northern Arc	11
Housing	
Port/HS1 Housing Mix	
Port/HS2 Affordable Housing Assets	
TOTYTISE ATTORNISE TIOUSING ASSETS	
Transport	
Port/TR1 Improving Public Transport Links	
Port/TR2 Improving the Transport Infrastructure	
Port/TR3 Reducing Parking Problems	
Port/TR4 Increasing Travel Links	
Shopping and Services	
Port/SS1 Reinforcing Local and Neighbourhood Centres	12 and 12a – 12d
Community Recreation	
Port/CR1 Protecting Recreation Spaces	13
Port/CR2 Local Green Space	14 and 14a – 14d
Port/CR3 Allotments	
Port/CR4 Sites of Open Space Value	
Port/CR5 New Community Facilities	
Port/CR6 Community and Visitor Events	
Sustainable Tourism	
Port/ST1 Sustainable Tourism Development	<u> </u>
Port/ST2 Beach Huts	15 and 15a
Port/ST3 Tourist Trails	16
Port/ST4 Marine Berths for Tourists	10

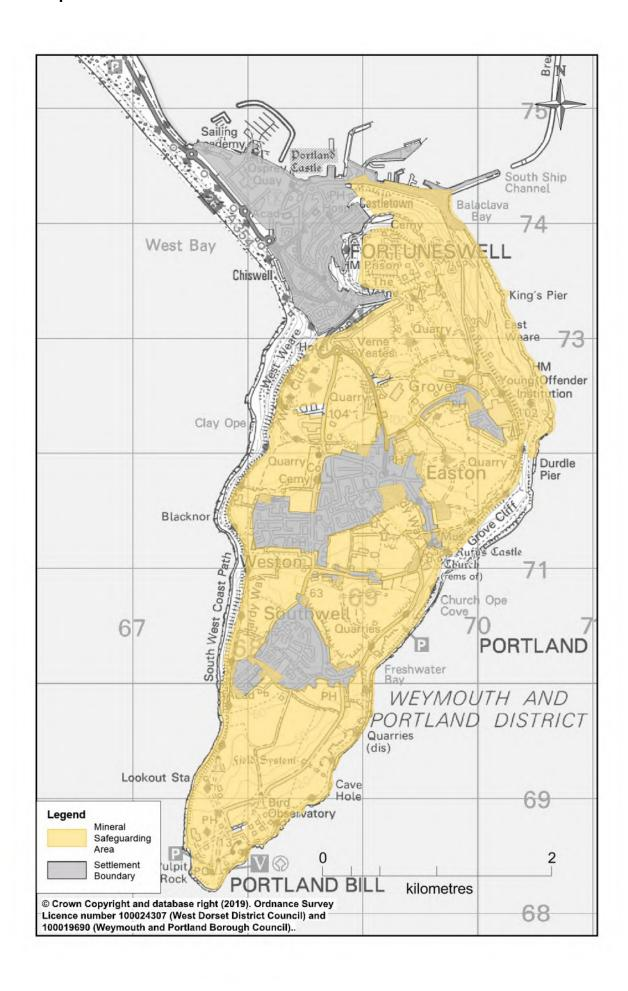
Map 1- Portland Neighbourhood Plan Area



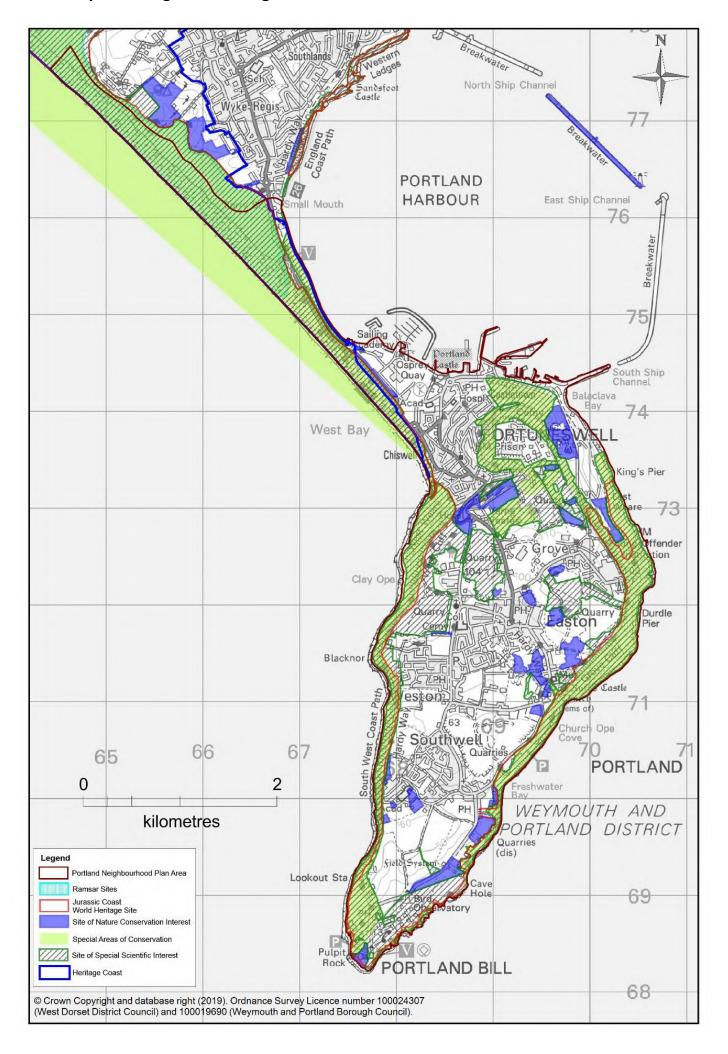
### Map 2—The Six Character Areas of Portland



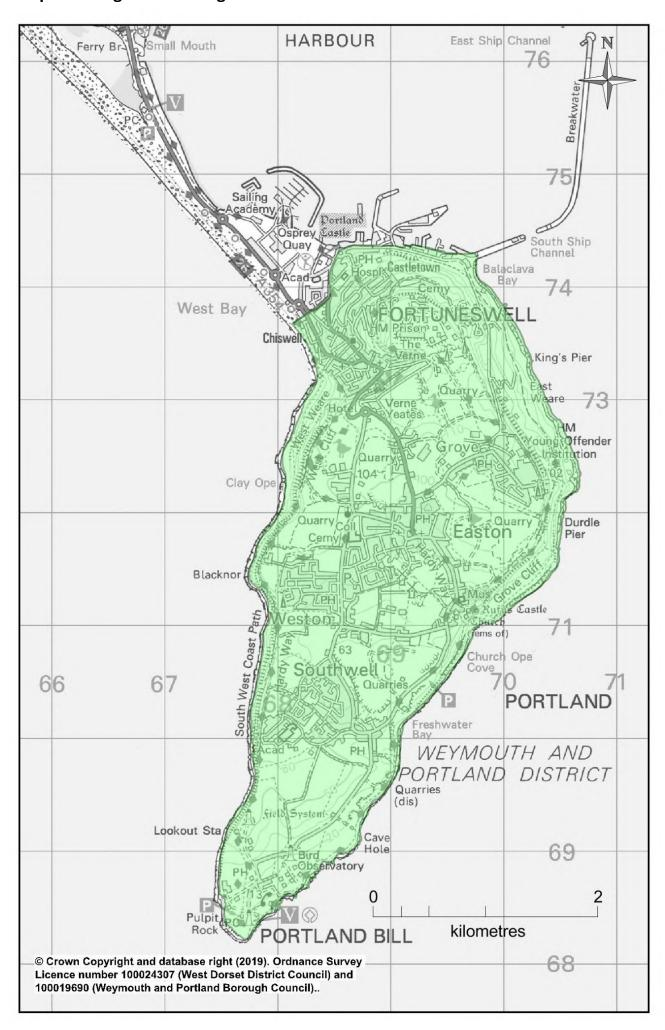
### Map 3—Portland Mineral Consultation Area



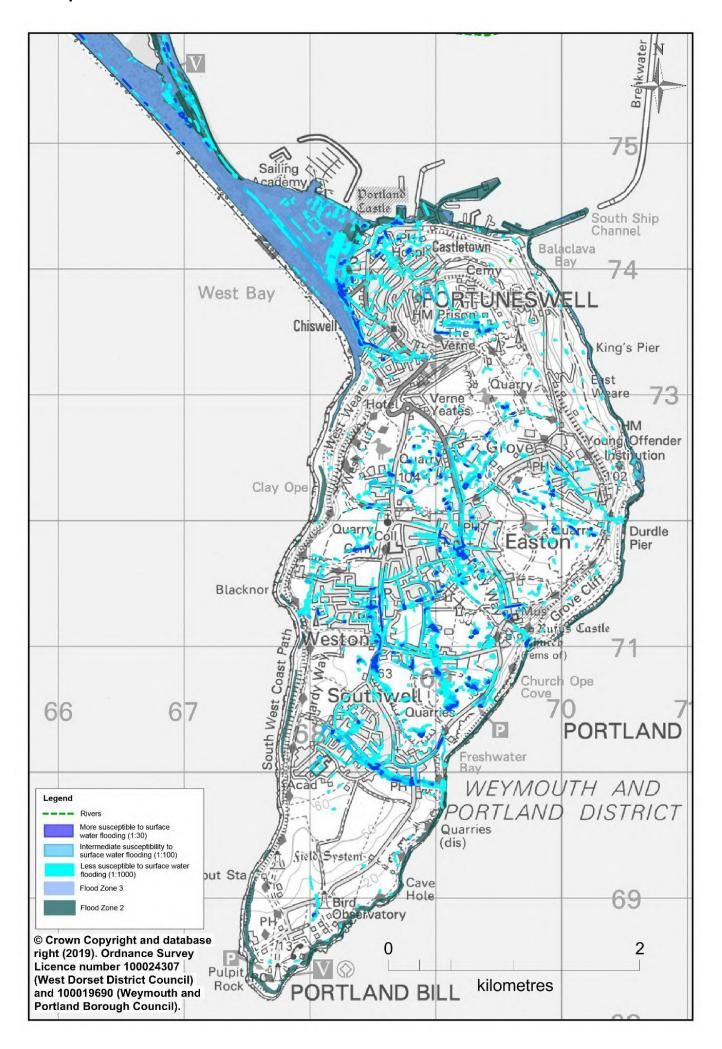
Map 4—Designated Ecological Areas of Portland



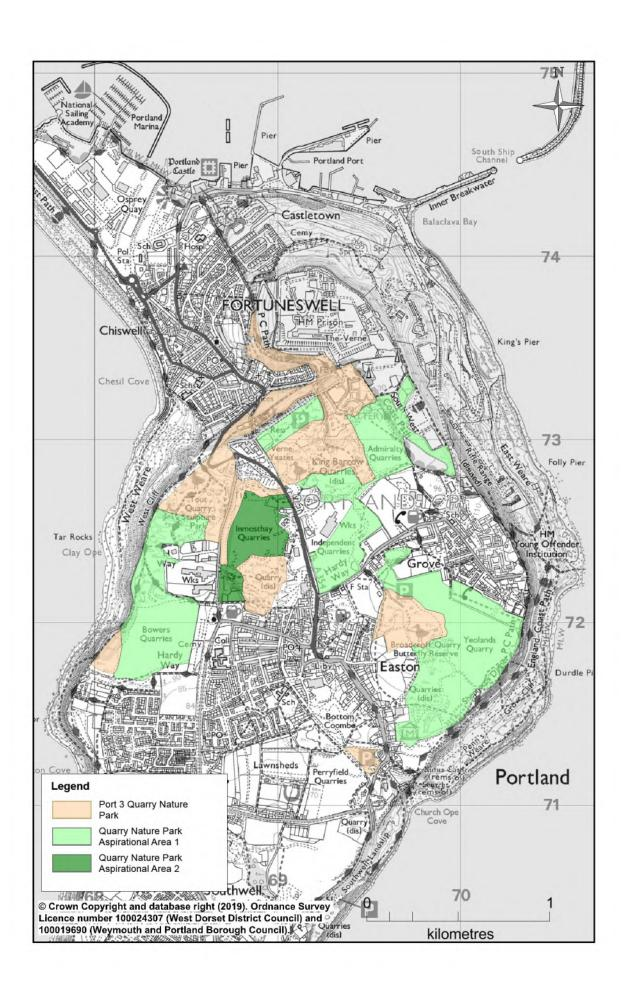
Map 5—Designated Geological Areas on Portland



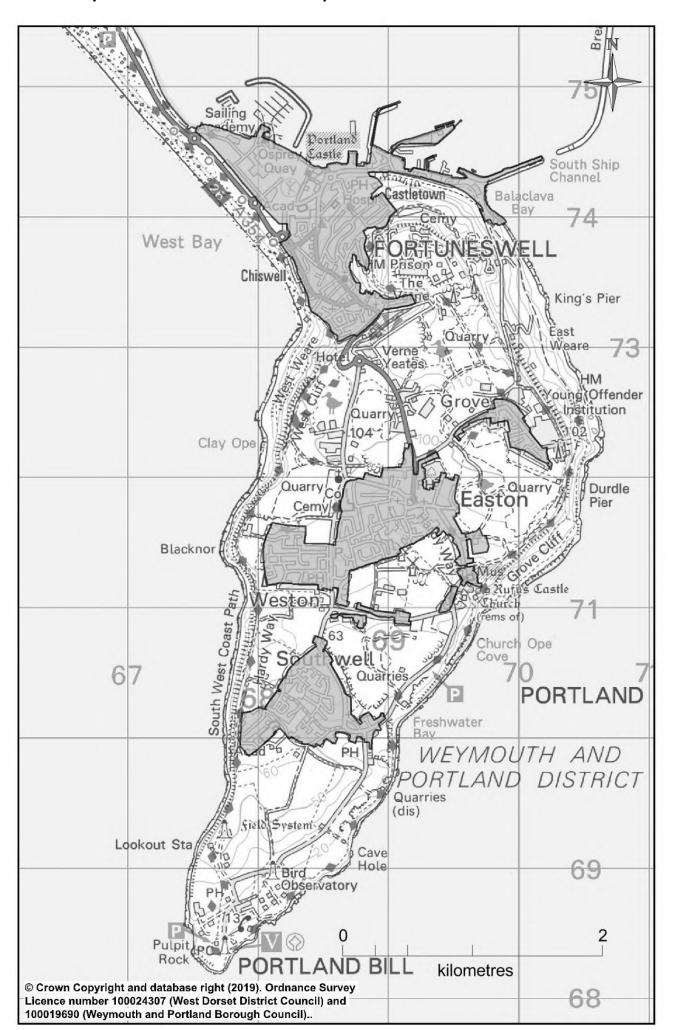
Map 6— Portland Flood Zones and Areas



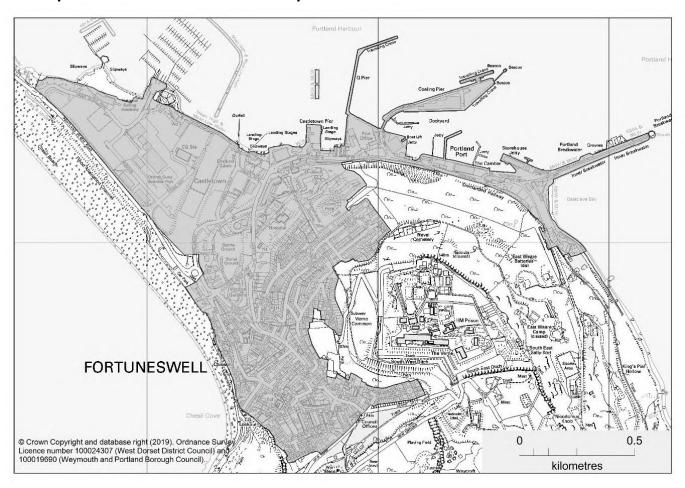
#### Map 7—Portland Quarries Nature Park



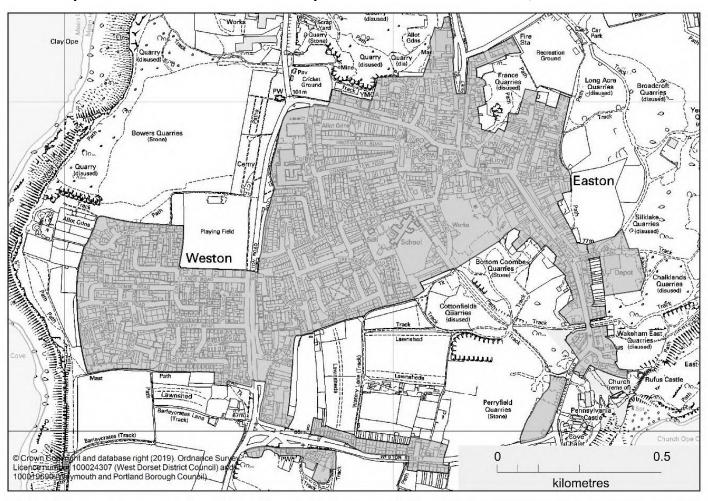
Map 8—Portland Defined Development Boundaries



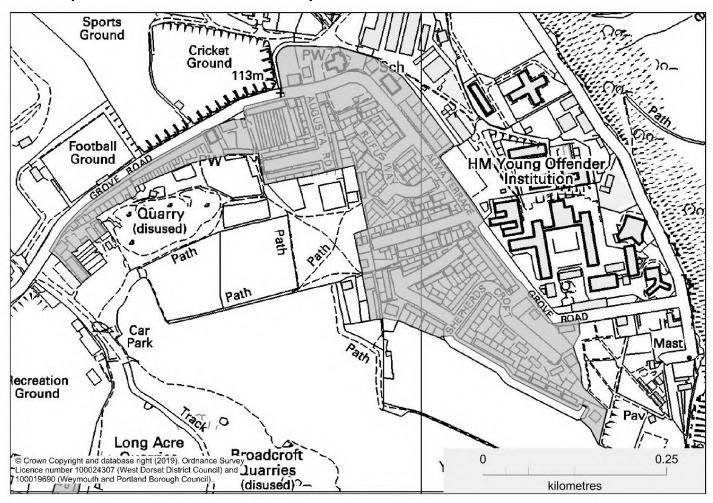
Map 8a—Portland Defined Development Boundaries—Underhill



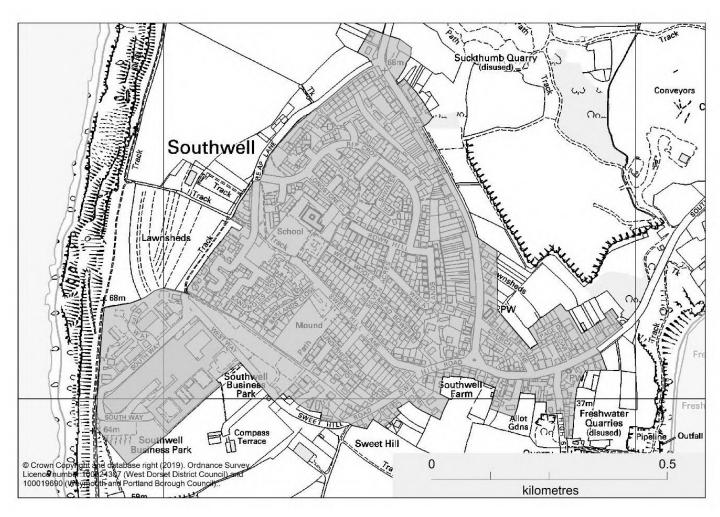
Map 8b—Portland Defined Development Boundaries—Easton / Weston



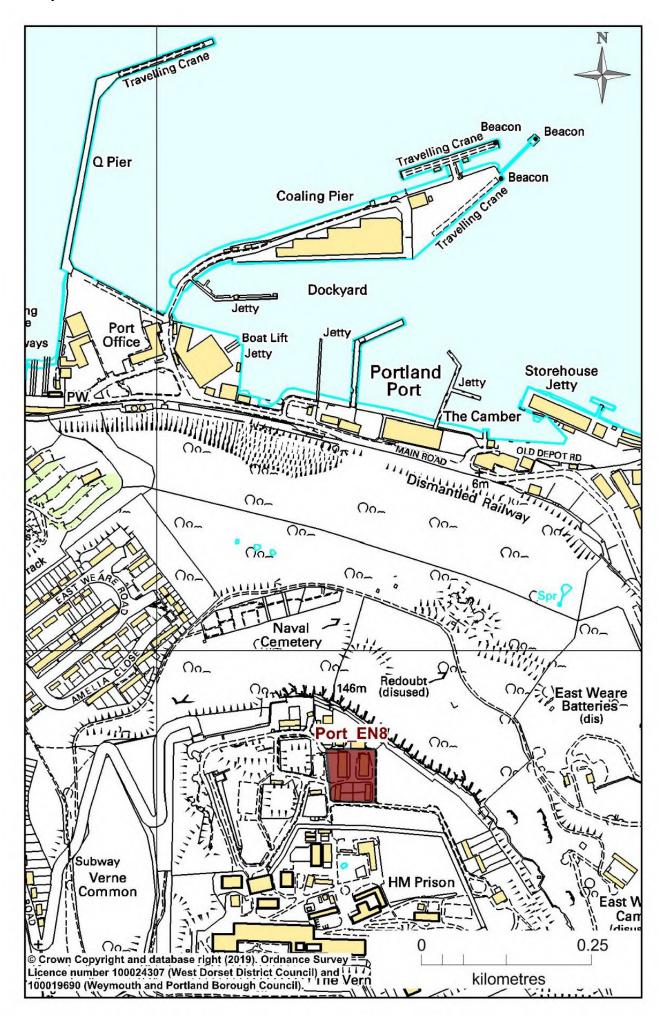
Map 8c—Portland Defined Development Boundaries—Grove



Map 8d—Portland Defined Development Boundaries—Southwell



Map 9— The Verne Portland—Context



## Map 9a— The Verne Portland—Detail

