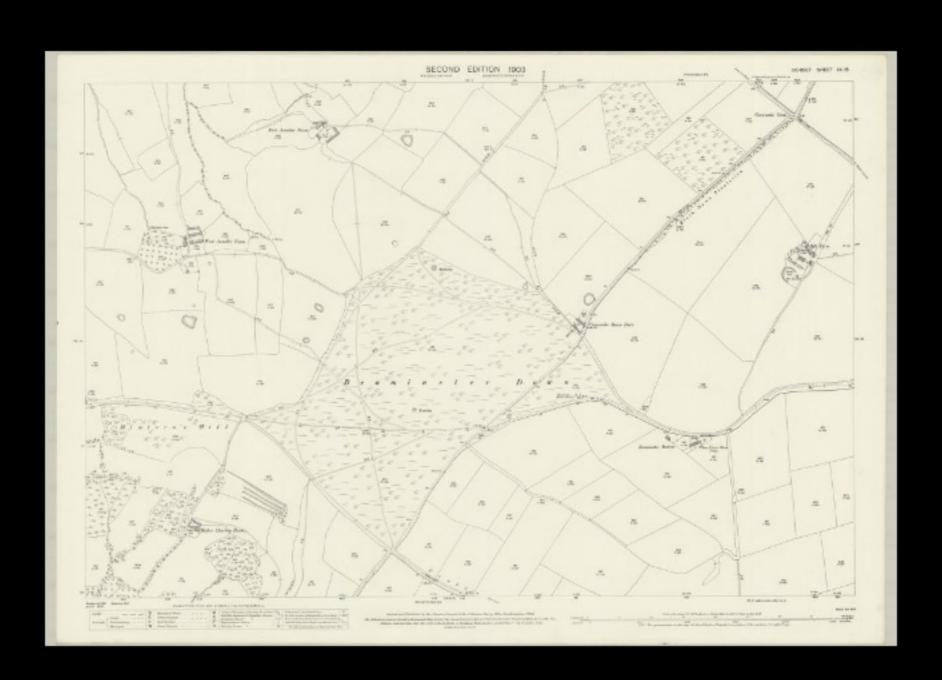
Appendix 21

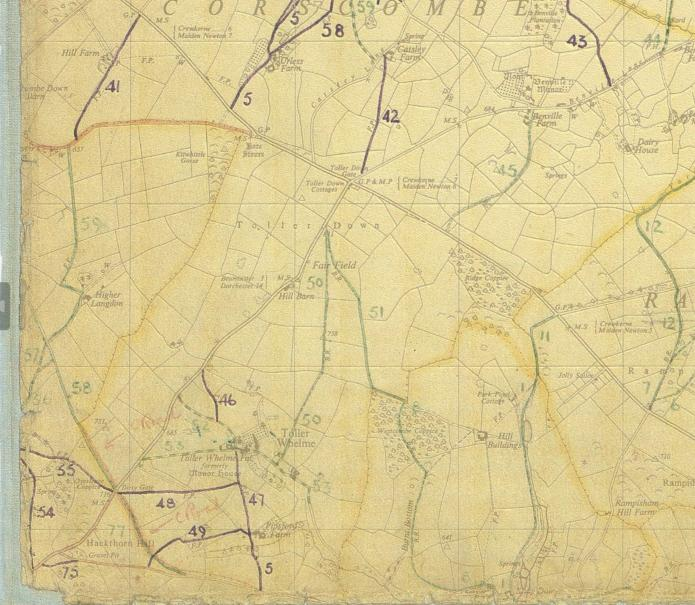
Attachment B

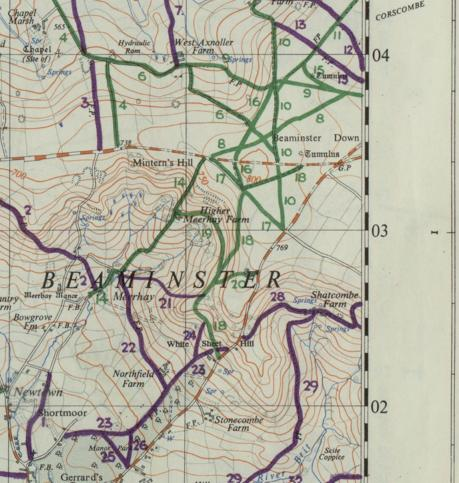
Copies of the documents referred to and analysed in Annex 5 to Dorset CC's Statement of Case of which copies / extracts were not provided in that Annex.

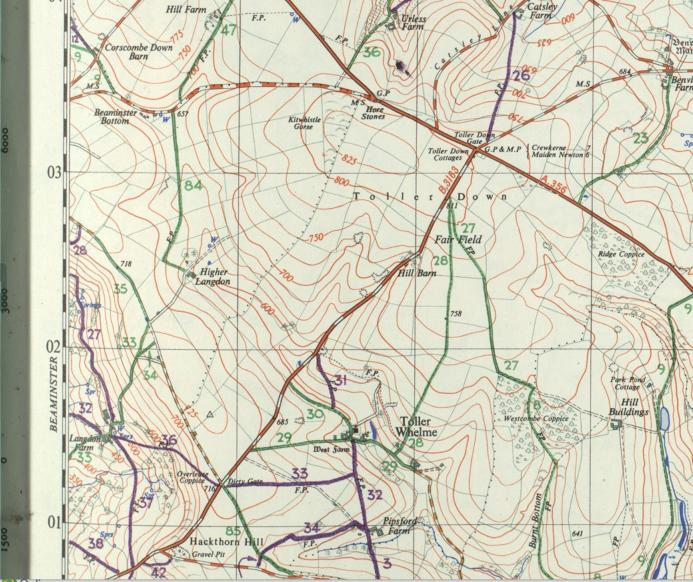




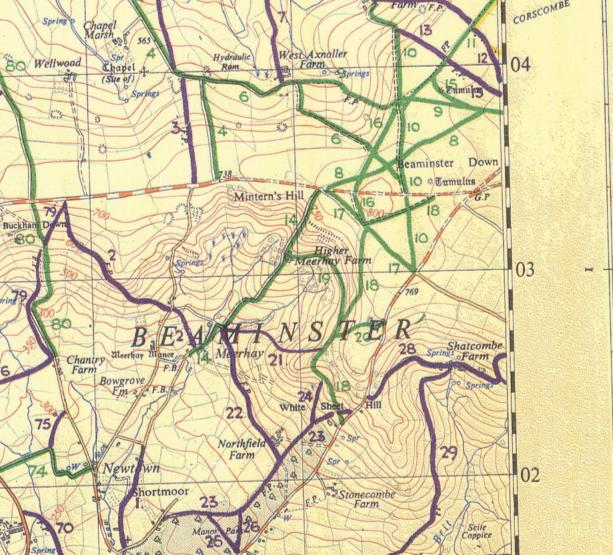
Dennie Dern Barn



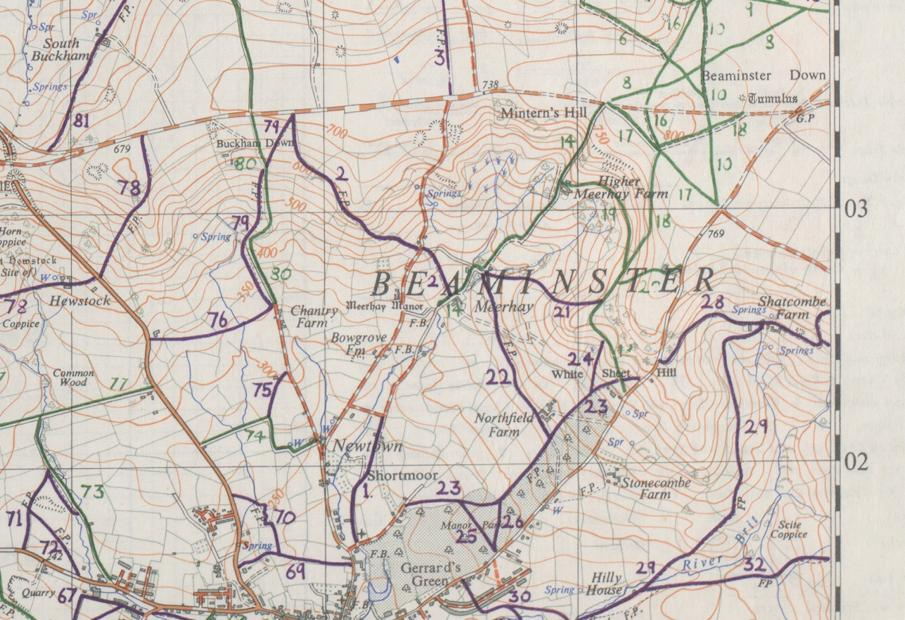


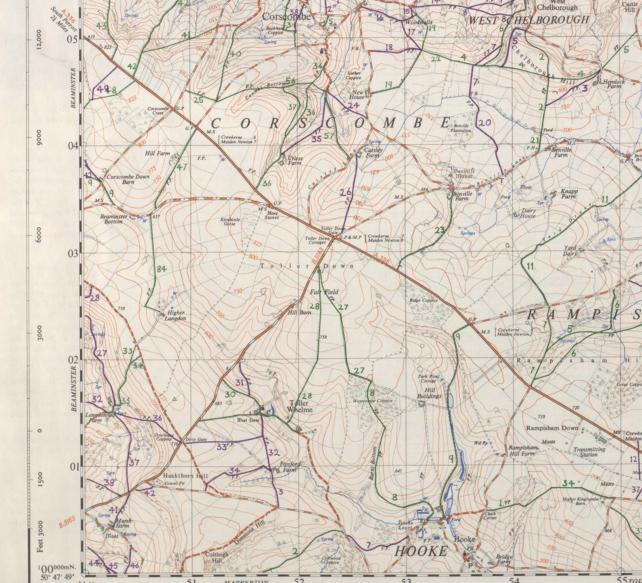


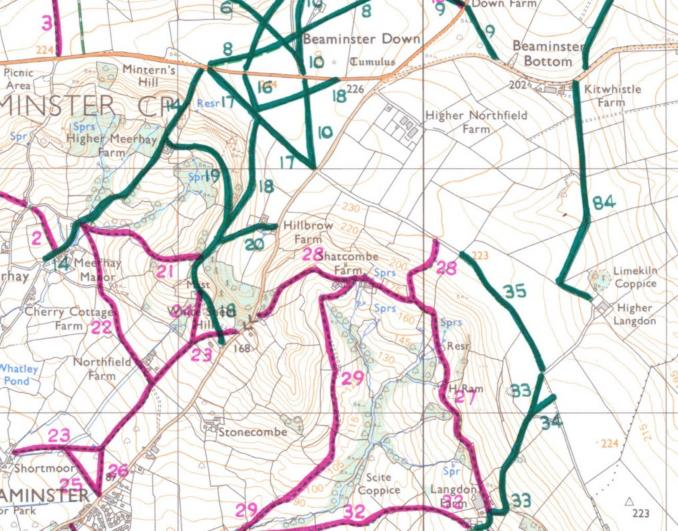








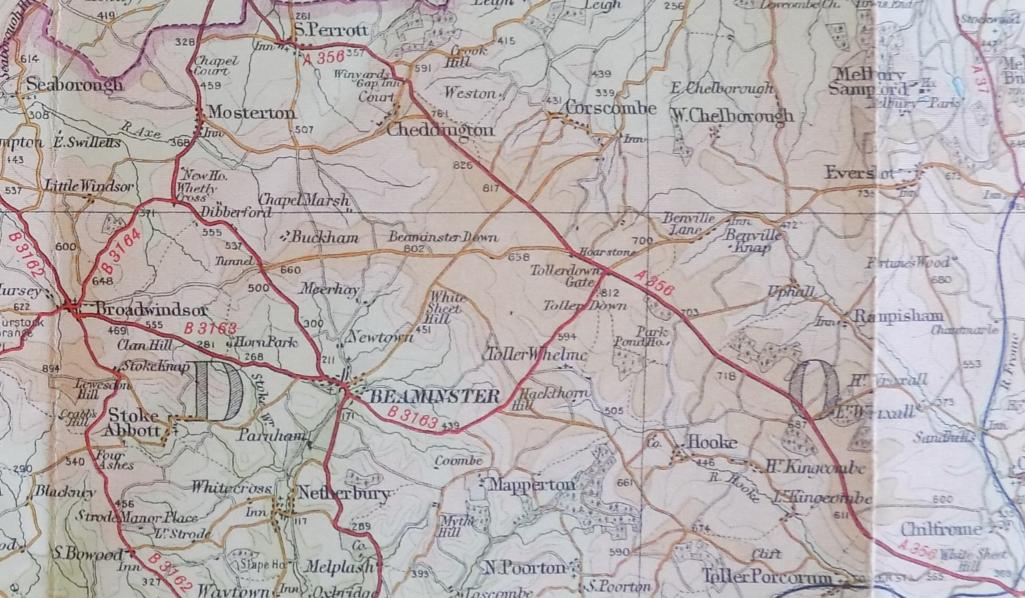




SPECIAL REVIEW OF DEFINITIVE MAP OF PUBLIC RIGHTS OF WAY

1.	Municipal Borough/Urban District/Parish of BEAMINSTER
2.	Claim for inclusion on the Revised Draft Map of Rights of Way of - (a) a new Footpath (b) a new Bridleway (c) a Byway Open to all Traffic (d) that a path shown on the present Definitive Map should be upgraded to a higher status (e) any other relevant claim, eg new evidence concerning an existing path or way (please specify below) (a) (b) (c) (d) (e)
3.	Claim originated by (MB/UD/Parish Council/Meeting/User Organisation/ Private Person, etc (please state) Lee 6 kelow
4.	Official number of path or way if already shown on Definitive Map
5.	From Map Ref. 502027
	To Map Ref. 506 017
he he po	Precis of Claim The East Fields & South Fields Inclosure ward of 1809 awarded as a hublic Carriage ld. 30' ide a highway from North End of Phoot lane to the access read angelon Farm, being part of the lublic Highway adding to the Vaillage of Hook. This is now writing County ld. The remaining section may writintes a RUPP. (at present shown as S.P. 35).

	DORSET COUNTY COUNCIL
7. COMMITTE	E'S DECISION - CLAIM UPHELD/OVERRULED for the following reasons:-
	1. Municipal Borough/Urban District/Parish of
	This should be shown as a lownry road, because of the
(a)	ongur in ite Enclosure Award. dasgroot was a (a)
(d)	(b) a new Bridleway
	(c) a Byway Open to all Traffic (d) that a path shown on the present Definitive
(1)	(d) that a path shown on the present Definitive Man should be upgraded to a higher status
	(e) any other relevant claim, eg new evidence
(e)	concerning an existing path or way
	(please specify below)
	3. Claim originated by (MB/UD/Parish Council/Meeting/User Organisation
	Date 20 TH JUNG 1973.
	Signed Hungen K. Fare.
	Chairman of the Special Review
	4. Official number distinctive way it already shown on Definitive Map
7027	5. From Map Ref. 20
	To left gam
	5. Precis of Claim The fact Friday's Charte Fields (A
	with a highway from worth land of theretiles
	taking to the raplace of House This is
	and again to the same of the s

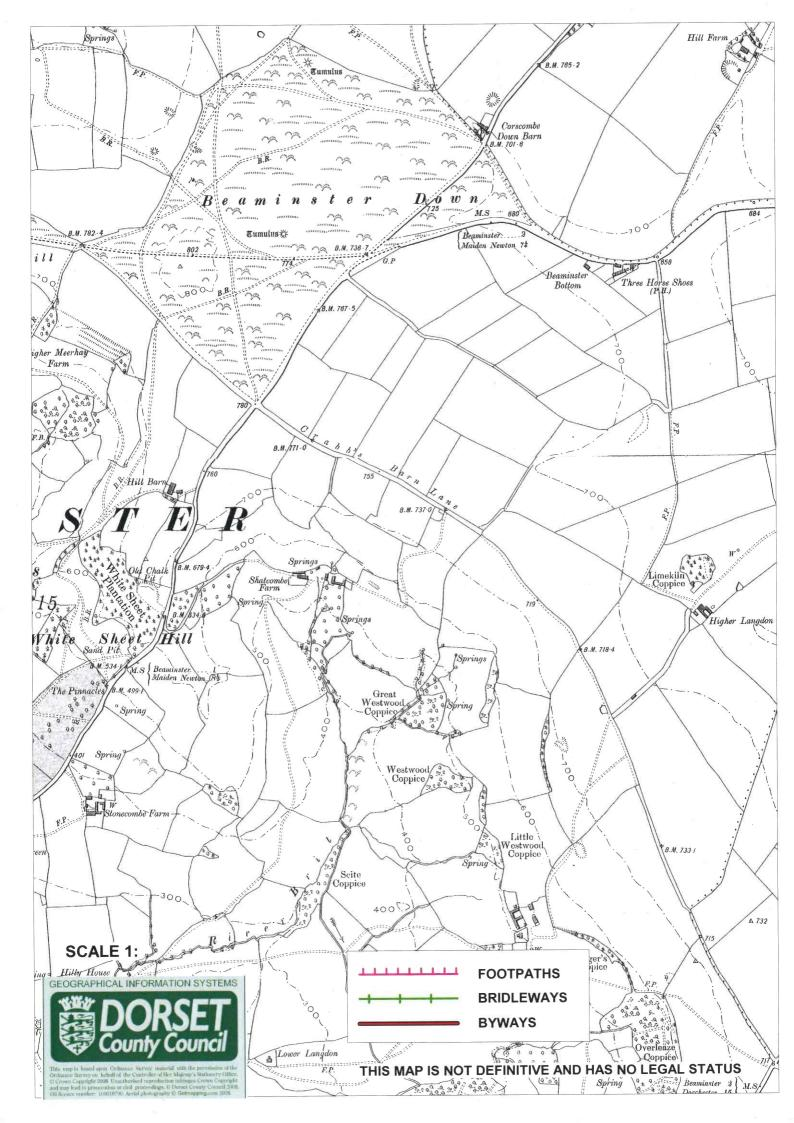


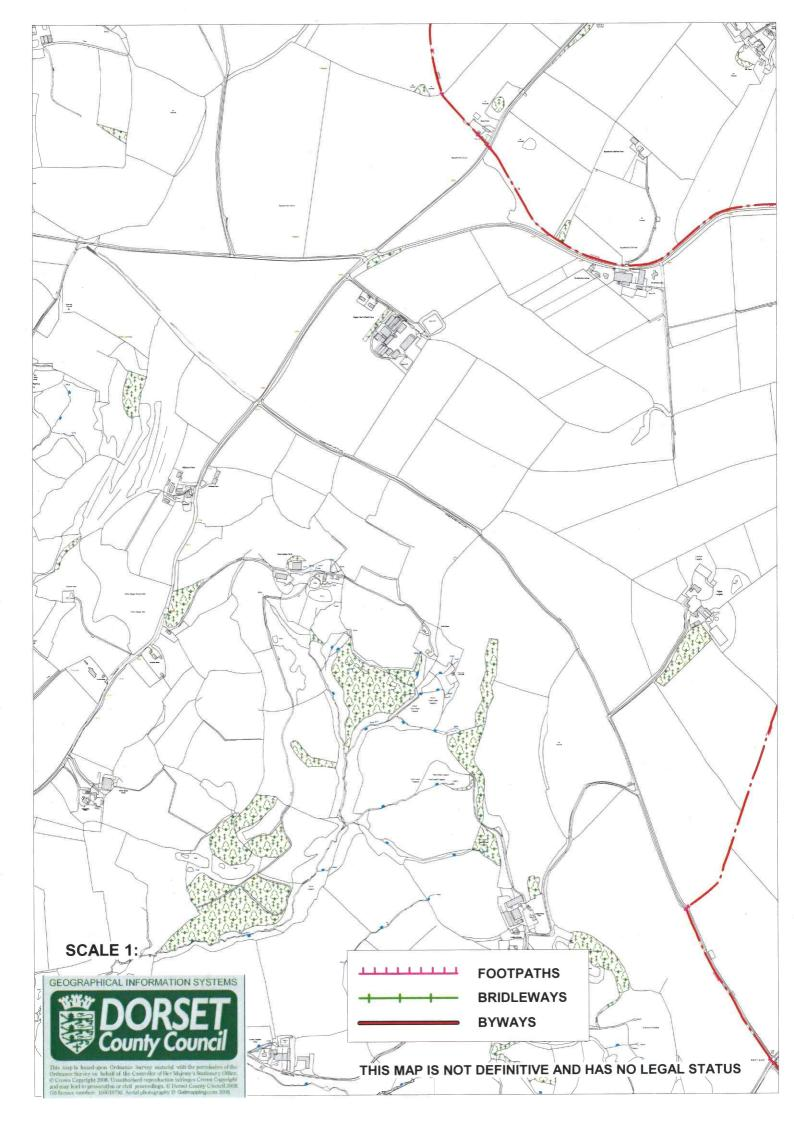
Melbins FET M Chate (Bearly Brobye) Wanter Liver Light Osnorid ... 7: Chetnole Wilhello Leigha! Wiemanh Cap LIB 1 Thathpian COMPLETE STATE Tint It spillerfords beknelle gover Town Down Correma W. Che. Stoken god 18 - P W: Chering he amplered Stoke book his Phonninge Mellany TO I TO I TO R DE LER FOR DE LERSHOT WILLIAM Hillield Grade William Vinder The State of the Their Montiell Common Tivership Batcombe . Griday Winson Grand D. R. E. Frome Chargood REAMIN STER Bettiscombe Hill posiord ampastumes Chennaite Come North Mooke Kingrouph Church Will Wrand V in Brivers und Buttes Franciste Course To Kneame Of Death ABBAS Pilsoon No Bernand Vether To Mapperton B March wood south & Color stape Last Hall & South Story Nale & 50 Watering SYDELING W. roughtweit Toller Revenue Charles Strengt & David Strengt & David Strengt & David Strengt & David Strengt & Codming & Cod 11/1/100 m Stocke Trade in Mindelar THE Skilling S Nichoky Godmen Midale storing 7 R C H hunbery Worth Witherson abridged Bake prof To Sta William tone Mushor Franche ! Linerita ain State & Ball Enterent State State Toller of Employe Fratrum Harris Ho Whitehurch languages Barran De Judine Secretary Statement Stay to Manda Winding Stay to Stay to Total Compton Conduct & Contourds TOTAL STATE OF THE

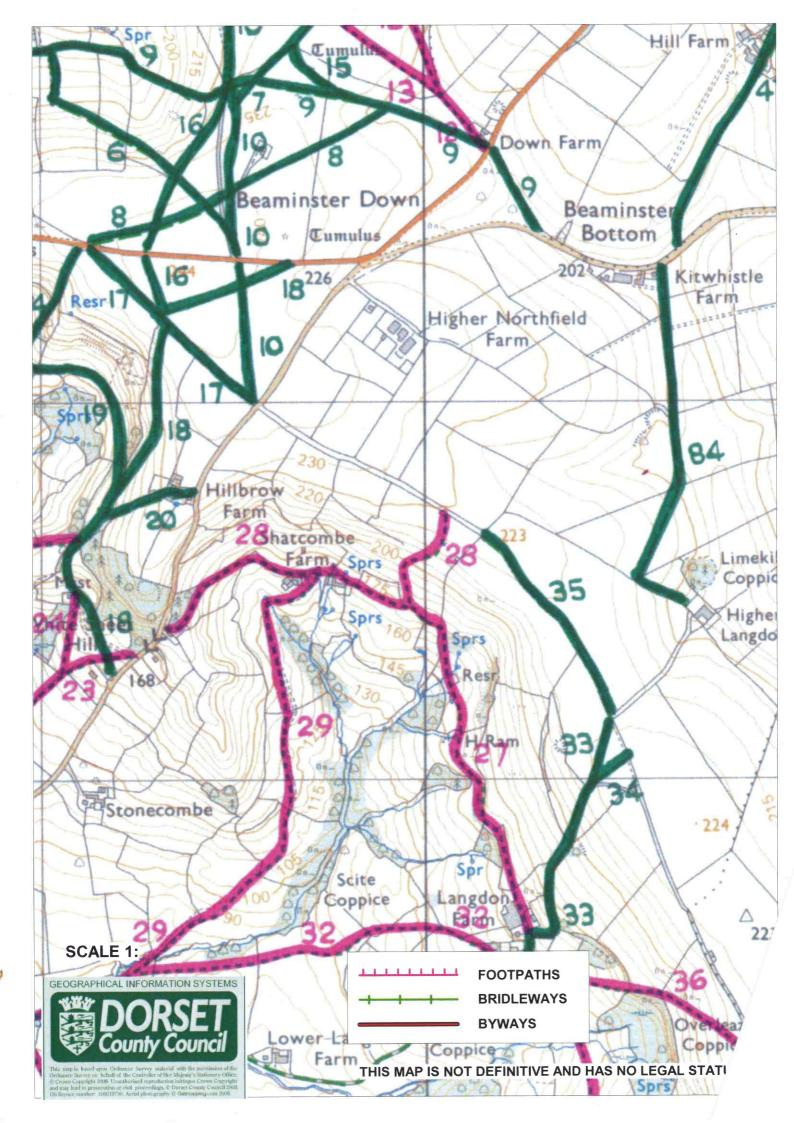
Cheddington Weston Sampford Chelborough Picket Melbury sterton+ Cheddington Corscombe etts extree Evershot 826 New Ho. hitles Wellwood Datsley Hibberford Buckham Berniteter Too Benville Pk Park Fms lnn Meerhay Shatcombe Broadwindsor han Rampisham ewtown -In 281 Horn Park Toller Wheline Stonecombe hart Hol Vraccatt BEAMINSTER Work-Hooke house Marsh Fy Wraxall bbott) ach Paraham Coorabe Kingcombe Sand Tronuli! titeenoss * Mapperton Netherbury Lingcombe? Chilfre Strotte

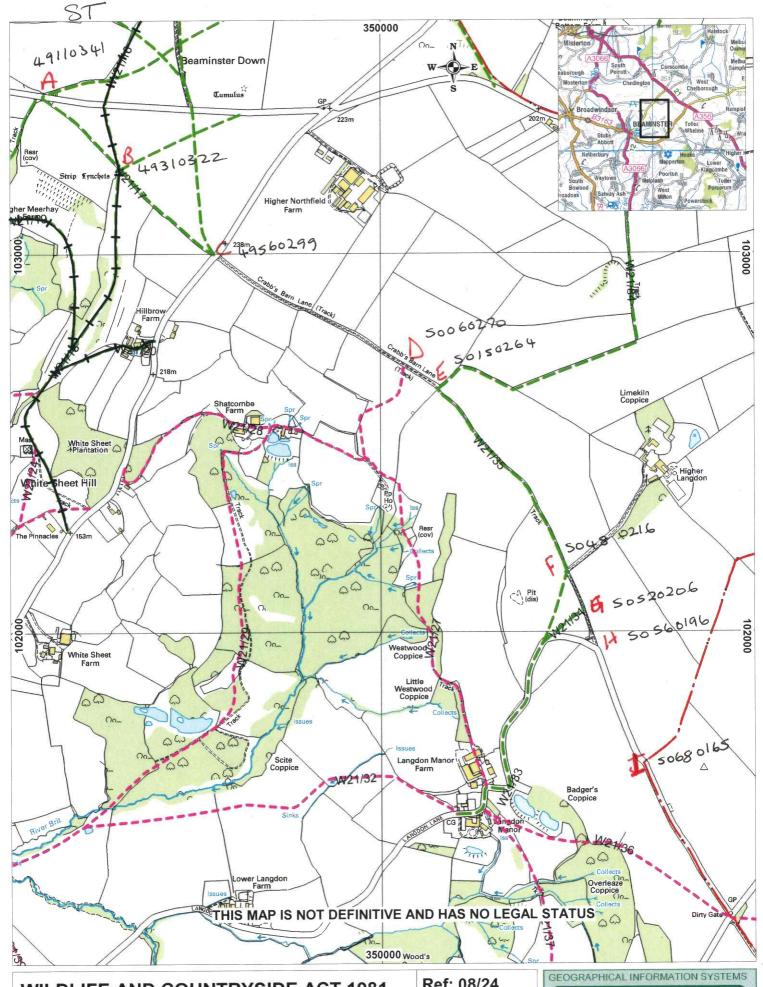


ough Lovelands Cheddington Fiostgrton Thelboro Tetherluty jon West Chelborough Corscombe 586 New Ho. dhay · Farms Dibberford 555 Benville. Buckhum Hur -Benville Kna Broadwinson Meerhay 658 Toller Uphall. Hom.P. Rampisham Newtown Toller Whelme -WallF" "Chart Brothe Beaminser High Wrate StokeAbbote 179 Marsk F." Parnham! Hooke 446 Whitecross Ne herbury Mappertun Brackney rood Bowood Furleightross R Lower Metplash -N. Poortory E South Poorton Oxbridge Waytown









WILDLIFE AND COUNTRYSIDE ACT 1981

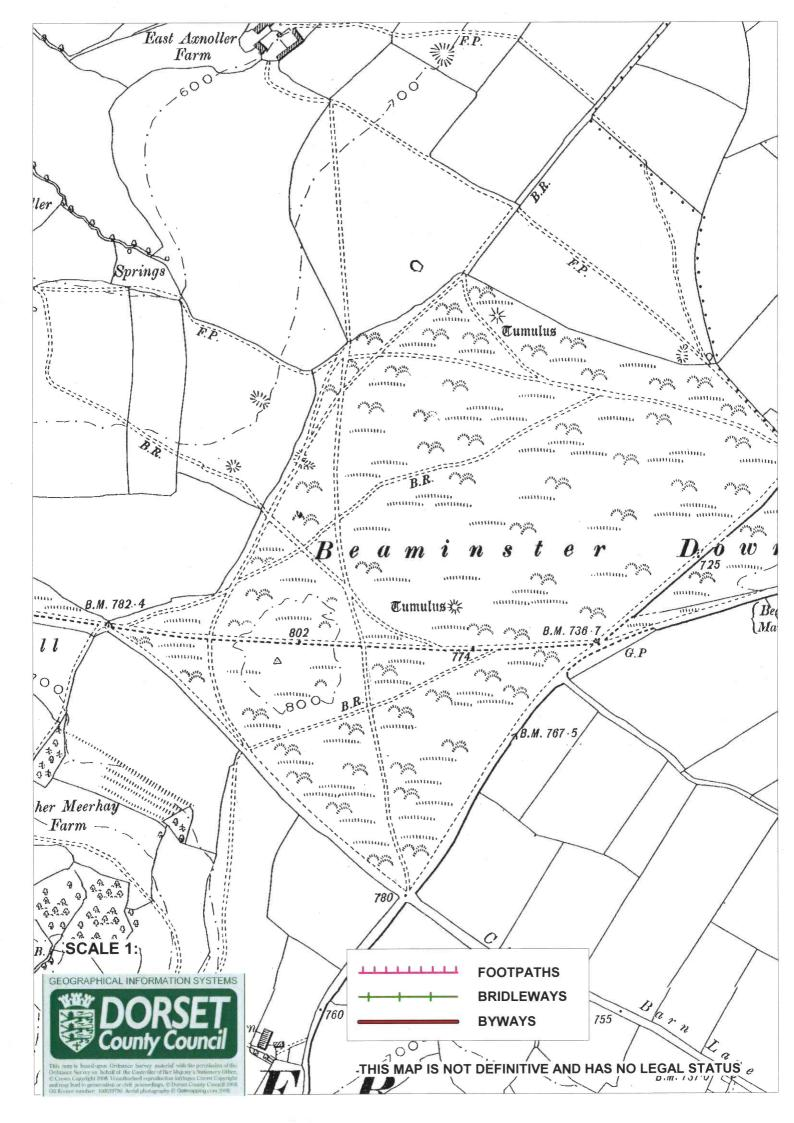
APPLICATION TO RECORD A BYWAY OPEN TO ALL TRAFFIC BRIDLEWAYS 17 AND 35 AND CRABB'S BARN LANE, **BEAMINSTER**

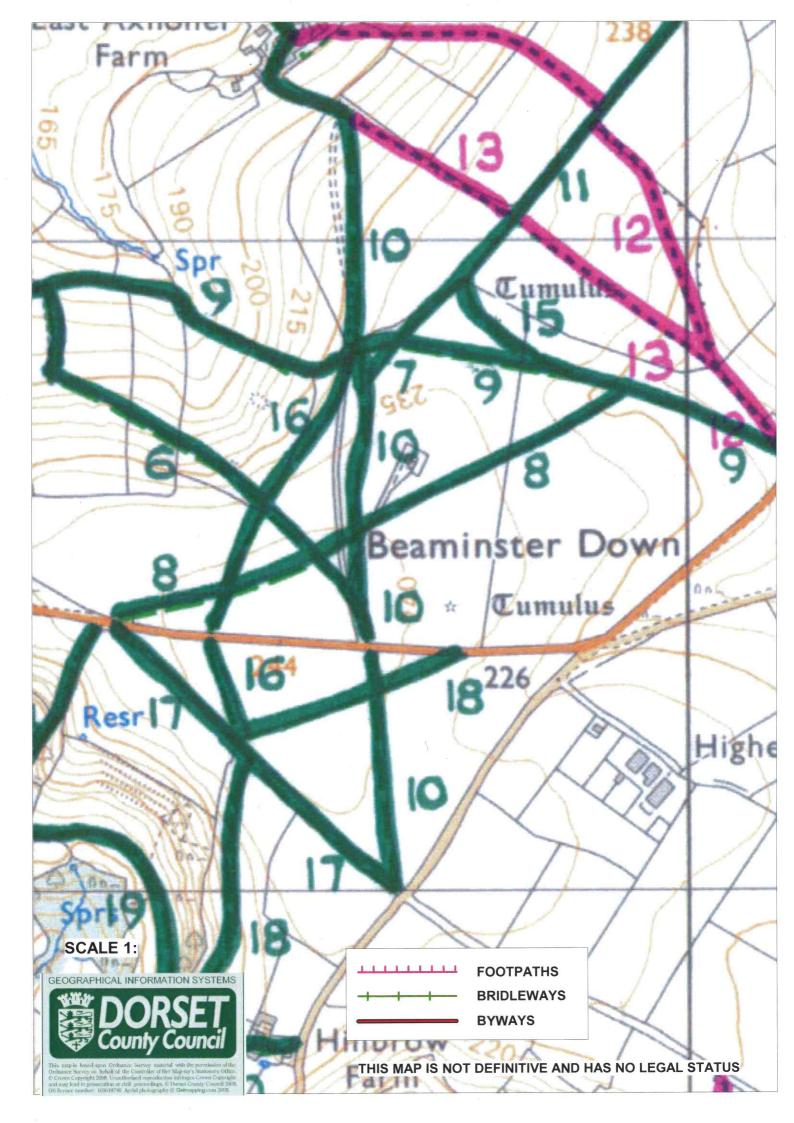
Ref: 08/24

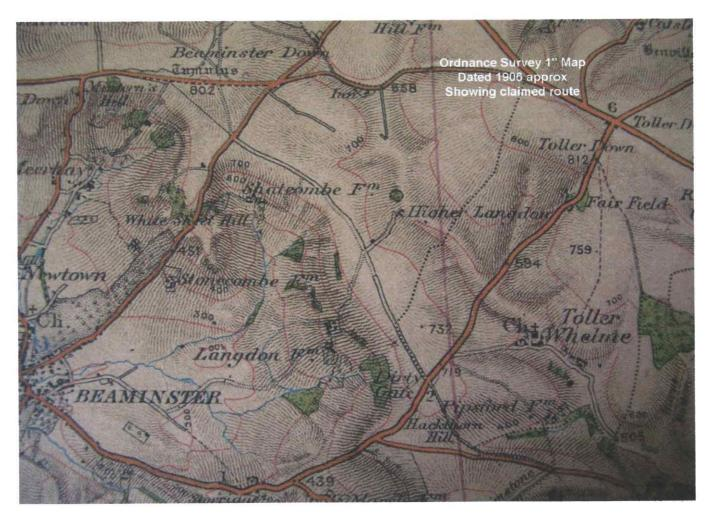
Date: 30/12/2008 Scale 1:10000 Drawn By: JLC Cent X: 350007


Cent Y: 102370



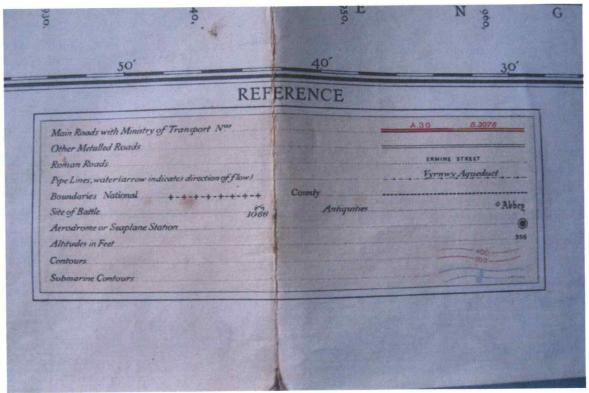


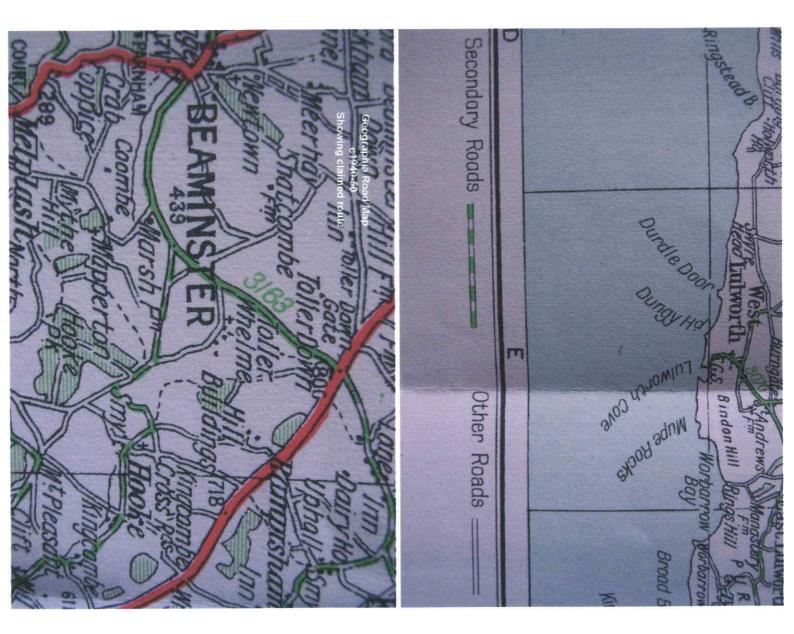









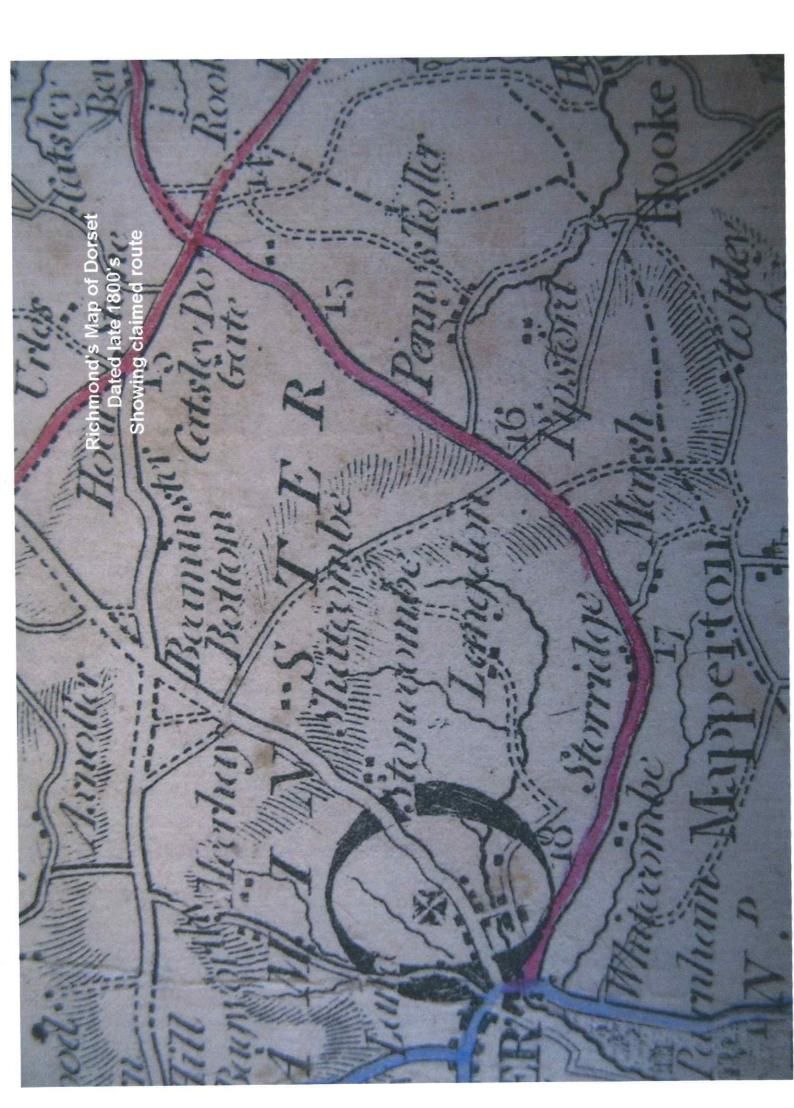














Dorset Council

Definitive Statement – working copy Beaminster Parish

Parish	Path	Status	Grid Ref	Grid Ref	Description
W21	1	FP	481016	482021	Trinity Church Lane to Meerhay
					Lane
W21	2	FP	478033	48370283	Road at Buckham Down generally
					south east to junction with Stintford
					Lane south of Ebenezer Cottage
W21	3	FP	485034	484039	Beaminster Down Road to join Path
					No 4 (Axnoller Lane)
W21	4	BR	486034	476050	Beaminster Down Road to
					Chedington parish boundary
W21	5	FP	485040	483047	Path No 4 (Axnoller Lane) to
					Chedington parish boundary
W21	6	BR	495034	485039	Path No 10 on Beaminster Down to
					join Path No 4
W21	7	FP	48720394	489045	Path No 6 generally north east for
					300 metres to gate at approx GR
					48910416 north of West Axnoller
					Farm to Chedington parish
					boundary
W21	8	BR	491034	499037	Road on Beaminster Down to join
					Path No 9
W21	9	BR	502034	490039	Road at Beaminster Bottom via
					Corscombe Down Barn to join Path
					No 6 near West Axnoller Farm
W21	10	BR	495030	492045	Road on Beaminster Down via East
					Axnoller Farm to Chedington parish
14/24	4.4	55	405027	500044	boundary
W21	11	BR	495037	500044	Path No 10 on Beaminster Down to
14/24	12	- FD	F04036	40040447	Corscombe parish boundary
W21	12	FP	501036	49840417	Corscombe Down Barn in a
					generally north westerly direction to junction with Path No 11
W21	13	FP	500038	495041	Path No 12 to join Path No 10 south
VVZI	13	[[300036	493041	of East Axnoller Farm
W21	14	BR	491034	484026	Road on Mintern's Hill to Lower
VVZI	14	DIX.	491034	404020	Meerhay
W21	15	BR	496039	498026	Path No 11 to join Path No 9
W21	16	BR	495038	493032	Junction of Path Nos 9 and 10 via
***	10		155050	75552	road on Beaminster Down to
					junction of Path Nos 17 and 18
W21	17	BR	491034	495030	Road on Mintern's Hill to road
		"	.5255.	.33330	opposite Crabb's Barn Lane
W21	18	BR	491022	496033	Road at White Sheet Hill to road on
					Beaminster Down

W21	19	BR	ST 49170271	ST 48950313	From Bridleway 18 west of Hillbrow Farm, north and generally north west to ST 49090308, east of Higher Meerhay Farm and then west north west across the field to its junction with Bridleway 14, north of Higher Meerhay Farm at ST 48950313. The width of the part of Bridleway 19 between ST 49090308 and ST 48950313 is 4 metres. Limitation: ST 48970312 Field gate to comply with British Standard BS5709:2006
W21	20	BR	494027	491026	Road near Hill Barn to join Path No
W21	21	FP	486027	491026	Path 14 at Meerhay to join Path No 18 at White Sheet Plantation
W21	22	FP	ST 486027	ST 49050228	Path 21 at Meerhay generally south south east to the north west of Northfield Farm at ST 48680250, continuing south east along the north eastern edges of three fields (via ST 48850240 and ST 48970234), to ST 49040228, then north east along a track for a distance of 3.4 metres before crossing into the next field to its junction with Footpath 24, north east of Northfield Farm. Width: Between ST 48680250 and ST 49050228 is 2 metres. Limitations: Pedestrian gates at ST 48850240, ST 49040228 and 2 at ST 48970234, Field gate at ST 49050228, all to BS5709:2018.
W21	23	FP	492023	483018	Road at Whitesheet Hill to Shortmoor
Parish	Path	Status	Grid Ref	Grid Ref	Description
W21	24	FP	490022	491024	Path No 23 northwards to join Path No 18
W21	25	FP	486016	485018	Road at Gerrards Green via Manor Park to join Path No 23
W21	26	FP	486016	487018	Junction of Path No 25 at road northwards to join Path No 23
W21	27	FP	499024	502015	Path No 28 southwards to join Path No 33 at Langdon Farm

W21	28	FP	ST 493024	ST 500027	From the road at White Sheet Hill
					generally north east to ST
					4952502580 on the driveway west
					north west of Lake House Farm,
					north to ST 4952502582, into the
					field and turn east across the field
					to the south eastern corner at ST
					49770257. Cross into the next field
					and continue south east to the field
					boundary at ST 49830253 and again
					cross into the next field and
					continue south east to its junction
					with the driveway to the farm at ST
					49860249. Continue south east
					along the driveway and turn north
					to ST 49940253 east of Lake House
					Farm, north north east on the
					eastern side of the western field
					boundary for a distance of 48
					metres to ST 49960258 and then
					north east and north to Crabb's Barn
					Lane.The width of the parts of
					Footpath 28 between ST
					4952502580 and ST 49860249 and
					between ST 49940253 and ST
					49960258 is 2 metres. Limitations:
					ST 4952502582 1.12 metre wide
					pedestrian gate, ST 49770257 Field
					gate, ST 49830253 Field gate. All to
					comply with BS 5709:2006.
W21	29	FP	ST	ST 487102	From the driveway west north west
****		• •	4952502580	01 107 102	of Lake House Farm, south to ST
			1332302300		49520257 and then south west,
					crossing the boundary into the next
					field and following the western side
					of the eastern field boundary to ST
					49490249. Turn east into the next
					field, following the eastern side of
					the western field boundary, east
					and south east to ST 49510245 and
					then east, across the field, to the
					grassed track at ST 49580244.
					Continue south and south west to
					its junction with Hollymoor
					Common Lane. The width of the
					part of Footpath 29 between ST
					4952502580 and ST 49580244 is 2
					metres. Limitations: ST 49520257
					1.24 metre wide pedestrian gate, ST
					49490249 1.37 metre wide
	1	<u>I</u>	<u>1</u>	<u>l</u>	

					pedestrian gate. All to comply with BS 5709:2006.
W21	30	FP	485015	489013	Gerrards Green to join Path No 29 at the Ford
W21	31	FP	488012	487014	Path No 29 to join Path No 30
W21	32	FP	492014	502015	Path No 29 near Hilly House to Join
14/24	22	DD	F04.04.4	505024	Path No 33 at Langdon Farm
W21	33	BR	501014	505021	East Street via Langdon Farm to Higher Langdon Lane
W21	34	BR	504019	505020	Path No 33 to Higher Langdon Lane
W21	35	BR	501026	505021	Crabb's Barn Lane to join Path No 33
W21	36	FP	502015	509012	Path No 33 at Langdon Farm to Dirty Gate
W21	37	FP	502015	504007	Path No 33 at Langdon Farm to road
					west of Hackthorn Hill
W21	38	FP	503007	492009	Road near Path No 37 to join Path No 40
W21	39	FP	491010	489013	Path No 40 to join Path No 29
W21	40	FP	496003	491010	Path No 44 West of Storridge Farm
					to join Path No 39
W21	41	FP	500002	504007	Path No 44 north eastwards to road opposite Path No 37
W21	42	FP	504008	506008	Road near Path No 41 to lane on
VV Z I	72		304000	300000	Hackthorn Hill
W21	43	FP	511007	511008	Lane on Hackthorn Hill to join Path
					No 34, Corscombe
Parish	Path	Status	Grid Ref	Grid Ref	Description
W21	44	FP	492003	501998	Path No 48 to road at Mapperton
W21	45	FP	504999	501000	Road at Mapperton north
					westwards to join Path No 44
W21	48	FP	488006	498996	Road north of Whitcombe Farm via
					Coombe to road at Mapperton
W21	49	FP	495999	494000	Path No 48 at Coombe north
14/24		-	40.4000	402006	westwards to re-join Path No 48
W21	50	BR	494998	493996	Path No 48 at Coombe southwards to join Path No 52
W21	51	FP	490998	491004	Path No 52 at Coombe Down Barn
					to join Path No 48
W21	52	BR	497995	479007	Road north of Mapperton Farm to Bridport Road at Furze Lane
W21	53	BR	47850030	484002	A3066 south south west for 90
4 4 Z T) I	+,030030	707002	metres, following the field headland
1					to approx GR 47830021, then east
					south east for 255 metres, still

W21	55	BR	492996	487995	following the field headland to approx GR 48080015 at a width of 3 metres, then continuing in a generally north easterly direction to join Path No 52 Path No 52 near Coombe Down Barn to Netherbury parish boundary
W21	56	BR	471012	47830030	Stoke Abbott Road in a generally south easterly direction to junction with Paths Nos 58 and 59 at approx GR 47490059, generally east for 95 metres to new bridge over the River Brit at approx GR 47590059, then south south east for 140 metres to approx GR 47660047 then east south east for 375 metres, following the field headland to approx GR 47860042, then generally south south west for 120 metres to join the road A3066 with a width of 3 metres
W21	57	FP	ST 48010098	ST 479011	From its junction with Bridport Road (A3066), north west and north along a tarmac surfaced path (known as Hams), walled on both sides, passing to the east of 6 Southgate to ST 48000100 and continuing generally north to Beaminster. The width varies: 1.5 metres at ST 48010098, between 1.45 metres and 1.6 metres between ST 48010098 and ST 48000100, 1.5 metres at ST 48000100.
W21	58	FP	ST 47970094	ST 475006	From its junction with Bridport Road (A3066), north east of the property South Lodge, west north west along a gravel surfaced path, passing to the north of South Lodge to ST 47960094 and continuing west north west to ST 47940095. Then generally west south west along a stone/earth surfaced path, passing along the south side of the river to ST 47900094 and continuing north west across the river to ST 47900095. Continuing generally south west to join Path No 56. The width varies: 7 metres at ST 47970094, 3.95 metres at ST 47960094 and narrowing to 1.5 metres at ST 47940095 and 1.2

					metres between ST 47900094 and ST 47900095. Limitation: Pedestrian gate at ST 47900095.
W21	59	BR	479010	475006	End of road near the old Gas Works to join Path No 56
W21	60	BR	474004	471999	Path No 56 near Parnham to Netherbury parish boundary
W21	61	FP	473001	469000	Path No 60 south westwards to Netherbury parish boundary
W21	62	FP	471009	471999	Junction of Path Nos 56 and 63 southwards to Netherbury parish boundary
W21	63	BR	468009	471009	Stoke Abbott Road south south east to ST 4689200773 then in a southerly direction along the access track to Knowle Farm for 54 metres to ST 4689400718, then continuing in an easterly direction along the farm track for 12 metres to ST 4690600718, then continuing in an easterly direction for 24 metres to ST 4693000720, then continuing in an easterly direction along the farm track for 52 metres to ST 4698200724. The path continues east and north north east to join Bridleway 56. Width: Between ST 4689200773 and ST 4698200724 - 4 metres.
W21	64	FP	472010	477008	Path No 56 to join Path No 59
W21	65	FP	468010	467012	Stoke Abbott Road northwards to join Path No 66
W21	66	FP	472014	466012	Half Acre Lane via Barrow Field farm to Stoke Abbott parish boundary
W21	67	FP	47310142	47510137	From junction with Stoke Road east south easterly to junction with Shorts Lane and Path No 68 Beaminster
W21	68	BR	477013	475014	Shorts Lane to Clay Lane
Parish	Path	Status	Grid Ref	Grid Ref	Description

W21	69	FP	ST 47650161	481016	From Tunnel Road running
WZI	69	FP	31 4/050101	481016	_
					southwards for 15 metres, then
					generally eastwards along an estate
					footway for 87 metres to ST
					47730163, then north east and
					across to the other side of the road
					(Windy Ridge) at ST 47750164, then
					running southwards along the
					estate footway for 25 metres, then
					east north eastwards to its junction with Footpath 70 at ST 47820165,
					generally south east along a crushed
					stone and grass surfaced path,
					towards woodland at ST 47900162
					and then generally east to Fleet
					Street. Width: Between ST
					47650161 and ST 47820165 - 6 feet
					(1.8 metres), between ST 47820165 and ST 47920162 - 2 metres.
W21	70	FP	ST 47820165	ST 47760179	From its junction with Footpath 69,
					north north west to ST 47800169,
					continuing inside the western
					boundary of the playing field of the
					Beaminster Technology College to
					ST 47790176 at the north eastern
					corner of No. 38 Windy Ridge, west
					along a double fenced, surfaced
					path to ST 47750176 and then north
					along the eastern footway of
					Monmouth Gardens to a point
					fronting No. 19, Monmouth
					Gardens. Widths: ST 47820165 to
					ST 47800169 - 6 feet (1.8 metres),
					ST 47790176 to ST 47750176 - 2
					metres, ST 47750176 to ST
					47760179 - 1.8 metres.
W21	71	FP	468016	470018	Broadwindsor Road to Cockroad
VVZI	/ 1	1 F	400010	4/0010	Lane
W21	72	FP	470015	468018	Broadwindsor Road east of Barrow
					Field to join Path No 71
W21	73	BR	471015	468022	Broadwindsor Road northwards to
					Join Path No 77
W21	74	BR	479020	475020	(Crooked Lane) From its junction
					with Chantry Lane, Newtown along
					Crooked Lane to a point 105 metres
					west south west of its junction with
					Chantry Lane, Newtown at ST
					47870205, continuing along a
					gravel/grass track, fenced on both
					sides, west south west for a distance
					of 68 metres to ST 47800203 and
L	<u> </u>	ı			5. 55 metres to 51 47 600205 and

W21 W21 W21	75 76 77	FP FP BR	477021 478025 473023	478023 473025 465024	then north north west for a distance of 35 metres to rejoin the route of Crooked Lane at ST 47790206. Continue north and west south west along Crooked Lane to its junction with Tunnel Road. The width of the part of the Bridleway from ST 47870205 to ST 47790206 is 5 metres. Path No 74 to Chantry Farm Lane Chantry Farm to Tunnel Road Tunnel Road to Broadwindsor parish boundary at Clay Coppice Beaminster Down road via
					Hewstock to Broadwindsor parish boundary at Horn Park
W21	79	FP	478026	479033	Chantry Farm to Beaminster Down Road at Buckham Down
W21	80	BR	478026	474048	Chantry Farm via Buckham Down to
					South Perrott parish boundary
Parish W21	Path 81	Status FP	Grid Ref ST 469032	Grid Ref ST 476039	Description Road near Tunnel, generally north
					north east to ST 47020351, then east, from the driveway to South Buckham Farm into a field, then north, crossing the field boundary at ST 47040351, and north east across the field to the next field boundary at ST 47160358. Continue north north east along a grass surfaced strip of land to ST 47 190364, then north north east, passing to the east of South Buckham Farm Cottage and South Buckham Farmhouse, along the south eastern side of the north western field edge to ST 47270385. Turn north east, passing to the south east of North Buckham Farmhouse to the field boundary at ST 47310389 and continue north north west to the east of North Buckham Farmhouse at ST 47310390 then generally east to its junction with Footpath 80. Width: Between ST 47020351 and ST 47310390 is 2 metres. Limitations: Field gates at ST 47020351, ST 47310389, ST 47190364 and ST 47160358 to BS5709:2006.
W21	82	BR	477047	467046	Path No 4 Axnoller Farm to Broadwindsor parish boundary

W21	83	BR	471012	466016	Stoke Abbott Road via Barrow Field Farm to Broadwindsor parish boundary
W21	84	BR	506033	50150264	Road at Beaminster Bottom south the westwards to join Path No 35
W21	86	FP	472010	477008	Path No 56 via Edmund Coombe Coppice to join Path No 59
W21	87	FP	485014	484013	Gerrards Green south westwards to River Brit, Woodswater Lane
W21	88	FP	470013	471014	Higher Barrowfield Farm north then east to join Path No 66
W21	89	BY	48350243	48430261	From county road in a north easterly direction along Meerhay Lane for a distance of approx 200 metres to its junction with Black Lane and Path No 14
W21	90	FP	49370433	49860419	Path No 10 at East Axnoller Farm east north east for approx 115 metres to approx GR 49460439, then east south east for approx 125 metres to approx GR 49570432 continuing easterly then south easterly to junction with Path No 11
W21	91	FP	47130147	47280141	From western end of Half Acre Lane generally eastwards to junction with Stoke Road
W21	93	FP	48390285	48490265	From junction with Stintford Lane opposite Ebenezer Cottage generally south easterly to junction with Path No 14, Beaminster at Meerhay Manor
W21	94	FP	ST 47750179	ST 47710183	From the western footway of Monmouth Gardens adjoining the northern boundary of No. 18 Monmouth Gardens, north along the footway to ST 47740183 and then turn west along the footway fronting No. 14, Monmouth Gardens. Width: ST 47750179 – ST 47740183 – ST 47710183 1.8 metres.
W21	95	FP	ST 47710183	ST 4763101886	From its junction with Monmouth Gardens adjacent the south western boundary of No.1 Monmouth Gardens, west north west across an access drive and a field for a distance of 97 metres to its junction with Tunnel Road A3066. Width: 2 metres. Limitations: Kissing gates at ST 47710183 and ST 4763101886 to BS5709:2006